ATTACHMENT TO AGENDA ITEM

Ordinary Meeting

16 August 2016

Agenda Item 8.1	Investigation Area 1 - Goulburn Valley Harness and Greyhound Racing Precinct Feasibility Study and Masterplan			
Attachment 1	Goulburn Valley Equine and Greyhound Precinct - Feasibility Study and Masterplan494			
Attachment 2	Submission Recorder - consultation in July 2015 589			
Attachment 3	Submission from the APA Group 591			
Attachment 4	Goulburn Valley Harness and Greyhound Racing Precinct Masterplan - Acoustic Assessment - May 2016. 598			
Attachment 5	Investigation Area 1 - Model of Flood Behaviour Report 619			
Attachment 6	Goulburn Valley Equine and Greyhound Racing Precinct Feasibility Study and Masterplan - Final Report July 2016			



GOULBURN VALLEY HARNESS & GREYHOUND RACING PRECINCT FEASIBILITY STUDY & MASTERPLAN DRAFT REPORT | CITY OF GREATER SHEPPARTON | MAY 2015

URBAN ENTERPRIS

389 ST. GEORGES RD, FITZROY NORTH 3068, VIC PH (03) 9482 3888 I www.urbanenterprise.com.a





Authors

Mike Ruzzene Kurt Ainseer

Copyright, Urban Enterprise Pty Ltd, August 2008.

This work is copyright. Apart from any use as permitted under Copyright Act 1963, no part may be reproduced without written permission of Urban Enterprise Pty Ltd.

Document Information

Filename Draft Report - GV Harness and Equine Precinct Masterplan.docx

Last Saved 25 May 2015 2:54 PM Last Printed 3 June 2015 4:20 PM

File Size 15,012 kb

Disclaimer

Neither Urban Enterprise Pty. Ltd. nor any member or employee of Urban Enterprise Pty. Ltd. takes responsibility in any way whatsoever to any person or organisation (other than that for which this report has been prepared) in respect of the information set out in this report, including any errors or omissions therein. In the course of our preparation of this report, projections have been prepared on the basis of assumptions and methodology which have been described in the report. It is possible that some of the assumptions underlying the projections may change. Nevertheless, the professional judgement of the members and employees of Urban Enterprise Pty. Ltd. have been applied in making these assumptions, such that they constitute an understandable basis for estimates and projections. Beyond this, to the extent that the assumptions do not materialise, the estimates and projections of schievable results may vary.

CONTENTS

GI	OSSARY	4	3. PROFILE OF THE HARNESS AND GREYHOUND SECTOR	21
ΕX	ECUTIVE SUMMARY	5	3.1. INTRODUCTION	2
	BACKGROUND	5	3.2. VICTORIAN GREYHOUND RACING INDUSTRY	2
	VISION	5	3.3. VICTORIAN HARNESS RACING INDUSTRY	3
	STRATEGIC CONTEXT	5	4. EXISTING CONDITIONS: CLUB FACILITIES AND OPERATION	5 3
	OVERVIEW OF THE HARNESS AND GREYHOUND SECTORS	6	4.1. INTRODUCTION	3
	GOULBURN VALLEY HARNESS AND GREYHOUND RACING CLUBS		4.2. SHEPPARTON GREYHOUND RACING CLUB	3
	FACILITIES AND OPERATIONS	6	4.3. SHEPPARTON HARNESS RACING CLUB	3
	BUSINESS GROWTH OPPORTUNITIES FOR THE CLUBS	7	4.4. SHEPPARTON PONY CLUB	3
	PHYSICAL ISSUES AND OPPORTUNITIES	7	4.5. SHARED FACILITIES	3
	CONSULTATION	8	4.6. PROPERTY OWNERSHIP	3
	FUTURE LAND USE ASSESSMENT AND RECOMMENDATIONS	8	5. HARNESS AND GREYHOUND PRECINCT BUSINESS GROWTH	
	RECOMMENDED MASTERPLAN	9	OPPORTUNITIES	3 :
	ECONOMIC IMPACT OF THE MASTERPLAN	9	5.1. INTRODUCTION	3
١.	INTRODUCTION	10	5.2. POPULATION	3
	1.1. PROJECT OVERVIEW	1.0	5.3. VISITATION TO GREATER SHEPPARTON	4
	1.2. PROJECT OBJECTIVES	10	5.4. VISITATION TO PRECINCT	4
	1.3. METHODOLOGY	11	5.5. OPPORTUNITIES TO INCREASE VISITATION TO THE PRECINC	F 4
	1.4. KEY STAKEHOLDERS	12	6. CASE STUDIES	4
	1.5. SITE DETAILS	13	6.1. INTRODUCTION	4
PΑ	RT A: BACKGROUND INFORMATION	15	6.2. HARNESS, THOROUGHBRED AND GREYHOUND PRECINCTS	4
2.	STRATEGIC CONTEXT	16	6.3. RURAL RESIDENTIAL/LIFESTYLE FARMS	4
	2.1. INTRODUCTION	16	PART B: ISSUES & OPPORTUNITIES	5
	2.2. PLANNING POLICY	17	7. PHYSICAL ISSUES AND OPPORTUNITIES	5
	2.3. LITERATURE REVIEW	22	7.2. INVESTIGATION AREA	5





7.3. GREYHOUND AND EQUINE PRECINCT FACILITIES	53	FIGURE 12 INVESTIGATION AREA OPPORTUNITIES MAPPING	56
8. FUTURE LAND USE ASSESSMENT AND RECOMMENDATIONS	5.8	FIGURE 14 INVESTIGATION AREA PHYSICAL OPPORTUNITIES	56
8.1. INTRODUCTION	5.8	FIGURE 13 SHEPPARTON GREYHOUND AND HARNESS PRECINCT IS:	SUES
		AND OPPORTUNITIES	5.7
8.2. RESIDENTIAL LAND	59	FIGURE 15 GREYHOUND AND HARNESS PRECINCT EXISTING COND	ITIONS
8.3. RECREATIONAL EQUINE GROUPS	61		5.7
8.4. COMMERCIAL AND TOURISM USES	62	FIGURE 16 SERVICE STATIONS: GREATER SHEPPARTON	63
8.5. SUMMARY OF LAND USES	67	FIGURE 17 EQUINE AND GREYHOUND RELATED INDUSTRIES: GREAT SHEPPARTON	TER 65
9. MASTERPLAN	68	FIGURE 18 RESIDENTIAL DEVELOPMENT IN KIALLA	66
9.1. OVERVIEW	68		69
10. ECONOMIC IMPACT	71	FIGURE 19 MAP OF CARAVAN PARKS NEAR SHEPPARTON	79
10.1. INTRODUCTION	71		
10.2. CONSTRUCTION PHASE IMPACTS	72	TABLES	
10.3. OPERATIONAL PHASE IMPACTS	75	TABLE 1 SUMMARY OF PERMIT REQUIREMENTS FOR PLANNING ZOI	
APPENDICES	76	TABLE 2 SUMMARY OF PERMIT REQUIREMENTS FOR PLANNING OVE	
AFFENDICES	70	TABLE A VEN INDUSTRY STATISTICS. CREWIOUND BACKER WISTON	21
		TABLE 3 KEY INDUSTRY STATISTICS - GREYHOUND RACING VICTO	28 28
FIGURES			
FIGURES		ZO13	
FIGURE 1 METHODOLOGY APPROACH	11	TABLE 4 KEY INDUSTRY STATISTICS - 2013	3 1
FIGURE 1 METHODOLOGY APPROACH FIGURE 2 INVESTIGATION AREA AND LAND ALLOTMENTS	14	TABLE 4 KEY INDUSTRY STATISTICS - 2013 TABLE 5 PROJECTED POPULATION - GREATER SHEPPARTON	3 1 3 9
FIGURE 1 METHODOLOGY APPROACH FIGURE 2 INVESTIGATION AREA AND LAND ALLOTMENTS FIGURE 3 PLANNING ZONES - INVESTIGATION AREA	14	TABLE 4 KEY INDUSTRY STATISTICS - 2013 TABLE 5 PROJECTED POPULATION - GREATER SHEPPARTON TABLE 6 VISITATION TO GREATER SHEPPARTON 2013	31 39 40
FIGURE 1 METHODOLOGY APPROACH FIGURE 2 INVESTIGATION AREA AND LAND ALLOTMENTS FIGURE 3 PLANNING ZONES - INVESTIGATION AREA FIGURE 4 PLANNING OVERLAYS INVESTIGATION AREA	14 17 20	TABLE 4 KEY INDUSTRY STATISTICS - 2013 TABLE 5 PROJECTED POPULATION - GREATER SHEPPARTON TABLE 6 VISITATION TO GREATER SHEPPARTON 2013 TABLE 7 REASON FOR VISIT-OVERNIGHT VISITORS	31 39 40 40
FIGURE 1 METHODOLOGY APPROACH FIGURE 2 INVESTIGATION AREA AND LAND ALLOTMENTS FIGURE 3 PLANNING ZONES - INVESTIGATION AREA FIGURE 4 PLANNING OVERLAYS INVESTIGATION AREA FIGURE 5 EXISTING GREYHOUND RACING CLUBS - VIC	14 17 20 27	TABLE 4 KEY INDUSTRY STATISTICS - 2013 TABLE 5 PROJECTED POPULATION - GREATER SHEPPARTON TABLE 6 VISITATION TO GREATER SHEPPARTON 2013 TABLE 7 REASON FOR VISIT-OVERNIGHT VISITORS TABLE 8 VISITATION ESTIMATES	31 39 40 40
FIGURE 1 METHODOLOGY APPROACH FIGURE 2 INVESTIGATION AREA AND LAND ALLOTMENTS FIGURE 3 PLANNING ZONES - INVESTIGATION AREA FIGURE 4 PLANNING OVERLAYS INVESTIGATION AREA FIGURE 5 EXISTING GREYHOUND RACING CLUBS - VIC FIGURE 6 TRENDS IN INDUSTRY REVENUE/INCOME (GRV)	14 17 20 27 28	TABLE 4 KEY INDUSTRY STATISTICS - 2013 TABLE 5 PROJECTED POPULATION - GREATER SHEPPARTON TABLE 6 VISITATION TO GREATER SHEPPARTON 2013 TABLE 7 REASON FOR VISIT-OVERNIGHT VISITORS TABLE 8 VISITATION ESTIMATES TABLE 9 RACES/EVENTS AND NUMBER OF VISITORS	31 39 40 40 41 43
FIGURE 1 METHODOLOGY APPROACH FIGURE 2 INVESTIGATION AREA AND LAND ALLOTMENTS FIGURE 3 PLANNING ZONES - INVESTIGATION AREA FIGURE 4 PLANNING OVERLAYS INVESTIGATION AREA FIGURE 5 EXISTING GREYHOUND RACING CLUBS - VIC FIGURE 6 TRENDS IN INDUSTRY REVENUE/INCOME (GRV) FIGURE 7 EXISTING HARNESS RACING CLUBS	14 17 20 27 28 30	TABLE 4 KEY INDUSTRY STATISTICS - 2013 TABLE 5 PROJECTED POPULATION - GREATER SHEPPARTON TABLE 6 VISITATION TO GREATER SHEPPARTON 2013 TABLE 7 REASON FOR VISIT-OVERNIGHT VISITORS TABLE 8 VISITATION ESTIMATES TABLE 9 RACES/EVENTS AND NUMBER OF VISITORS TABLE 10 NUMBER OF VISITORS TO PRECINCT	31 39 40 40 41 43
FIGURE 1 METHODOLOGY APPROACH FIGURE 2 INVESTIGATION AREA AND LAND ALLOTMENTS FIGURE 3 PLANNING ZONES - INVESTIGATION AREA FIGURE 4 PLANNING OVERLAYS INVESTIGATION AREA FIGURE 5 EXISTING GREYHOUND RACING CLUBS - VIC FIGURE 6 TRENDS IN INDUSTRY REVENUE/INCOME (GRV)	14 17 20 27 28 30 31	TABLE 4 KEY INDUSTRY STATISTICS - 2013 TABLE 5 PROJECTED POPULATION - GREATER SHEPPARTON TABLE 6 VISITATION TO GREATER SHEPPARTON 2013 TABLE 7 REASON FOR VISIT-OVERNIGHT VISITORS TABLE 8 VISITATION ESTIMATES TABLE 9 RACES/EVENTS AND NUMBER OF VISITORS TABLE 10 NUMBER OF VISITORS TO PRECINCT TABLE 11 MATRIX OF RURAL RESIDENTIAL/EQUINE LIFESTYLE FAR	31 39 40 40 41 43 43
FIGURE 1 METHODOLOGY APPROACH FIGURE 2 INVESTIGATION AREA AND LAND ALLOTMENTS FIGURE 3 PLANNING ZONES - INVESTIGATION AREA FIGURE 4 PLANNING OVERLAYS INVESTIGATION AREA FIGURE 5 EXISTING GREYHOUND RACING CLUBS - VIC FIGURE 6 TRENDS IN INDUSTRY REVENUE/INCOME (GRV) FIGURE 7 EXISTING HARNESS RACING CLUBS FIGURE 8 TRENDS IN KEY STATISTICS (HRV)	14 17 20 27 28 30 31	TABLE 4 KEY INDUSTRY STATISTICS - 2013 TABLE 5 PROJECTED POPULATION - GREATER SHEPPARTON TABLE 6 VISITATION TO GREATER SHEPPARTON 2013 TABLE 7 REASON FOR VISIT-OVERNIGHT VISITORS TABLE 8 VISITATION ESTIMATES TABLE 9 RACES/EVENTS AND NUMBER OF VISITORS TABLE 10 NUMBER OF VISITORS TO PRECINCT TABLE 11 MATRIX OF RURAL RESIDENTIAL/EQUINE LIFESTYLE FAR CASE STUDIES	31 39 40 40 41 43 43
FIGURE 1 METHODOLOGY APPROACH FIGURE 2 INVESTIGATION AREA AND LAND ALLOTMENTS FIGURE 3 PLANNING ZONES - INVESTIGATION AREA FIGURE 4 PLANNING OVERLAYS INVESTIGATION AREA FIGURE 5 EXISTING GREYHOUND RACING CLUBS - VIC FIGURE 6 TRENDS IN INDUSTRY REVENUE/INCOME (GRV) FIGURE 7 EXISTING HARNESS RACING CLUBS FIGURE 8 TRENDS IN KEY STATISTICS (HRV) FIGURE 9 SHEPPARTON HARNESS AND GREYHOUND PRECINCT EXISTI	14 17 20 27 28 30 31 34	TABLE 4 KEY INDUSTRY STATISTICS - 2013 TABLE 5 PROJECTED POPULATION - GREATER SHEPPARTON TABLE 6 VISITATION TO GREATER SHEPPARTON 2013 TABLE 7 REASON FOR VISIT-OVERNIGHT VISITORS TABLE 8 VISITATION ESTIMATES TABLE 9 RACES/EVENTS AND NUMBER OF VISITORS TABLE 10 NUMBER OF VISITORS TO PRECINCT TABLE 11 MATRIX OF RURAL RESIDENTIAL/EQUINE LIFESTYLE FAR CASE STUDIES TABLE 12 PROJECTED POPULATION - GREATER SHEPPARTON	31 39 40 40 41 43 43 43
FIGURE 1 METHODOLOGY APPROACH FIGURE 2 INVESTIGATION AREA AND LAND ALLOTMENTS FIGURE 3 PLANNING ZONES - INVESTIGATION AREA FIGURE 4 PLANNING OVERLAYS INVESTIGATION AREA FIGURE 5 EXISTING GREYHOUND RACING CLUBS - VIC FIGURE 6 TRENDS IN INDUSTRY REVENUE/INCOME (GRV) FIGURE 7 EXISTING HARNESS RACING CLUBS FIGURE 8 TRENDS IN KEY STATISTICS (HRV) FIGURE 9 SHEPPARTON HARNESS AND GREYHOUND PRECINCT EXISTIC CONDITIONS	14 17 20 27 28 30 31 34 NG	TABLE 4 KEY INDUSTRY STATISTICS - 2013 TABLE 5 PROJECTED POPULATION - GREATER SHEPPARTON TABLE 6 VISITATION TO GREATER SHEPPARTON 2013 TABLE 7 REASON FOR VISIT-OVERNIGHT VISITORS TABLE 8 VISITATION ESTIMATES TABLE 9 RACES/EVENTS AND NUMBER OF VISITORS TABLE 10 NUMBER OF VISITORS TO PRECINCT TABLE 11 MATRIX OF RURAL RESIDENTIAL/EQUINE LIFESTYLE FAR CASE STUDIES TABLE 12 PROJECTED POPULATION - GREATER SHEPPARTON TABLE 13 PROJECTED DWELLINGS GREATER SHEPPARTON	31 39 40 40 41 43 43 43 M
FIGURE 1 METHODOLOGY APPROACH FIGURE 2 INVESTIGATION AREA AND LAND ALLOTMENTS FIGURE 3 PLANNING ZONES - INVESTIGATION AREA FIGURE 4 PLANNING OVERLAYS INVESTIGATION AREA FIGURE 5 EXISTING GREYHOUND RACING CLUBS - VIC FIGURE 6 TRENDS IN INDUSTRY REVENUE/INCOME (GRV) FIGURE 7 EXISTING HARNESS RACING CLUBS FIGURE 8 TRENDS IN KEY STATISTICS (HRV) FIGURE 9 SHEPPARTON HARNESS AND GREYHOUND PRECINCT EXISTIC CONDITIONS • PROPERTY OWNERSHIP - LAND PARCELS	14 17 20 27 28 30 31 34 NG 34 38	TABLE 4 KEY INDUSTRY STATISTICS - 2013 TABLE 5 PROJECTED POPULATION - GREATER SHEPPARTON TABLE 6 VISITATION TO GREATER SHEPPARTON 2013 TABLE 7 REASON FOR VISIT-OVERNIGHT VISITORS TABLE 8 VISITATION ESTIMATES TABLE 9 RACES/EVENTS AND NUMBER OF VISITORS TABLE 10 NUMBER OF VISITORS TO PRECINCT TABLE 11 MATRIX OF RURAL RESIDENTIAL/EQUINE LIFESTYLE FAR CASE STUDIES TABLE 12 PROJECTED POPULATION - GREATER SHEPPARTON TABLE 13 PROJECTED DWELLINGS GREATER SHEPPARTON TABLE 14 SERVICE STATIONS: GREATER SHEPPARTON	31 39 40 40 41 43 43 43 M 49 59 63
FIGURE 1 METHODOLOGY APPROACH FIGURE 2 INVESTIGATION AREA AND LAND ALLOTMENTS FIGURE 3 PLANNING ZONES - INVESTIGATION AREA FIGURE 4 PLANNING OVERLAYS INVESTIGATION AREA FIGURE 5 EXISTING GREYHOUND RACING CLUBS - VIC FIGURE 6 TRENDS IN INDUSTRY REVENUE/INCOME (GRV) FIGURE 7 EXISTING HARNESS RACING CLUBS FIGURE 8 TRENDS IN KEY STATISTICS (HRV) FIGURE 9 SHEPPARTON HARNESS AND GREYHOUND PRECINCT EXISTI CONDITIONS PROPERTY OWNERSHIP - LAND PARCELS FIGURE 9 GOULBURN RIVER VALLEY REGION	14 17 20 27 28 30 31 34 NG 34 38 40	TABLE 4 KEY INDUSTRY STATISTICS - 2013 TABLE 5 PROJECTED POPULATION - GREATER SHEPPARTON TABLE 6 VISITATION TO GREATER SHEPPARTON 2013 TABLE 7 REASON FOR VISIT-OVERNIGHT VISITORS TABLE 8 VISITATION ESTIMATES TABLE 9 RACES/EVENTS AND NUMBER OF VISITORS TABLE 10 NUMBER OF VISITORS TO PRECINCT TABLE 11 MATRIX OF RURAL RESIDENTIAL/EQUINE LIFESTYLE FAR CASE STUDIES TABLE 12 PROJECTED POPULATION - GREATER SHEPPARTON TABLE 13 PROJECTED DWELLINGS GREATER SHEPPARTON TABLE 14 SERVICE STATIONS: GREATER SHEPPARTON TABLE 15 EQUINE AND GREYHOUND RELATED INDUSTRIES: GREAT	31 39 40 40 41 43 43 M 49 59 59 63
FIGURE 1 METHODOLOGY APPROACH FIGURE 2 INVESTIGATION AREA AND LAND ALLOTMENTS FIGURE 3 PLANNING ZONES - INVESTIGATION AREA FIGURE 4 PLANNING OVERLAYS INVESTIGATION AREA FIGURE 5 EXISTING GREYHOUND RACING CLUBS - VIC FIGURE 6 TRENDS IN INDUSTRY REVENUE/INCOME (GRV) FIGURE 7 EXISTING HARNESS RACING CLUBS FIGURE 8 TRENDS IN KEY STATISTICS (HRV) FIGURE 9 SHEPPARTON HARNESS AND GREYHOUND PRECINCT EXISTI CONDITIONS PROPERTY OWNERSHIP - LAND PARCELS FIGURE 9 GOULBURN RIVER VALLEY REGION FIGURE 10 ORIGIN OF SHEPPARTON HARNESS STARTERS 2013	14 17 20 27 28 30 31 34 NG 34 38 40	TABLE 4 KEY INDUSTRY STATISTICS - 2013 TABLE 5 PROJECTED POPULATION - GREATER SHEPPARTON TABLE 6 VISITATION TO GREATER SHEPPARTON 2013 TABLE 7 REASON FOR VISIT-OVERNIGHT VISITORS TABLE 8 VISITATION ESTIMATES TABLE 9 RACES/EVENTS AND NUMBER OF VISITORS TABLE 10 NUMBER OF VISITORS TO PRECINCT TABLE 11 MATRIX OF RURAL RESIDENTIAL/EQUINE LIFESTYLE FAR CASE STUDIES TABLE 12 PROJECTED POPULATION - GREATER SHEPPARTON TABLE 13 PROJECTED DWELLINGS GREATER SHEPPARTON TABLE 14 SERVICE STATIONS: GREATER SHEPPARTON TABLE 15 EQUINE AND GREYHOUND RELATED INDUSTRIES: GREAT SHEPPARTON	31 39 40 40 41 43 43 43 M 49 59 63 ER
FIGURE 1 METHODOLOGY APPROACH FIGURE 2 INVESTIGATION AREA AND LAND ALLOTMENTS FIGURE 3 PLANNING ZONES - INVESTIGATION AREA FIGURE 4 PLANNING OVERLAYS INVESTIGATION AREA FIGURE 5 EXISTING GREYHOUND RACING CLUBS - VIC FIGURE 6 TRENDS IN INDUSTRY REVENUE/INCOME (GRV) FIGURE 7 EXISTING HARNESS RACING CLUBS FIGURE 8 TRENDS IN KEY STATISTICS (HRV) FIGURE 9 SHEPPARTON HARNESS AND GREYHOUND PRECINCT EXISTI CONDITIONS PROPERTY OWNERSHIP - LAND PARCELS FIGURE 9 GOULBURN RIVER VALLEY REGION	14 17 20 27 28 30 31 34 NG 34 38 40	TABLE 4 KEY INDUSTRY STATISTICS - 2013 TABLE 5 PROJECTED POPULATION - GREATER SHEPPARTON TABLE 6 VISITATION TO GREATER SHEPPARTON 2013 TABLE 7 REASON FOR VISIT-OVERNIGHT VISITORS TABLE 8 VISITATION ESTIMATES TABLE 9 RACES/EVENTS AND NUMBER OF VISITORS TABLE 10 NUMBER OF VISITORS TO PRECINCT TABLE 11 MATRIX OF RURAL RESIDENTIAL/EQUINE LIFESTYLE FAR CASE STUDIES TABLE 12 PROJECTED POPULATION - GREATER SHEPPARTON TABLE 13 PROJECTED DWELLINGS GREATER SHEPPARTON TABLE 14 SERVICE STATIONS: GREATER SHEPPARTON TABLE 15 EQUINE AND GREYHOUND RELATED INDUSTRIES: GREAT	31 39 40 40 41 43 43 M 49 59 59 63

GOULBURN VALLEY HARNESS AND GREYHOUND RACING PRECINCT FEASIBILITY STUDY AND MASTERPLAN
DRAFT REPORT

TABLE 18 ONGOING ECONOMIC DRIVERS	73
TABLE 19 HOTELS, MOTELS AND MOTOR INNS IN SHEPPARTON	76
TABLE 20 SUPPLY OF CARAVAN PARK ACCOMMODATION NEAR	
SHEPPARTON	86
TABLE 21 SUPPLY OF CARAVAN PARK ACCOMMODATION NEAR	
SHEPPARTON	81
TABLE 22 ACCOMMODATION CHOICES FOR DOMESTIC OVERNIGHT	
VISITORS TO REGIONAL VICTORIA - 5 YEAR AVERAGE	83
TABLE 22 A STARL ACCOMMODATION ESTABLISHMENTS	9.4





GLOSSARY

GV - Goulburn Valley

GRV - Goulburn River Valley

HRV - Harness Racing Victoria

GRV - Greyhound Racing Victoria

SHRC - Shepparton Harness Racing Club

SGRC - Shepparton Greyhound Racing Club

SPC - Shepparton Pony Club

EA - Equestrian Australia

PCA- Pony Clubs Australia

PCAV - Pony Club Association of Victoria

HRCAV - Horse Riding Club Association of Victoria

NVSJC - The Northern Victorian Show Jumping Club

GRVT - Gaulburn River Valley Tourism

DMP - Destination Management Plan

MSS - Municipal Strategic Statement

MOU - Memorandum of Understanding

GOTAFE - Goulburn Ovens Institute of TAFE

RLZ - Rural Living Zone

GRZ - General Residential Zone

FZ2 - Farming Zone 2

5U4 - Special Use Zone 4

UFZ - Urban Floodway Zone

FO - Floodway Overlay

LSIO - Land Subject to Inundation Overlay

GOULBURN VALLEY HARNESS AND GREYHOUND RACING PRECINCT FEASIBILITY STUDY AND MASTERPLAN DRAFT REPORT

EXECUTIVE SUMMARY

BACKGROUND

Urban Enterprise has been appointed to undertake a feasibility study and masterplan for the Goulburn Valley Harness and Greyhound Racing Precinct and Investigation Area.

The masterplan provided in this document is the outcome of extensive consultation and market research into the various uses identified for the Investigation Area.

VISION

The Goulburn Valley Harness and Greyhound Precinct will continue to grow as an equine and greyhound events hub through the development of additional equine recreation areas, equine focused residential areas, expanded training facilities and quality tourist accommodation.

The masterplan will deliver strong community and economic benefit for Greater Shepparton through the attraction of additional visitors to events, provision of quality training and recreational facilities and the provision of tourism accommodation uses.

The Goulburn Valley Harness and Greyhound Racing Precinct Masterplan will continue to strengthen Greater Shepparton as a premier equine region.

STRATEGIC CONTEXT

The majority of the investigation area is Farming Zone 2 (FZ2), apart from the Harness and Greyhound Racing Precinct which is Special Use Zone 4 (SUZ4). The purpose of Farming Zone 2 is to provide the use of land for agriculture. The purpose for the Special Use Zone 4 is for harness and greyhound racing and a range of entertainment, recreational, commercial and community activities.

A Flood Overlay (FO) and Land Subject to Inundation Overlay (LSIO) exists over the south and North West corners of the precinct, as well as the north east corner. These zones and overlays restrict the level of development that can occur.

The Greater Shepparton Housing Strategy (2011) has estimated a need for 365 new dwellings per year to meet demand. Low density and rural living are currently underrepresented and reflect a gap in the market. The Greater Shepparton Housing Strategy also identifies the potential for rural living in the investigation area and highlights the importance of careful planning in the 'Kialla Paceway' precinct to minimise land conflicts between the facility and future residents.

Greater Shepparton's Rural Land Use Strategy (2010) highlights the importance of the equine industry to the Goulburn Valley and emphasises its economic value and community contribution to the region.

The Goulburn River Valley Destination Management Plan (2013) identifies the opportunity for the equine and greyhound industry to become a major draw card for the region. The plan also identifies the need for new tourism product to grow yield from the tourism sector such as accommodation targeted to market needs in Shepparton.





OVERVIEW OF THE HARNESS AND GREYHOUND SECTORS

There are 13 greyhound racing clubs in Victoria, with Shepparton being the only club in the north east of the State. This ensures that Shepparton has a large catchment for greyhound races which includes north east Victoria, the Murray Region and southern NSW.

In 2013, Greyhound Racing Victoria held a total of 937 race meetings with an 11.3% increase in attendance from the previous year.

There are 38 harness racing clubs across Victoria. In 2013, Harness Racing Victoria held 452 race meetings. Shepparton Racing Club is one of many clubs situated in Victoria's north east, however it is one of the strongest performing clubs in the region.

Both the greyhound and harness racing industries have reported strong income growth over the past five years. In the case of the Harness Racing, much of this growth can be attributed to the introduction of Tabcorp Park and its non-racing entertainment, tourism and hospitality functions.

Greyhound Recing Victoria has had strong growth in revenue on the back of a greater share of income from Tabcorp and increased wagering as a result of more race meets.

Industry trends highlight that the opportunity for the Goulburn Valley Harness and Greyhound Racing Precinct is to grow visitation through events, and greater entertainment during race nights. Tabcorp Park provides a good example of how multiple strong revenue streams can be leveraged from Harness Racing facilities and wagering.

There is an opportunity for the Goulburn Valley Harness and Greyhound Precinct to become a premier racing precinct in Regional Victoria.

GOULBURN VALLEY HARNESS AND GREYHOUND RACING CLUBS FACILITIES AND OPERATIONS

The Harness and Greyhound Racing Precinct is largely built out across the site, with little room for broad scale expansion. The Greyhound Racing Club occupies the front of the site, with the Harness and Pony Club situated at the rear.

The precinct is home to excellent function room facilities including the Greyhound Racing Club's function room which accommodates 200 seated patrons. The Harness Racing Club's AH Rathjen Dining room and the Winning Post Complex has a capacity of 400 standing and 250 seated guests respectively.

Discussion with the clubs highlights that there is no requirement for short to medium term expansion of their operations, however both clubs concede that a straight track in the precinct will grow the training potential of the precinct. In the long term, consideration of other ancillary facilities may be made such as gaming facilities, full time bistro function and accommodation. These type of facilities will provide the potential to increase visitation to the precinct and complement the racing functions.

The Harness and Greyhound Racing Clubs would like to see buffers around the precinct to protect any long term potential conflict from residential encroachment that might impact on their long term use.

GOULBURN VALLEY HARNESS AND GREYHOUND RACING PRECINCT FEASIBILITY STUDY AND MASTERPLAN
DRAFT REPORT

BUSINESS GROWTH OPPORTUNITIES FOR THE CLUBS

Greater Shepparton is projected to grow substantially over the next 15-20 years. Victoria in Future projects that Greater Shepparton population will experience a total of 23% growth between 2014 and 2031. This will provide growth in local market demand for function spaces, events and memberships for the clubs.

Greater Shepparton is a key visitor node within the Goulburn River Valley Tourism Region, attracting 1.1 million visitors per annum. A large proportion of visitors to the Goulburn River Valley are visiting for special events or for business reasons. This highlights the strength of business and non-business event markets in Shepparton.

It is estimated that the Harness and Greyhound Racing Precinct attracts around 65,000 visitors per annum, of which around 9,500 are estimated to be overnight visitors to Shepparton. Visitation to the precinct creates demand for food, beverage, accommodation and equine/greyhound services in Shepparton.

There is opportunity for the equine precinct to grow visitation through attracting more social and non-social events and through development of the entertainment offer during race nights and non-racing times.

PHYSICAL ISSUES AND OPPORTUNITIES

The key physical issues and opportunities to be considered when developing the precinct and investigation area are:

- Minimise entry points to the precinct and investigation area from the Goulburn Valley Highway. A service road may be implemented to provide access to properties.
- Land on the corner of the Goulburn Valley Highway and River Road will be required to allow for a sweeping bend and traffic changes in the long term to support large vehicle transport.
- Entry points should be minimised on River Road as it is a heavy vehicle thoroughfare;
- Improved traffic management at all interactions surrounding the precinct will be required with further development of the investigation area;
- Large areas of the site are subject to flooding and development in these areas should
- Due to the precinct's distance from water and sewerage treatment plants it is Goulburn Valley Water's preference that conventional residential development in the area be minimised, otherwise large and costly infrastructure improvements will be required.
- Channel water is provided to the precinct by Goulburn Murray Water, which could be put underground as the demand for water in the area is not of a large agricultural scale. Properties and residents would still require access to raw water, this means that a straight track could be built within the precinct in replacement of the existing channel.
- General landscape amenity of the precinct could be improved with tree plantings, trails and way finding signage





CONSULTATION

Urban Enterprise has undertaken a number of consultation sessions to support the preparation of the masterplan for the Goulburn Valley Harness and Greyhound Racing Precinct. The initial consultation was conducted with landowners, referral authorities and recreation equine clubs early in the strategy process.

A Background Discussion Paper was released and the general public were invited to submit in support or opposition of options considered for the Investigation Area.

The Background Discussion Paper and atternative concepts considered received a total of 24 submissions.

Key concepts supported included:

- Expansions of recreational equine uses;
- Commercial, tourism and accommodation uses; and
- Equine related rural living allotments.

Key issues that were raised through submissions included:

- Bias toward Harness & Greyhound Clubs;
- Potential impacts on Harness and Greyhound Racing operations through future development of Investigation Area 1;
- Lack of landowner consultations;
- Lack of reference to the Greater Shepparton Housing Strategy; and
- Potential conflicts between on-site animals (greyhounds) and surrounding residents

The final masterplan has been prepared with reference to feedback received during this process.

FUTURE LAND USE ASSESSMENT AND RECOMMENDATIONS

The future land use opportunities of the investigation area include low density residential allotments, rural living allotments (equine), equine recreation, commercial, tourism accommodation and equine services.

There is strategic support for low density residential and rural living residential uses in the precinct, however it will be important that these do not adversely impact the existing Harness and Greyhound Racing Precinct. If this were themed for equine, it would build on the synergies with the current Greyhound and Harness Racing functions in the precinct. Initial discussions with representatives of the equine recreation sector suggest 1 - 2.5 hectares for equine/greyhound lifestyle allotments. Further strategic support shows that the optimum lot sizes for low density residential is between 2,000 and 8,000 m².

Strengthening the equine role of the precinct through land provided for equine recreational uses and commercial equine uses will provide greater market demand for equine themed rural living uses. This will also assist in growing the precinct as the home of the equine industry. Discussions with the equine recreational sector highlight a lack of facilities to accommodate the growing needs of clubs in the region. In particular the pany club has use conflicts with the training undertaken at the rear of the site. The precinct provides the opportunity to collocate a number of the Goulburn Valley's equine recreational clubs into one precinct.

There is market support for visitor accommodation within the Investigation Area 1, notably to leverage off visitation to the racing precinct and equine recreation uses, but also to provide accommodation more broadly to Shepparton and the surrounding region.

In addition to equine related uses within the precinct, a highway service centre leveraging from exposure to Shepparton's heavy vehicle route may also be considered.

The precinct is best developed with a mix of the above uses in mind as they can complement each other. The key for the investigation area is to bring all of these uses together in a spatial way that complements the existing function of the area.

GOULBURN VALLEY HARNESS AND GREYHOUND RACING PRECINCT FEASIBILITY STUDY AND MASTERPLAN
DRAFT REPORT

RECOMMENDED MASTERPLAN

The masterplan has been designed to develop a strong integrated precinct which leverages off the existing equine and greyhound events and training role of the Kialla Paceway. Expansion of equine uses including a new purpose designed recreation equine area and rural equine residential will create a strong home for the equine sector uses in Greater Shepparton.

Commercial accommodation uses are proposed to leverage from visitation to the precinct, but will also meet accommodation gaps in the Greater Shepparton Region.

Low density residential uses will provide diversity in the dwelling stock for Shepparton, creating a high quality residential precinct.

Section 9 provides an overview of the proposed masterplan.

ECONOMIC IMPACT OF THE MASTERPLAN

The proposed masterplan for the Equine and Greyhound Precinct will enable the following economic benefits to the Victorian economy:

- \$287 million in output and 744 jobs during the construction phases of development;
- A minimum ongoing impact of \$12 million in output and 73 jobs per annum;

The vast majority of these jobs will be within Greater Shepparton due to the large scale of Shepparton's construction industry and population base to support ongoing service sector obs.

The ongoing economic impact identified is conservative as it does not include ongoing jobs generated from the proposed service centre nor does it account for additional expenditure to Greater Shepparton by attracting new visitors to the region outside of accommodation expenditure and expenditure within the Equine and Greyhound Precinct.





1. INTRODUCTION

1.1. PROJECT OVERVIEW

Urban Enterprise was commissioned by Greater Shepparton City Council to prepare a Feasibility Study and Masterplan for the development of The Goulburn Valley Harness and Greyhound Racing Precinct and surrounding Investigation Area 1. The study will draw on Urban Enterprise's extensive knowledge and experience working within the equine and tourism industry and land use planning. Urban Enterprise is supported by Planisphere, landscape and urban design consultants.

The study assesses the performance of the equine and greyhound industry in Victoria and also within Greater Shepparton. In addition, the study identifies potential opportunities for the precinct as well as any physical issues and constraints. This study provides a clear direction for the future use of the precinct and the surrounding area.

The Feasibility Study and Masterplan has a project steering committee consisting of:

- The City of Greater Shepparton;
- The Shepparton Harness Racing Club; and
- The Shepparton Greyhound Racing Club.

The role of the project steering committee is to ensure the project brief is delivered by providing background information and contributing to the consultation process. The steering committee is not a part of the decision making process, this role and responsibility rests solely with Greater Shepparton City Council.

This study is informed by council strategies which identify this precinct as a future growth area of Shepparton, as well as numerous community stakeholders including the Shepparton Harness and Greyhound Racing Clubs, Shepparton equine clubs, referral authorities and landowners within and adjoining Investigation Area 1.

1.2. PROJECT OBJECTIVES

The Feasibility Study and Masterplan will guide the future development of the Goulburn Valley Harness and Greyhound Precinct and surrounding land. The objectives of this study are as follows:

- Understand the strategic context of the precinct Review local planning policy and council documents, which identifies this precinct as a future growth area of Shepparton.
 This will require an analysis of the adequacy and functionality of current facilities within the precinct.
- Identify the current state of the equine and greyhound industry in Victoria Investigate the strengths and weaknesses of the equine and greyhound industry, as well as investigating the regional demand for an upgrade or extension of facilities within the precinct.
- Assess potential demand and relative competitiveness for this precinct within the region and Victoria - Identify the regional catchment for this precinct and assess competing precincts in the region.
- Determine the economic impact of any proposed development to Greater Shepparton and the region - Assess the economic outcome in terms of employment, tourism and the equine industry.
- Evaluate the development costs associated with potential improvements to the racing complex and surrounding areas, and undertake a cost benefit analysis.
- Investigate the viability of ancillary activities to harness racing and greyhound racing that could be established within the precinct as a means of leveraging off existing operations.
- Investigate how the development of the precinct could be delivered, including funding sources and acquiring land within the precinct.

1.3. METHODOLOGY

Figure 1 represents the step by step methodology for the Goulburn Valley Harness and Greyhound Racing Precinct Feasibility Study.

The project will be delivered in five key stages and are as follows:

Inception, Background Review and Consultation

- Inception including agreement of the scope of works, initial inception and site visits.
- Literature Review providing a review of background information, literature and key policy/strategy.
- Consultation extensive stakeholder consultation with the project steering committee, key Council departments, referral authorities, as well as affected landowners within and adjoining the investigation area.

Feasibility Study [Background Discussion Paper]

- Regional Positioning providing an assessment of the importance of the facility to the region and the potential to be positioned as a regional leader in the equine industry.
- Analysis of Existing Conditions an audit and condition report of existing facilities.
- Market Analysis including investigation of current uses, identification of demand and a review of market trends and potential markets.
- Assessment of Development Alternatives examining the range of facilities and activities for inclusion in the masterplan and an assessment of potential development scenarios; with the ultimate selection of a preferred development alternative.
- Economic considerations analysing the viability of proposals, the economic impact of the preferred development alternative and potential funding opportunities.

Recommendations Report.

 Following consultation of the Background Discussion Paper a recommended concept will be proposed.

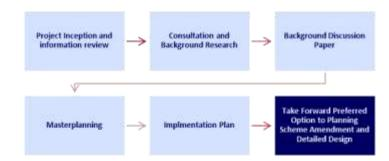
Masterplan

 Preparation of a masterplan for the investigation area - to address the key objectives and recommended concept.

Final Reporting

 Final Report - the delivery of a final report that succinctly summaries all elements of the project in a consolidated report.

FIGURE 1 METHODOLOGY APPROACH



URBAN ENTERPRISE PTY LTD



1.3.1. CONSULTATION PROCESS

Urban Enterprise conducted a number of stakeholder workshops with the steering committee and recreational equine and greyhound clubs, as well as one-on-one meetings with council staff, referral authorities and affected land owners located within and around the investigation area. The consultation process helped identify physical constraints and issues associated with the investigation area and presented potential opportunities for the future direction and development of the precinct.

The consultation process included the following steps:

- · Preparation of project information for stakeholders;
- Project information and invitations to attend a one-on-one interview sent to all landowners within and adjoining Investigation Area 1 and referral authorities;
- Arrangement of in region consultation including invites to a recreational equine industry workshop, council staff workshop and harness and greybound industry workshop;
- 10. In region consultation
 - Meetings with landowners who responded to the invitation to meet
 - Meetings with referral authorities
 - Workshop with Harness and Greyhound Clubs and State representatives
 - Meetings with various council departments
 - Workshop with recreation horse industry
- Presentation of issues, opportunities and options to steering committee and Greater Shepparton City Council;
- 12. Exhibition of Background Discussion Paper; and
- 13. Comment on Background Discussion Paper received and reviewed

1.4. KEY STAKEHOLDERS

PROJECT STEERING COMMITTEE

The Feasibility Study and Masterplan has a project steering committee consisting of:

- Greater Shepparton City Council;
- The Shepparton Harness Racing Club; and
- The Shepparton Greyhound Racing Club

The role of the project steering committee is to ensure the project brief is delivered by providing background information and contributing to the consultation process. The steering committee is not a part of the decision making process, this role and responsibility rests solely with the Greater Shepparton City Council.

Urban Enterprise conducted a workshop with the project steering committee to understand existing conditions for the racing precinct, and understand current operations. The workshop also helped understand physical constraints for the precinct and potential opportunities.

REFERRAL AUTHORITIES

Urban Enterprise invited a number of referral authorities to participate in the consultation process. Thirty minute sessions were allocated for each authority in order to understand existing conditions. Urban Enterprise met with the following authorities: Vic Roads, Goulburn Valley Water, Goulburn Murray Water, Department of Primary Industries, GRVT and Tourism Greater Shepparton.

Referral authorities that were invited to participate, but could not attend include: Goulburn Broken Catchment Authority, CFA, APA Group, Powercor Australia, EPA and PTV.

COUNCIL STAFF

Urban Enterprise met with a number of council staff from several departments including representatives from Strategic Planning, Sustainability and Environment, Events and Tourism, Waste Management and Property.

GOULBURN VALLEY HARNESS AND GREYHOUND RACING PRECINCT FEASIBILITY STUDY AND MASTERPLAN DRAFT REPORT

LANDOWNERS

Landowners were formally contacted by Greater Shepperton City Council to participate and contribute in the consultation process. Landowners were informed of the porject brief and potential outcomes, as well as notified of specific times and dates in which consultation sessions would be occurring. Several weeks prior to the allocated dates, landowners were sent a letter in the post outlining the purpose of the study and the importance for them to contribute in the process to aid in understanding certain aspirations and opportunities for the investigation area, as well as physical issues and contraints.

Landowners were instructed to contact Urban Enterprise to book a specific thirty minute oneon-one session at the Greater Shepparton City Council offices.

Landoweners have subsequently been provided with opporutnity to provide comment on the background discussion paper options and also the draft report

EQUINE CLUBS

Urban Enterprise conducted a workshop for the region's equine clubs to gain an understanding of physical issues facing the clubs, as well as potential opportunities for these clubs in the future. The following equestrian clubs attended the workshop: Shepparton Pony Club, Goulburn Valley Equestrian Club, Southern Seven Cutting Horse Association, Goulburn Valley Show jumping Club and Goulburn Valley Pony Club.

Follow up consultation has been conducted with the Shepparton Pony Club and Goulburn Valley Equestrian Club to determine their space and facilities requirements

1.5. SITE DETAILS

1.5.1. LOCATION AND SPECIFICATIONS

The report refers to two separate areas and include:

- The Investigation Area; and
- The Goulburn Valley Harness and Greyhound Racing Precinct.

Figure 2 shows the two separate areas as discussed.

INVESTIGATION AREA

The Investigation Area for this project is the area which is enclosed by the Goulburn Valley Highway, Mitchell Road, Archer Road and River Road, located in Kialla, Greater Shepparton. The area of the precinct is approximately 3.1 km² (310 hectares).

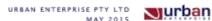
The investigation area is approximately 7.5 km south of the Shepparton CBD along the Goulburn Valley Highway. The Seven Creeks runs through the south west corner of the

Apart from the Harness and Greyhound Racing Precinct, the investigation area consists of privately owned allotments.

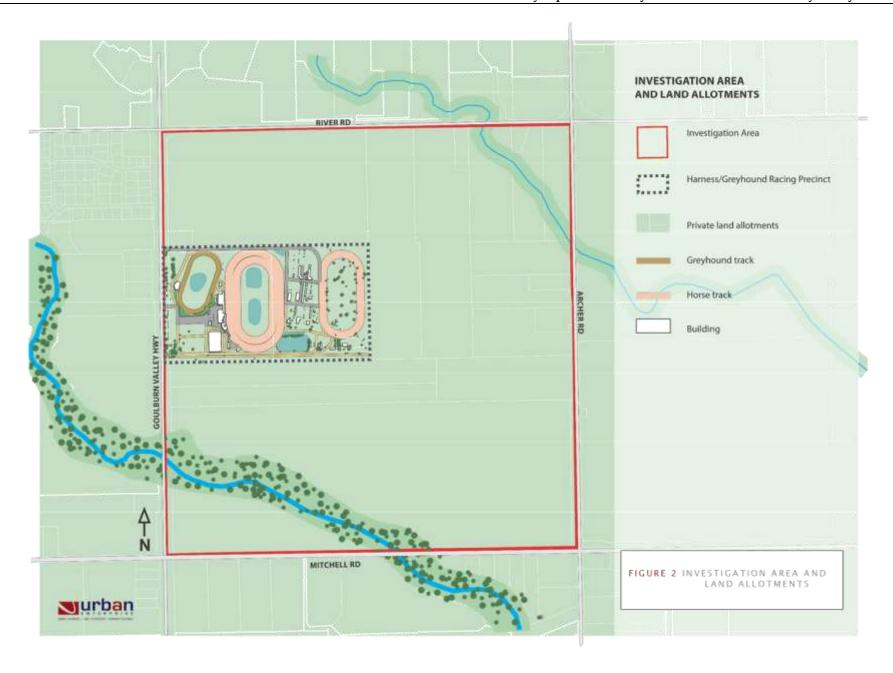
GOULBURN VALLEY HARNESS AND GREYHOUND RACING PRECINCT

The Harness and Greyhound Racing Precinct is defined by the Special Use Zone 4. This area includes the Shepparton Harness and Greyhound Racing Clubs and their ancillary facilities, as well as the training facilities, which includes a training track and stables. This area is located directly behind the harness racing track. This area is shared between the Shepparton Harness Racing Club and the Shepparton Pony Club.

There is one access point to the Shepparton Harness and Greyhound Racing Precinct from the Goulburn Valley Highway.









2. STRATEGIC CONTEXT

2.1. INTRODUCTION

The following section analyses key background and reference documents. This will highlight any significant documentation or strategic work related to the equine and tourism industry, Shepparton's residential market, as well as the precinct and investigation area shown in Figure 2.

Documents reviewed in this section include:

- Greater Shepparton Planning Scheme;
- Greater Shepparton Housing Strategy (2011);
- Greater Shepparton Council Plan and Strategic Resources Plan (2009-2013);
- Greater Shepparton 2030 Plan;
- Regional Rural Land Use Strategy (2010);
- Municipal Strategic Statement;
- Greater Shepparton Economic Development Strategy (2009-2012);
- Goulburn River Valley Tourism Development Plan (2011-2016); and
- Goulburn River Valley Destination Management Plan (2013).

KEY FINDINGS

- The majority of the investigation area is Farming Zone 2 (FZ2), apart from the Harness and Greyhound Recing Precinct which is Special Use Zone 4 (SUZ4).
 The purpose of Farming Zone 2 is to provide the use of land for agriculture. The purpose for the Special Use Zone for the Harness and Greyhound Racing Precinct is for horse racing and a range of entertainment, recreational, commercial and community activities.
- A Flood Overlay (FO) and Land Subject to Inundation Overlay (LSIO) exists over the south and north west corners of the precinct, as well as the north east corner.
 These zones and overlays restrict the level of development that can occur.
- The Greater Shepparton Housing Strategy (2011) has estimated a need for 365 new dwellings per year to meet demand, low density, rural living is limited and currently reflects a gap in the market. The Greater Shepparton Housing Strategy also identifies the potential for rural living in the investigation area and highlights the importance of careful planning in the Kialla Paceway precinct to minimise land conflicts between the facility and future residents.
- The Greater Shepparton Rural Land Use Strategy (2010) highlights the importance of the equine industry to the Goulburn Valley and emphasises its economic value to the region.
- The Goulburn River Valley Destination Management Plan (2013) identifies the
 opportunity for the equine and greyhound industry to become a major draw card
 for the region. The plan also identifies the need for new tourism product to grow
 yield from the tourism sector such as accommodation targeted to market need.

2.2. PLANNING POLICY

2.2.1. PLANNING ZONES

Figure 3 shows the planning zones for the land within and adjoining the investigation area. The overwhelming majority of land within the investigation area is Farming Zone 2 (FZ2). The Harness and Greyhound Racing Precinct adjoining The Goulburn Valley Highway is a Special Use Zone (SUZ4) and Seven Creeks which runs through the south west corner and the tributary of the Seven Creeks which runs through the north east corner of Investigation Area 1 is an Urban Floodway Zone (UFZ).

Across the Goulburn Valley Highway, directly west of the investigation area, is General Residential Zone (GRZ) and Neighbourhood Residential Zone (NRZ1). The land directly north and directly south of the investigation area is Rural Living Zone (RLZ) and the land directly east of the investigation area is Farming Zone 2 (FZ2).

Mitchell Boad

FIGURE 3 PLANNING ZONES - INVESTIGATION AREA

Source: planning Maps Online





2.2.2. GREATER SHEPPARTON PLANNING SCHEME

The following outlines the purpose of use for each zone and overlay and summarises the key clauses and schedules that directly relate to the land within and directly adjoining the investigation area. There are a number of uses that each zone allow, require a permit or are prohibited. Table 1 summarises the permit requirements across each of the zones, as taken from the Greater Shepparton Planning Scheme's table of uses. This table is a general summary of permit requirements, and does not take into account unique requirements.

GENERAL RESIDENTIAL ZONE

Clause 32.08 of the Greater Shepparton Planning Scheme states that the purpose of the General Residential Zone is to:

- "Provide a diversity of housing types and moderate housing growth in locations offering good access to services and transport.
- Encourage residential development that respects the neighbourhood character.
- In appropriate locations, to allow educational, recreational, religious, community and a limited range of other non-residential uses to serve local community needs."

The General Residential Zone, which is located directly west of the investigation area, does not require a permit for a dwelling, a bed and breakfast (no more than ten persons) and animal keeping (under two animals). However, a permit is required for subdivision, building and works, accommodation (other than B&B) and formal keisure and recreation. Animal boarding and horse stables are prohibited in the General Residential Zone.

RURAL LIVING ZONE

Clause 35.03 of the Greater Shepparton Planning Scheme state that the purpose of the Rural Living Zone is to:

- "Provide for residential use in a rural environment."
- Provide for agricultural land uses which do not adversely affect the amenity of surrounding land uses.

- Protect and enhance the natural resources, biodiversity and landscape and heritage values of the area.
- Encourage use and development of land based on comprehensive and sustainable land management practices and infrastructure provision.⁹

Rural living zone is located directly north of the investigation area and there are no permits required for a dwelling, B&B (no more than ten persons), animal keeping and informal outdoor recreation. A permit is required for subdivision, building and works, accommodation (other than B&B), agriculture and leisure and recreation. Retail premises are prohibited under section 2 of clause 35.03-1.

FARMING ZONE 2

Clause 35.07 of the Greater Shepparton Planning Scheme states that the purpose of the Farming Zone is to:

- "Provide for the use of land for agriculture.
- Encourage the retention of productive agricultural land.
- Ensure that non-agricultural uses, including dwellings, do not adversely affect the use
 of land for agriculture.
- Encourage the retention of employment and population to support rural communities.
- Encourage use and development of land based on comprehensive and sustainable land management practices and infrastructure provision.

The majority of the investigation area is farming zone 2 (apart from the harness and greyhound racing precinct). Farming zone 2 does not require a permit for a dwelling as well as agriculture and animal keeping. A permit is required for subdivision, accommodation, camping and caravan, B&B and leisure and recreation. Retail premises are prohibited.

GOULBURN VALLEY HARNESS AND GREYHOUND RACING PRECINCT FEASIBILITY STUDY AND MASTERPLAN
DRAFT REPORT

SPECIAL USE ZONE 4

Schedule four to Clause 37.01 of the Greater Shepparton Planning Scheme states that the purpose of the Special Use Zone 4 is to:

- "Provide for the use of the Kialla Paceway for horse racing and a range of entertainment, recreational, commercial and community activities.
- Encourage the multiple use of land and buildings within the Kialia Paceway in order to facilitate its usage throughout the year.
- Ensure that the combination of uses, their density, and the scale and character of any development do not prejudice the amenity of surrounding land.
- Ensure that the future use and development of the Kialia Paceway occurs in a planned and orderly manner."

The Shepparton Harness and Greyhound Racing Precinct is a Special Use Zone 4. This relates specifically to Kialla Paceway and is designated for horse and greyhound racing and a range of entertainment, recreational, commercial and community activities.

Building and works and leisure and recreation infrastructure require permits.

URBAN FLOODWAY ZONE

Clause 37.03 of the Greater Shepparton Planning Scheme states that the purpose of the Urban Floodway Zone is to:

- "Identify waterways, major floodpaths, drainage depressions and high hazard areas within urban areas which have the greatest risk and frequency of being affected by
- Ensure that any development maintains the free passage and temporary storage of floodwater, minimises flood damage and is compatible with flood hazard, local drainage conditions and the minimisation of soil erosion, sedimentation and silting.
- Protect water quality and waterways as natural resources

TABLE 1 SUMMARY OF PERMIT REQUIREMENTS FOR PLANNING ZONES

USE	GRZ	RLZ	FZ2	5024	UFZ
Dwelling					
Subdivision					
Building/works					
Accommodation					
Camping/caravan					
888					
Agriculture					
Leisure & recreation					
Retail Premises					
Animal keeping					
Animal boarding					
Horse stables					
No permit	required				
Permit req	uired				
Prohibited					
Subject to	requirements				

URBAN ENTERPRISE PTY LTD



FO

2.2.3. PLANNING OVERLAYS

Figure 4 shows the planning overlays that currently exist on the land within and adjoining the investigation area. Due to the Seven Creeks running through the south west corner and the tributary of Seven Creeks running through the north east of Investigation Area 1, there are certain parts of the precinct that are subject to flooding and inundation.

A Flood Overlay (FO) exists over a portion of the Hamess and Greyhound Racing Precinct as well as the southern border of the investigation area, along Mitchell Road. A Land Subject to Inundation Overlay (LSIO) exists in the north west corner, as well as a large proportion of the southern half of the investigation area.

Planning overlays are detailed with specific allowances and restrictions. Permits are required for subdivision and building and works. Refer to Table 2 for a summary of overlay planning permit requirements.

River Rd

Couldarin Valley Heyy

ED

Archer Rd

FIGURE 4 PLANNING OVERLAYS INVESTIGATION AREA

Mitchell Rd

Source: pilenning Maps Online

GOULBURN VALLEY HARNESS AND GREYHOUND RACING PRECINCT FEASIBILITY STUDY AND MASTERPLAN
DRAFT REPORT

FLOODWAY OVERLAY

Clause 44.03 of the Greater Shepparton Planning Scheme states that the purpose of a floodway overlay is to:

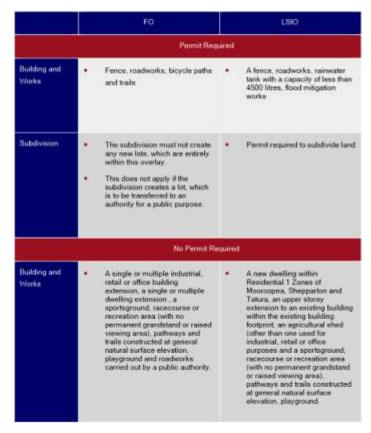
- "Identify waterways, major floodpaths, drainage depressions and high hazard areas which have the greatest risk and frequency of being affected by flooding.
- Ensure that any development maintains the free passage and temporary storage of floodwater, minimises flood damage and is compatible with flood hazard, local drainage conditions and the minimisation of soil erosion, sedimentation and silting.
- Protect water quality and waterways as natural resources in accordance with the provisions of relevant State Environment Protection Policies, and particularly in accordance with Clauses 33 and 35 of the State Environment Protection Policy (Waters of Victoria).
- Ensure that development maintains or improves river and wetland health, waterway
 protection and flood plain health."

LAND SUBJECT TO INUNDATION OVERLAY

Clause 44.04 of the Greater Shepparton Planning Scheme states that the purpose of the Land Subject to Inundation Overlay is to:

- "Identify land in a flood storage or flood fringe area affected by the 1 in 100 year flood or any other area determined by the floodplain management authority.
- Ensure that development maintains the free passage and temporary storage of floodwaters, minimises flood damage, is compatible with the flood hazard and local drainage conditions and will not cause any significant rise in flood level or flow velocity.
- Protect water quality in accordance with the provisions of relevant State Environment
- Ensure that development maintains or improves river and wetland health, waterway protection and flood plain health."

TABLE 2 SUMMARY OF PERMIT REQUIREMENTS FOR PLANNING OVERLAYS



URBAN ENTERPRISE PTY LTD MAY 2015



2.3. LITERATURE REVIEW

The literature review provides a summary of Greater Shepparton and equine/greyhound releted documents that align with the local/regional equine and greyhound industry as well as any future residential/housing/population projections and locations in Greater Shepparton.

2.3.1. COUNCIL DOCUMENTS

GREATER SHEPPARTON MUNICIPAL STRATEGIC STATEMENT

The Municipal Strategic Statement (MSS) is a concise statement of the key strategic planning, land use and development objectives for the municipality and the strategies and actions for achieving the objectives.

The MSS identifies several investigation areas that have been earmarked for potential future housing settlement in the framework plans. These areas have been identified as potential future areas to be rezoned or for high density residential development due to their proximity to amenity and growth areas. The two investigation areas in Kialla include:

- Investigation Area 1 Kialla Paceway and Shepparton Greyhound Racing environs.
 This area surrounds and includes the greyhound and trotting facilities and is directly adjacent to the Shepparton South Growth Corridor. There is potential to extend services to this land. However, future residential development within this area will be dependent on amenity issues such as lighting, noise, odour and dust being addressed to ensure that the long term interests of the racing facilities are protected.
- Investigation Area 2 Raftery Road, Kialia. The land is adjacent to the Shepparton South Growth Corridor and is situated between the Seven Creeks and Goulburn River corridors. Development is currently restricted by the 8ha minimum lot size under the Rural Living Zone. Higher density development is dependent on issues relating to servicing, flooding and the environmental assets of the two river corridors being resolved.

The Kialla Paceway investigation area has the potential to be rezoned as residential, however there are concerns of noise, light and odour pollution from the Harness and Greyhound racing precinct. Any future development mustn't interfere with the long term interests and operations of the racing clubs. GREATER SHEPPARTON HOUSING STRATEGY (2011)

The Greater Shepparton Housing Strategy was prepared in order to provide a guide for the future provision and long term identification of residential land within the municipality.

The Greater Shepparton Housing Strategy (2011) has predicted that accommodating the growing population will require an additional 9,100 dwellings by 2031. This means that an average of 365 new dwellings will be needed every year to meet demand. Additional land for residential development will be required. While there is more than sufficient residential zoned land to accommodate conventional residential development over the next 10-20 years, opportunities for low density and rural living are guite limited.

Some of the relevant strategic directions of the Greater Shepparton Housing Strategy (2011) are:

- Locate residential development in locations appropriate to its intended use;
- Create sustainable living environments which conserve land and energy and are integrated with existing networks and systems; and
- Provide a diversity of housing options which become long-term assets to their neighbourhood.

The housing strategy plans for a mix of housing into locations proximate to shops, jobs, public transport, entertainment and open space. This will allow the most amount of people to take advantage of these local uses and spread the benefits of these areas as widely as possible.

Greater Shepparton currently has approximately 5,000 ha of zoned residential land which consist of 2,400 ha of Residential Zone 1 (R1Z), 775 ha of Low Density Residential Zone (LDRZ), and 1,000 ha of Rural Living Zone (RLZ).

The Greater Shepparton Housing Strategy also acknowledges that the investigation area is a potential location for future low density residential and rural living:

"Low Density Residential and Rural Living development has been limited in Greater Shepparton in recent times. There is anecdotal evidence that the current minimum lot size of 8ha within the Rural Living Zone (RLZ) is inhibiting further development. Other explanations include the reluctance of landholders to subdivide land where there is a

GOULBURN VALLEY HARNESS AND GREYHOUND RACING PRECINCT FEASIBILITY STUDY AND MASTERPLAN
DBAFT REPORT

perception that there could be further development and rezoning opportunities for higher densities".

And:

"There is some potential for rural living and low density within the current growth boundaries of Shepparton, Mooroopna and Kialla, however the location of these developments should not inhibit the future growth of the urban area and encourage land banking or leapfrogging. One example is the Kialla Paceway precinct that will require careful planning to minimise land use conflicts between this facility and future residents".

GREATER SHEPPARTON COUNCIL PLAN & STRATEGIC RESOURCES PLAN (2009-2013)

The Greater Shepparton Council Plan is updated every four years and drives strategic direction in collaboration with community, councillors and council staff and reflects community aspirations, needs and expectations.

Key points from the council plan and strategic resources plan (2009-2013) are to:

- Encourage innovative, appropriate, sustainable and affordable housing solutions;
- Encourage sustainable municipal growth and development; and
- Develop a mix of sustainable tourist attractions, festivals and events

GREATER SHEPPARTON 2030 PLAN

The Greater Shepparton 2030 Plan was prepared in order to build sustainable economic activity and maximise the quality of life in the municipality over the next 20 years.

Some key predictions in the plan for housing and settlement for the next 20 years include:

"The municipality's population will continue to grow from its current level of 59,660 persons towards 71,000 persons in 2021 and on to 75,700 persons by 2030. The multicultural and ethnic base will broaden and expand and the aboriginal community will remain a significant group in the local area.

- The size of households will decrease towards 2.7 persons per household; household structures will become more diverse and complex leading to a need for greater diversity in house types for a broad range of socio-economic characteristics.
- The overall population will "age" with the "baby boomers" moving into the latter part of their life cycle with a consequential greater demand upon health and support services and housing specifically suited to the needs of this sector.
- The environment and climatic benefits of the region, linked to an exodus to regional centres and coastal areas (within convenient access to the metropolitan areas) will see higher rates of persons attracted to the region for retirement and lifestyle reasons.
- The demand for rural residential environments will be tempered by greater concern to protect the productive capacity of soils and areas of native vegetation, provide services efficiently and cut dependence on fossil fuels to access facilities."

The plan outlines a number of factors that will influence the siting and layout of new residential areas. Some of these factors include:

- Access to services;
- Water management;
- Energy efficiency; and
- Provision of diverse housing opportunities.

REGIONAL RURAL LAND USE STRATEGY (2010)

The purpose of this strategy is to develop consistent strategies and regulatory controls for the management of land use and development across the regions rural land.

The Regional Rural Land Use Strategy (2010) highlights the economic value and contribution of the horse racing industry within the Goulburn Valley.

The Strategy provides the following economic indicators for the Goulburn Valley Equine Industry:

 The GV region produces approximately 60% of all Victorian foals from many of the nation's key breeders and trainers.

URBAN ENTERPRISE PTY LTD



- In 2007, the Victorian harness racing industry had an estimated value of \$700 million per annum that included a significant employment component with over 11,000 people employed across the State. It is estimated that approximately \$72 million of industry value is derived out of the Goulburn Valley.
- \$36 million pa in industry turnover associated with racing, breeding and training activities.
- \$24 million pa in on-course and off-course wagering associated with the GV Region's harness racing meetings.
- \$12 million pa generated in State and Federal taxes levied on the GV Region's harness racing activities (Essential Economics 2007).

The thoroughbred racing industry within the Goulburn Valley:

- Generates some \$97 million annually in real gross value added, and equivalent to 6% of real gross value added in the industry in Victoria.
- Comprises 251 breeders, 210 trainers and 1,931 owners.
- Generates \$23.9 million annually in expenditures by breeders and trainers.
- Supports 1,130 full-time jobs.
- Generates \$8.5 million in tax revenue to State Government and \$10.5 million in tax revenue to Commonwealth Government.
- Generates total wagering of \$239 million annually of which 95% is TAB off course.

Other significant factors within this strategy include:

- Horse racing has a positive social outcome for regional communities as it is important in providing community identity, social cohesion and facilities for community use and enjoyment.
- Kialla is recognised as a development area for rural living for residents to create hobby or lifestyle farms,

MUNICIPAL STRATEGIC STATEMENT (MSS)

The Municipal Strategic Statement (MSS) makes reference to future residential development. It states that the municipality must ensure that there is an adequate land supply for residential and rural residential purposes, as well as promoting a choice and variety of housing.

The need for housing diversity and choice is advocated in State Planning Policy and is reflected in Clause 21.05-1 of council's MSS. In addition, the predominant form of housing in Shapparton is a detached three to four bedroom house on a larger lot.

GREATER SHEPPARTON ECONOMIC DEVELOPMENT STRATEGY (2009-2012)

The Greater Shepparton Economic Development Strategy is intended to increase the Council's capacity to identify and pursue economic development initiatives. The focus is identifying opportunities to promote investment and employment growth within a continually changing domestic and international economic and environmental landscape.

The Greater Shepparton Economic Development Strategy (2009-2012) makes a number of references to the Shepparton residential market, as well as population growth and housing projections.

Greater Shepparton's residential property sales reflect the same patterns as regional Victoria. The projected growth in Greater Shepparton's resident population between 2009 and 2026 (+10,000 persons, representing an average annual increase of 0.9%). This growth will have important economic development implications for the municipality, including the need to provide a significant number of new residential dwellings and a requirement for greater job creation, as well as expanding and improving the provision of infrastructure and services.

GOULBURN VALLEY HARNESS AND GREYHOUND RACING PRECINCT FEASIBILITY STUDY AND MASTERPLAN DRAFT REPORT

2.3.2. TOURISM DEVELOPMENT PLANS

GOULBURN RIVER VALLEY TOURISM DEVELOPMENT PLAN (2011-2016)

A tourism development strategy for Mitchell, Strathbogie, Greater Shepparton and Murrindindi Shires

The Goulburn River Valley Tourism Development Plan (2011-2016) identifies existing equine facilities and services as well as equine tourism opportunities in the region.

The region is home to providers of specialist services, such as the Equine Hospital in Shepparton, and two post-secondary education institutions offer specialist equine-related courses in the region - The National Centre for Equine Education at Goulburn Ovens Institute of TAFE (GOTAFE) and Northern Metropolitan Institute of TAFE.

This development plan identifies a number of equine tourism opportunities, and they include:

- Continue to develop the Equine industry: Equine festival, special race meetings, special tickets and passes, Horse parade, a festival dinner.
- Equine tourism packages: Food, wine and horse stud visits combined with accommodation, bus trips to view equine activities.
- Support the development of 'horse-friendly' accommodation: Equine symposium.
- Establish communication linkages with appropriate equine organisation.
- Develop an equine regional calendar of events.
- Develop on-farm viewing platforms.
- Attract new investment in accommodation to the region.
- Undertake a rural tourism planning review, to identify rural precincts which could be rezoned to support rural tourism development.

GOULBURN RIVER VALLEY DESTINATION MANAGEMENT PLAN (2013)

The Goulburn River Valley Destination Management Plan (DMP) was prepared on behalf of Goulburn River Valley Tourism (GRVT), to provide a strategic approach to growing tourism in the Goulburn River Valley (GRV) region; aligning with key visitor needs and building on the GRV region's existing strengths.

All four Local Government municipalities within the Goulburn River Valley Tourism Region (Greeter Shepperton, Strathbogie, Mitchell and Murrindindi) are supportive of the equine industry and support the development of linkages with the tourism industry.

The DMP identifies a number of priority tourism projects that will look to strengthen destinations within the Goulburn River Valley Region.

In particular the Goulburn Valley Equine Precinct is identified with the need to investigate the option to redevelop the Goulburn River Equine and Greyhound Precinct to position Shepparton and the Goulburn River Valley as a premier destination for racing, breeding, and equine education.

Other key opportunities for Shepparton which should be considered are:

- Shepparton Events Program: Identify event locations and engage with potential event organisers and operators. Secure access and use of events sites and promote cooperation between events operators and relevant Council Departments. Promote and market events regionally to target segments as part of the formal events calendar.
- Goulburn Valley Harness and Greyhound Racing Precinct: Support the undertaking of a masterplan and feasibility study in order to guide the future development of the Goulburn Valley Equine and Greyhound Precinct. This work will provide the framework for decision making and a platform for further detailed planning, design, funding and implementation.
- Investigate Farm Gate Opportunities (Accommodation, Produce, and Retail): Identify farm gate businesses with the potential for tourism product. Provide business support and notify businesses of changes to the Farming Zone, and the potential impact on tourism opportunities.





3. Profile of the Harness and Greyhound Sector

3.1. INTRODUCTION

This section provides a profile of Victoria's greyhound and harness racing industries. Key statistics include number of existing greyhound racing clubs and tracks, number of race meetings and attendees.

This section draws on information provided to Urban Enterprise from both sectors including annual reports and financial data.

KEY FINDINGS

- There are 13 greyhound racing clubs in Victoria, with Shepparton the only club
 in the north east of the State. This ensures that Shepparton has a large
 catchment for races which includes north east Victoria, the Murray Region and
 southern NSW.
- In 2013, Greyhound Racing Victoria held a total of 937 race meetings with an 11.3% increase in attendance from the previous year.
- There are 39 harness racing clubs across Victoria and in 2013, Harness Racing Victoria heid 452 race meetings.
- Both the greyhound and harness racing industries have reported strong income growth over the past five years. In the case of the Harness Racing, much of this growth can be attributed to the introduction of Tabcorp Park and is non-racing entertainment, tourism and hospitality functions.
- Greyhound Racing Victoria has had strong growth in revenue on the back of a greater share of income from TABCORP and increased wagering as a result of more race meets.
- Industry trends highlight that the opportunity for the Goulburn Valley Harness and Greyhound Racing Precinct is to grow visitation through events, and greeter entertainment during race nights. Tabcorp Park provides a good example of how multiple strong revenue streams can be leveraged from Harness Racing facilities in addition to wagering.

3.2. VICTORIAN GREYHOUND RACING INDUSTRY

3.2.1. PROFILE OF VICTORIA'S GREYHOUND INDUSTRY

There are 71 Greyhound Racing Clubs in Australia, of those, 13 are operating in Victoria. According to Greyhounds Australia there were approximately 933 race meetings in Victoria during 2011, with 10,607 races.

2013 witnessed a strong year for the greyhound racing industry in Victoria. There were five year high's for income, race meetings and attendance. Refer to Table 3 for a comprehensive list of Greyhound Racing Victoria's key industry statistics for 2013.

VICTORIAN RACING CLUBS

There are 13 Greyhound Racing Clubs currently operating in Victoria, Sandown being the premier racing club in the state hosting two race meetings per week. Shepparton has the potential to become a premier greyhound racing track as it too hosts 104 race meeting per annum. Clubs include:

- Bendigo;
- Geelong;
- Meadows;
- Shepparton;
- Warrnambool;
- Ballarat;
- Healesville;

Traralgon;

- Cranbourne;
- Horsham;
- Sandown; and
- Warragul.

Figure 5 shows the distribution of Greyhound Racing Clubs in Victoria, highlighting that Shepparton is the only club in the north east of the state.

FIGURE 5 EXISTING GREYHOUND RACING CLUBS - VIC



URBAN ENTERPRISE PTY LTD



TABLE 3 KEY INDUSTRY STATISTICS - GREYHOUND RACING VICTORIA 2013

CL08	MEETINGS	ATTENDANCE
Meadows	104	32.018
Sandown	105	35,943
Total Metro	200	67,961
Ballaret	67	9.010
Bendigo	97	10,337
Cranbourne	53	10,620
Geelang	103	10,459
Heolesville	56	6,859
Horsham	49	5.319
Sale	58	28,330
Shepparton	100	8,877
Traralgon	54	5,573
Warragul	98	12,749
Warmambool	59	11,696
Total Country	728	119,829
Total	937	187,790

3.2.2. INDUSTRY TRENDS

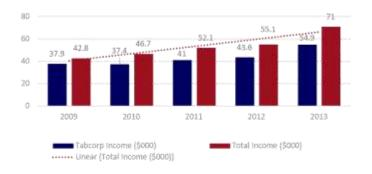
Figure 6 provides an overview of the Greyhound industry performance in Victoria. Income has grown significantly for Greyhound Recing Victoria due to:

- An overall increase in funding from the new wagering licence with Tabcorp that was also assisted by overall wagering revenues performing above budget;
- The Victorian Racing Industry obtained the benefit of a new joint venture with Tabcorp called 'Premium Gateway International' that provided GRV with an additional \$0.5 million in income and given the relevance of international wagering is likely to be an important source of income to GRV;
- Racefields income increased by \$4.1 million (43.1 per cent increase).

The greyhound industry is in a strong position, and Shepparton has been a strong regional performer. The growth of Shepparton is observed through increases in race races days and wagering as a result.

Shepparton, being the only GRV track in Victoria's north east highlights the strong growth potential of Shepparton Greyhound Racing Club to grow.

FIGURE 6 TRENDS IN INDUSTRY REVENUE/INCOME (GRV)



Source: Greyhound Racing Victoria Annual Report

GOULBURN VALLEY HARNESS AND GREYHOUND RACING PRECINCT FEASIBILITY STUDY AND MASTERPLAN
DRAFT REPORT

3.2.3. FUTURE OBJECTIVES

The Greyhound Racing Victoria Strategic Plan identifies the following areas of focus for developing the industry:

- Greyhound welfare excellence;
- Racing operations excellence;
- Membership experience excellence;
- Club enablement excellence;
- Wagering operations excellence;
- People and culture excellence;
- Technology, systems and processes excellence; and
- Brand, reputation and stakeholder engagement excellence.





3.3. VICTORIAN HARNESS RACING INDUSTRY

3.3.1. PROFILE OF VICTORIA'S HARNESS RACING INDUSTRY

There are 117 Harness Recing Clubs in Australia, operating at 97 race tracks. Of those, 39 are located in Victoria. There are approximately 500 harness race meetings in Victoria alone, with 4.006 races and 3,303 club members.

In 2013, Harness Racing Victoria held 452 race meetings (TAB), with 3,814 races involving 4,099 horses.

FIGURE 7 EXISTING HARNESS RACING CLUBS



HARNESS RACING CLUBS - VIC

There are 39 harness racing clubs currently operating in Victoria. The majority of harness racing clubs in Victoria are found in a cluster throughout the Murray region, High Country and the Goulburn River Valley region. The Goulburn Valley Harness and Greyhound Racing Precinct's proximity to surrounding harness racing clubs suggests that it has the potential to attract visitors to the precinct for equine related events, and as a result has the opportunity to become a premier equine destination in the region. Harness racing Clubs in Victoria include:

- Ararat;
- Cobram;
- Kilmore:
- Nyah;
- Terang:
- Bacchus Marsh;
- Echuca;
- Kyabram;
- Ouyen;
- Wangaratta;
- Ballarat;
- Elmore:
- Kyneton;
- Robinvale;
- Warragul;
- Bendigo;
- Geelong:
- Cranbourne;
- Donald
- Wedderburn

- Boort;
- Hamilton;
- Mildura:
- St Arnaud;
- Yarrambat;
- Charlton;
- Horsham;
- Mooroopna;
- Stawell;
- Melton;
- Sebastian;
- Warmambool;
- Birchip;
- Gunbower;
- Maryborough;
- Shepparton;
- Yarra Vall
- Benalla;
- Swan Hill

COULBURN VALLEY HARNESS AND GREYHOUND RACING PRECINCT FEASIBILITY STUDY AND MASTERPLAN DRAFT REPORT

TABLE 4 KEY INDUSTRY STATISTICS - 2013

	2013	
Race Meetings	452	
Races	3,814	
Horses Raced	4,099	
Trainers	1,300	
Stablehands	1,271	
Foals	2,359	

Harness Racing Victoria - Annual Report (2013).

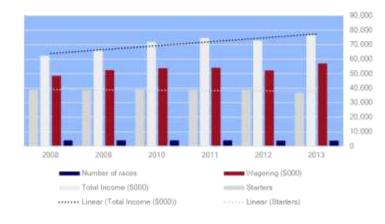
3.3.2. INDUSTRY TRENDS

Figure 8 shows trends in key statistics including number of harness races, revenue from wagering, race staters and total income for Harness Racing Victoria. The data shows that the number of races and number of starters has decreased over the past 5 years, whilst the total income has increased. Interestingly wagering has increased slightly, however much of the income growth for Harness Racing Victoria has been from non-wagering sources.

Revenue from Tabcorp Park has significantly improved the income for Harness Racing Victoria through the multiple revenue streams on offer which relate to entertainment and hospitality uses.

The trends in the harness industry highlight that there is likely to be limited growth in the number of starters and races held at Shepparton, however there is apportunity to strengthen other revenue streams for the precinct such as through growing events and strengthening visitation to existing races.

FIGURE 8 TRENDS IN KEY STATISTICS (HRV)



Source: Harnese Racing Victoria Annual Report 2013

URBAN ENTERPRISE PTY LTD



3.3.3. FUTURE OBJECTIVES

The following is a summary of the objectives which have set the future direction of the Victorian harness racing industry. These objectives and strategic initiatives can be adopted by the Shepparton Harness Racing Club and will strengthen its position as a premier harness racing destination in Victoria.

The desired outcomes are identified as follows:

- Create more industry events;
- Reduce barriers into entering the Harness Racing Industry;
- Improve community perception of the Harness Racing Industry; and
- Re-brand and Re-position Harness Racing as a sport of the future.
- Increased attendance;
- Increased economic benefits;
- Increased numbers of people involved in the industry as participants and spectators;
- Targeted education to attract and retain young people;
- Increased awareness of the industry, particularly at a local level;
- Improved racing stock;
- Improved breeding stock;
- Increased distributions of prize money;
- Significantly improved facilities;
- More young people to become a part of the industry; and
- Recognition of harness industry as a primary industry.

Some key strategic directions have been outlined and are summarised as follows:

- Develop a united and cohesive Goulburn Valley Herness industry through building enduring relationships with breeders, trainers, owners, administrators, clubs and allied professionals.
- Increase the profitability, profile and sustainability of the industry by developing mutually beneficial strategic partnerships and alliances.
- Develop quality facilities to feed future needs and encourage increased participation.
- Drive positive policy change by effectively representing the Goulburn Valley Harness Recing Industry.

GOULBURN VALLEY HARNESS AND GREYHOUND RACING PRECINCT FEASIBILITY STUDY AND MASTERPLAN DRAFT REPORT

4. EXISTING CONDITIONS: CLUB FACILITIES AND OPERATIONS

4.1. INTRODUCTION

This section provides an overview of the existing conditions in relation to club facilities and operations.

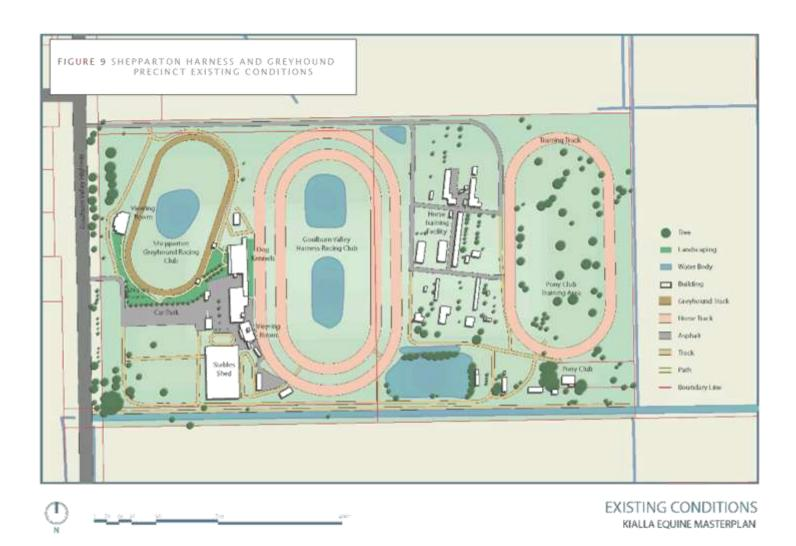
The existing conditions analysis is based on discussions with club members and a site visit of the precinct. Figure 9 shows the existing conditions for the Shepparton Greyhound and Harness Racing Precinct.

KEY FINDINGS

- The Harness and Greyhound Racing Precinct is largely built out across the site, with little room for broad scale expansion. The Greyhound Racing Club occupies the front of the site, with the Harness and Porty Clubs situated at the reer.
- There is opportunity for infill expansion of facilities and the layout of the training area does not use space efficiently.
- The precinct is home to excellent function room facilities including the Greyhound Racing Club's function room which accommodates 200 seated patrons, and the Harness Racing Club's AH Rathjen Dining room and the Winning Post Complex with capacity for 400 and 250 seated guests respectively.
- The Harness and Greyhound facilities are largely in good order as a result of recent grant funding for both facilities.
- The racing tracks and ancillary facilities are located on crown land and is leased to the Shepparton Hamess and Greyhound Racing Clubs management committee.
- The percel of land utilised for training and stabling is owned by the harness racing club.
- Shepperton Pony Club lease the land utilised for their clubroom facilities from Greater Shepperton City Council.







34 COULBURN VALLEY HARNESS AND GREYHOUND RACING PRECINCT FEASIBILITY STUDY AND MASTERIAN DRAFT REPORT

4.2. SHEPPARTON GREYHOUND RACING CLUB

The Shepparton Greyhound Racing Club relocated to this precinct (Goulburn Valley Highway, Kialla) in 2005 after previously occupying the Shepparton Showgrounds.

Shepparton Greyhound Club is located on the left of the entrance to the precinct and is comprised of a greyhound racing track, club room/dining area and viewing deck. Directly behind the greyhound racing track are the holding yards, kennels and the office and administration building.

4.2.1. OVERVIEW OF USE AND ACTIVITIES

The Shepparton Greyhound Racing Club host a race meeting every Monday and Thursday throughout the year. During a race meeting, the dining room and viewing area are occupied by attendee's and club members.

4.2.2. JOBS

The Shepparton Greyhound Racing Club is made up of a committee and management team. The manager is aided by two full-time office and administration employees. During race meetings, additional staff are required for catering, bar and TAB duties.

4.2.3. OVERVIEW OF FACILITIES

GREYHOUND RACE TRACK

The sand based track upholds a high industry standard for racing and offers trainers three separate distances for racing. The club has consistently increased the amount of race meetings it hosts, reaching its highest number of meetings in 2013 with 100. The Club is scheduled to hold race meetings every Monday and Thursday night throughout the year.

The track has some landscaping around the winning post as it is the focal point for the viewer. Apart from the water storage darn in the centre of the track, which is utilised for watering the track, the areas surrounding the track are baron and un-vegetated.

DINING ROOM/VIEWING AREA

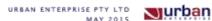
The function area incorporates an enclosed dining room, bar and TAB facilities that overlook the home straight. This function area often hosts corporate and social events as the dining room can seat up to 200 quests. Events range from corporate functions to weddings and parties. The Club hosts approximately 20-25 corporate/social events per year.

OFFICE ADMINISTRATION

The office administration buildings are located at the rear end of the greyhound racing track and adjoins the harness racing club dining room and viewing areas. The full time office staff are based in this building.

KENNELS/HOLDING AREAS

The kennels, swabbing station, veterinary and stewards room are in the same building as the office administration and are adjoining the harness racing dining room/function and viewing area. The greyhounds are kept in the kennels until the lead up to their race. From there, they are taken out to the holding areas until moments prior to the race. The holding areas are directly behind the track in front of the office administration building.





4.3. SHEPPARTON HARNESS RACING CLUB

The Shepparton Harness Racing Club is located in the centre of the Goulburn Valley Harness and Greyhound Racing Precinct. The Club incorporates a harness racing track, dual dining rooms, viewing grandstand, café, and big shed for stabling, administration office, commentary and corporate box. At the rear of the racing track there are training facilities which include a training track and stables.

Geographically the club is centrally located to the racing and breeding industries and since 2004 the industry, State Government and Greater Shepparton City Council have invested \$5 million to significantly upgrade the racing track, construct a new dining complex and develop an undercover stable complex. The Shepparton Club now boasts facilities more than comparable to any other provincial club and enjoys above state average performance in terms of racing entries and patron attendance.

4.3.1. OVERVIEW OF USE AND ACTIVITIES

The Shepparton Harness Racing Club hosts approximately 40 race meetings, predominantly at night. Of those race meetings, 30 are conducted for the Shepparton Racing Club and the remaining ten are held on behalf of a combination of Wangaratta, Kyabram and Mooroopna Harness Racing Clubs. The Club also conducts approximately 52 trial sessions and a further 20-25 social events, seminars and trade functions. Social events and functions are generally hosted in the dining rooms and the trade functions in the stabling complex (big shed).

The Shepparton Harness Racing Club can cater for corporate and social events and can host a number of different exhibitions.

The Shepparton Harness Racing Club has a total of 140 members and the attendances to a race meeting varies between 200-600 people.

4.3.2, JOBS

The Shepparton Harness Racing Club employs a racing and operations manager as well as an events and catering manager. There are a total of 4 full time equivalent staff employed by the club including maintenance and administration staff.

During a race meeting, the club employs an additional 13-25 staff depending on the scale and nature of the event. These staff members are employed for catering, bar and TAB duties.

4.3.3. OVERVIEW OF FACILITIES

SHEPPARTON RACE TRACK

The 1000 metre track is surfaced with granitic sand with a 200 metre straight and 100 metre turns. Races are run over 1609, 1690, 2190, 2690 & 3190 metre with 7 horses off the front for both mobile and standing starts and maximum field sizes of 12 for mobile and 11 in standing start events.

DINING ROOMS/VIEWING STAND

The Shepparton Harness Racing club have two dining rooms: The AH Rathjen Dining room and the Winning Post Complex. The Winning Post Complex overlooks the home straight and includes a boutique bar, bistro and TAB facilities. The Complex can cater for social and corporate events with up to 250 guests.

The AH Rathjen Dining Room is located below the Winning Post Complex and can host large events and exhibitions with up to 400 guests. It has a boutique bar, dance floor and fully equipped kitchen, however it does not have views of the track.

STABLING COMPLEX (BIG SHED)

The Stabling Shed is a purpose built complex. The shed was constructed to stable the horses prior to and post racing. This shed is an adequate facility which also has a washing and swabbing station. The stable shed also has the ability to host non race day trade events. Due to its magnitude, the stable shed can host an array of exhibitions and events, such as dairy week.

GOULBURN VALLEY HARNESS AND GREYHOUND RACING PRECINCT FEASIBILITY STUDY AND MASTERPLAN
DRAFT REPORT

HARNESS COMPLEX

A feature of the Shepparton Harness Complex is the wide open spaces that also attracts a number of uses. The significant grassed areas of the complex host a variety of users including dog shows, camp overs, rallies and trade displays.

TRAINING FACILITIES

Training facilities are located behind the Shepparton harness racing track. These facilities include: a training track, stables, clubhouses and storage huts. These facilities are used predominately by the Shepparton Harness Racing Club and their associated trainers.

CORPORATE/COMMENTARY BOX

The Cormican Corporate Box is perched above the track and slightly south of the winning post. The elevated Corporate Box is fitted with televisions and bar facilities. With a capacity of 15-20 people the corporate box is an ideal facility to entertain. The level below the corporate facility is the commentary box in which the broadcasters call each race.

4.4. SHEPPARTON PONY CLUB

The Shepparton Pony Club is situated at the south east of the corner of the Shepparton Harness and Greyhound Racing Precinct. The club occupies a small space, which consists of stables, a clubhouse and shared use of the harness training track.

The Shepparton Pony Club has approximately 60 members and holds its club rallies at the first Sunday of every month.

The Pony Club utilises the space within the Harness training track for its rallies, training and events.

4.5. SHARED FACILITIES

There are a number of facilities that are shared between the three clubs occupying the precinct.

CAR PARK

The car park is shared between the Greyhound Racing Club and the Shepparton Harness Racing Club. This is a non-issue for the majority of the racing calendar, however, there are irregular occurrences whereby a greyhound race meeting and a harness race meeting overlap. During these times, the car park does not have the capacity to accommodate the excess number of vehicles and is forced to spill over into the communal grass area surrounding the car park. In addition, it results in vehicle congestion issues within the car park and also on to the Goulburn Valley Highway.

TRAINING TRACK

A use conflict exists between the Shepparton Pony Club and the Harness Racing Club. There is a lack of adequate space to accommodate the Pony Club. The Pony Club does not have a cross country track and often experiences scheduling issues with the harness racing club.

WATER

The water dam at the south of the precinct is the major water catchment. The dam pumps water into smaller dams located inside the harness racing track and the greyhound racing track. The water from the dams are used to water the tracks and landscape gardens. There is currently an adequate supply of water to satisfy both clubs.



4.6. PROPERTY OWNERSHIP

Figure 10 shows the property ownership and land parcels for the Goulburn Valley Harness and Greyhound Racing Precinct and includes the entirety of the Special Use Zone 4.

The crown land consists of all major racing operations including the harness and greyhound racing track, stabling complex, dining and function facilities, car park, kennels and administration buildings. This land is leased to a committee of management for the Shepparton Harness and Greyhound Racing Clubs.

The parcel of land owned by the Shepparton Harness Racing Club includes the training facilities (stables and track) as well as a clubhouse and storage huts.

The small parcel of land owned by the City of Greater Shepparton is leased to the Shepparton Pony Club. The parcel is only large enough for a clubhouse for the Pony Club.

A number of easements exist on the boundary of the precinct. A gas and electricity easement exists on the northern, eastern and south western boundary. There is also an easement on the water channel, on the southern boundary of the precinct. This is an easement to State Rivers Victoria and Water Supply Commission.

*PROPERTY OWNERSHIP - LAND PARCELS



5. Harness and Greyhound Precinct Business Growth Opportunities

5.1. INTRODUCTION

The market assessment for the precinct provides an indication of the ability to grow visitation and attendance to the precinct.

KEY FINDINGS

- Greater Shepparton is projected to grow substantially over the next 15-20 years with 23% projected growth between 2014 and 2031. This will provide growth in local market demand for function spaces, events and memberships for the clubs.
- Greater Shepparton is a key visitor node within the Goulburn River Valley
 Tourism Region, attracting 1.1 million visitors per annum. A large proportion
 of visitors to the Goulburn River Valley are visiting for special events or for
 business. This highlights the strength of business and non-business events
 markets for Shepparton.
- It is estimated that the Harriess and Greyhound Racing Precinct attracts around attracts around 65,000 visitors per annum, of which around 9,500 are estimated to be overnight visitors to Shepparton. Visitation to the precinct creates demand for food, beverage, accommodation and equine/greyhound services in Shepparton.
- There is opportunity for the equine precinct to grow visitation through attracting both more social and non-social events and through developing the entertainment offer on race nights.

5.2. POPULATION

The Greater Shepparton population is expected to increase significantly over the next 20 years, with the population projected to grow from 63,447 in 2014 to 77,675 in 2031. This represents around 22% growth over that period.

This has consequences for the opportunities within Investigation Area 1 such as increased demand for residential housing, increased demand for function spaces and accommodation and increased demand for equine related facilities.

TABLE 5 PROJECTED POPULATION - GREATER SHEPPARTON

Year	2011	2016	2021	2026	2031
Population	61,744	64,775	68,973	74,189	77,675

5.3. VISITATION TO GREATER SHEPPARTON

Greater Shepparton is part of the Goulburn River Valley Tourism Region. The region includes the municipalities of Greater Shepparton, Strathbogie, Murrindindi and Mitchell, as shown in the Figure below.

Table 6 shows that Greater Shepparton attracts around 1.1 million visitors per annum which equates to 36% of all visitors to the Goulburn River Valley Region.

FIGURE 9 GOULBURN RIVER VALLEY REGION

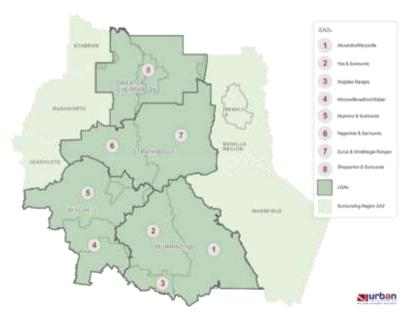


TABLE 6 VISITATION TO GREATER SHEPPARTON 2013

	Overnight Visitors	Daytrip Visitors	Total Visitors
Shepparton & Surrounds	545,795	634,000	1,179,795
Goulburn River Valley Region	1,311,218	1,971,000	3,282,218
	41%	32%	36%

Source: Goulburn River Valley Destination Management Plan.

46% of visitors to Greater Shepparton visit for holiday leisure purposes, 17% for visiting friends and relatives and 29% for business. Greater Shepparton has a higher proportion of visitors coming for other reasons than other Goulburn River Valley municipalities. This is largely due to the strong special event market in Greater Shepparton of which the Harness and Greyhound Racing Clubs contribute to.

TABLE 7 REASON FOR VISIT-OVERNIGHT VISITORS

SAZ	Holiday or leisure	Visiting triends and relatives	Business	Other
Shepparton & Surrounds	46%	37%	29%	7%

Source: Goulburn River Valley Dustination Management Plan, National Visitor Survey

GOULBURN VALLEY HARNESS AND GREYHOUND RACING PRECINCT FEASIBILITY STUDY AND MASTERPLAN DRAFT REPORT

5.4. VISITATION TO PRECINCT

5.4.1. SHEPPARTON HARNESS RACING CLUB

Visitors to the precinct come from far and wide, Figure 12 shows the location origin of Harness Race starters for 2013. This highlights the large catchment for the Harness Racing Track with starters coming from as far as Newcastle, NSW.

Based on the estimates above the Shepparton Harness Track attracts around 27,240 visitors per annum. Based on data provided by the Shepparton Harness Racing Club and Harness Racing Victoria, around 15% of visitors to the precinct are likely to require overnight accommodation in Shepparton. This means that the precinct is driving demand for around 4,000 overnight visitors to Shepparton.

The number of overnight visitors to Greater Shepparton may be increased through provision of equine specific accommodation, so trainers and owners can stay in proximity to their animals.

TABLE 8 VISITATION ESTIMATES

Calegory	Assumptions	Visitors
Race meets	40 race meets 10 races per meet 10 horses per meet 2 people per horse 200 additional spectators per meet 400 visitors X 40 meets	16,000
Trial sessions	52 trial sessions 10 trials per session 6 horses per trial 2 people per horse	6,240
Other Events	25 events Venue capacity AH Rathjen Dining Room 400 Winning Post Complex 250 Average no per event 200	5,000
Total		27,240



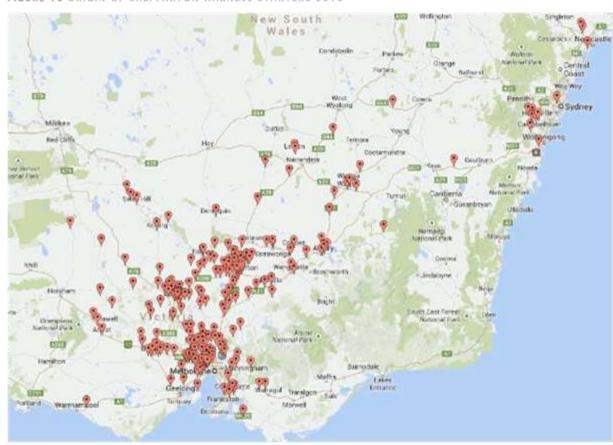


FIGURE 10 ORIGIN OF SHEPPARTON HARNESS STARTERS 2013

Source: Harness Victoria

5.4.2. SHEPPARTON GREYHOUND RACING CLUB

The Shepparton Greyhound Racing Club hosts 110 race meetings with a total attendance of 27,720 visitors. This equates to around 252 people per meet.

In addition the Greyhound Racing Club has an excellent dining and function room which can accommodate up to 200 seated quests. The function room attracts around 20 events per year, with an average of 130 people per event.

The Shepparton Greyhound Racing Club attracts around 36,560 visitors per year. Based on the previous assumption for the Harness Racing of 15% overnight visitors, the Greyhound Racing Club is estimated to attract 5,484 overnight visitors to Shepparton.

TABLE 9 RACES/EVENTS AND NUMBER OF VISITORS

Category	Assumptions	Visitors
Race meets	110 meetings per yeer 12 races per meeting 8 greyhounds per race 2 people per greyhound 16 x 12~ 192 Plus 60 guests 252 x 110	27,720
Trial Sessions	Approx. 60 greyhound handlers per session 2 sessions per week	6.240
Other Events	20 events 130 average attendance at events	2,600
Total		36,560

5.4.3. PONY CLUB

The Shepparton Pony Club has 60 members and has 12 club rallies per year at the Harness and Greyhound Racing Precinct.

It is estimated that around 80 people are in attendance on rally days. In total it is estimated that the Shepparton Pony Club attracts around 960 visitors annually.

5.4.4. SUMMARY OF VISITORS ATTRACTED TO THE PRECINCT

The Shepparton Harness and Greyhound Racing Precinct currently attracts around 65,000 visitors per annum, of which around 9,500 are estimated to be overnight visitors to Shepperton.

TABLE 10 NUMBER OF VISITORS TO PRECINCT

Facility	Number of Visitors to Precinct	Overnight Visitors to Shepparton
Harness Track	27.240	4,000
Greyhound Track	36,560	5,484
Pony Club	960	0
Total	64,760	9,484



5.5. OPPORTUNITIES TO INCREASE VISITATION TO THE PRECINCT

Without any further expansion on the precinct, there is opportunity to grow the number of visitors to the precinct through growing the events calendar. Key opportunities include:

- Local social events: There is additional capacity within the function rooms to cater for more social events. The venues are of good quality and can attract larger social events of up to 400 people.
- Business and special events: The large 400 seat capacity AH Rathjen Dining room
 has great potential to attract large event special events. There are very few facilities
 in Shepparton and the broader region which can accommodate this number of
 visitors.
- Shows and festivals: The precinct is designed to accommodate a large number of visitors and there is opportunity to grow the number of outdoor events;
- Special harness and greyhound nights: Tabcorp Park has grown its attendance through the development of themed race nights. There is opportunity for both the Greyhound and Hamess Tracks to explore themed nights.

In addition there is expected to be natural growth to the precinct based on population growth within the catchment area.

6. CASE STUDIES

6.1. INTRODUCTION

The following section highlights selected case studies of harness racing precincts and equine related rural residential/lifestyle farms. These case studies will inform the concepts and future land use options for the Shepparton investigation area.

KEY FINDINGS

- Tabcorp Park is a purpose built sporting and community hub. The development leverages off premier harness racing operations, whilst hosting a number of business and entertainment events and functions.
- Tabcorp Park's success can be attributed to a number of factors including a diverse mix of Harness racing operations, entertainment, functions and accommodation. This hub allows its users to experience a number of entertainment avenues.
- Brighton and Globe Derby Park contain generous residential allotments varying in size, generally 1-5 hectares. These land allotments are desired due to the proximity to equine related industries and recreation allowing residents to leverage off the regions equine related facilities and operations.
- Horse communities in the US are designed for equine recreation and provide a series of horse and nature trails with an abundance of public open space. Allotments are generally 1-3 hectares.
- The success of horse communities can be attributed to a number of factors which include social cohesion through the provision of community infrastructure and recreational space such as horse trails, parks and public open space.



6.2. HARNESS, THOROUGHBRED AND GREYHOUND PRECINCTS

6.2.1. DOWLING FOREST PRECINCT, BALLARAT

The Dowling Forest Precinct incorporates the Ballarat Thoroughbred Rececourse and the surrounding areas. Although the rececourse itself is Crown land, the land surrounding the rececourse was freehold Farming Zone land, which is ideal for horse trainers.

The development of this precinct was supported by local and state government, as well as the horse racing industry. A Dowling Forest Precinct Masterplan was prepared in 2011, which set aside the land surrounding the racecourse for horse trainers and equine enthusiast (hobby farms).

Planning controls were introduced via the Ballarat Planning Scheme which appropriately rezoned surrounding land to encourage activities and practices associated with the equine industry which is not fragmented by other uses such as non-equine activities (hobby farms). The purposes of any new controls are very important and should aim:

- To provide certainty and allow for future growth in terms of appropriate uses in close proximity to a major sporting venue;
- To encourage the continued growth of the racing industry at Dowling Forest;
- To improve access to the Dowling Forest Rececourse facilities which is safe and efficient by means of a suitably located "tunnel" under Midas Road and Kennedy's Road:
- To protect the interface of the racing industry with Miners Rest Township;
- To protect the environmental environs of Burrumbeet Creek;
- To set a minimum subdivision allotment size that satisfactorily addresses the needs
 of the equine industry whilst ensuring each lot is capable of retention of effluent
 discharge within the boundaries of the property; and
- To improve the overall traffic management of the precinct having regard to the purpose and use of the precinct.

The report recommended that the land identified within the precinct boundary be rezoned from Farming Zone to Rural Activity Zone or the Special Use Zone.

The Dowling Forest Precinct Masterplan was implemented through a planning scheme amendment and has implemented certain planning controls to ensure the future of the racing precinct and encourage equine related industries in the area.

6.2.2. TABCORP PARK MELTON

Tabcorp Park is located in Melton, 41 km west of Melbourne. Tabcorp Park is a unique sporting and community hub with a range of entertainment facilities operating seven days a week alongside a metropolitan harness racing track. The decision of Harness Racing Victoria to explore options for developing a major harness racing precinct came from the industry's five year strategic plan, developed in 2001. Melton was the ideal region for this development as it boasted the highest proportion of standardbreds in Victoria, identifying strong demand for this type of development in the region. In addition, Melton Shire recorded strong population growth, as well as providing attractive land that was required for a development of this size and scale.

Tabcorp Park is the premier harness racing facility in Victoria. Facilities include a 41 room four star hotel, function and conference rooms, bistro, sports bar, TAB and gaming room.

Tabcorp Park hosts harness race meets every Friday night and Thursday afternoon, as well as select Saturday nights and Sunday afternoons. Harness Racing Victoria have built a state-of-the-art 1040 metre track, which is the largest in Victoria. The track promotes fast, fair and competitive racing.

Tabcorp Park is designed to leverage off the Harness racing operations, however it is not the sole entertainment avenue in the precinct. The complex hosts an abundance of events and functions including weddings, parties, business conferencing as well as exhibitions and live music acts.

6.3. RURAL RESIDENTIAL/LIFESTYLE FARMS

The following case studies provide an insight into some rural residential/lifestyle farms throughout Australia. These areas are purpose built for its residents to utilise surrounding equine and equestrian related infrastructure and amenity, as well as having an abundance of open space for horse trails and recreation.

6.3.1. BRIGHTON TASMANIA

Brighton is located 27 km north of Hobart. Brighton racecourse, now known as Brighton Training Centre, is located north of the town centre, on Racecourse Rd and is utilised for training thoroughbred, trotting and pacing industry. The track has undergone some significant changes in the past 30 years, notably the addition of a chip wood track on the outer part of the course

The land surrounding the training facility, is typically characterised by small lifestyle farms, often containing a house, shed/stables and recreational open space. Some properties have set up show jumping obstacles and other horse friendly apparatus on their land.

The properties in Brighton have the luxury of being in close proximity to the horse training facility and the Pontville Park Equestrian and Recreation Facility, as well as an abundance of open space.

6.3.2. MAHAINS ESTATE - GLOBE DERBY PARK, SOUTH **AUSTRALIA**

Globe Derby Park Harness Racing Club is located 15 km north of Adelaide CBD and is considered the premier standard harness racing venue in South Australia. Race meetings are held every week on Saturdays and Mondays, as well as Friday nights throughout the winter months.

Similarly to Brighton/Pontville in Tasmania, Globe Derby Park is characterised by an even mix of medium density residential and rural residential/lifestyle farm developments. Globe Park Derby leverages off the harness racing clubs and surrounding equine related centres in the area. Globe Derby Park contains a number of areas that are medium density living, however there is vacant land to the west of Globe Derby Park harness racing track that has been subdivided into eight rural residential allotments and is known as Mahains Estate

Mahains Estate consist of eight 4,000 square metre allotments that are surrounded by equine related infrastructure, as well as park and wetlands. This estate is advertised as rural living in a metro area. Located 18 km from Adelaide CBD, it boasts an abundant amount of open space for horse riding, mountain biking and other outdoor adventure activities.

Mahains Estate has a particular focus on taking advantage of the equine amenity in the area. Nearby locations such as Betezy Park (Globe Derby Park Harness Racing Club), Globe Derby Equestrian Centre and Equus Horse and Pony Club and Public Riding Arena make it a prime destination for those seeking an equine lifestyle.

Allotments vary in size but are approximately 4,000 square metres and land prices are between \$180,000 and \$190,000.

6.3.3. HORSE/EQUESTRIAN COMMUNITIES CASE STUDIES

Horse or Equestrian Communities are planned and often gated developments in which residents can live with their horses on site and enjoy the pleasures of casual riding on a series of public horse trail networks. These communities have a number of equestrian related infrastructure and are becoming increasingly popular in rural areas of the United States as a result of a gradual decrease in horse traits and public equine facilities in semirural areas.

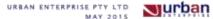
Horse/equestrian communities are often subdivided into 1-3 hectare allotments, and in addition to providing residents with equestrian related infrastructure, include a number of recreational facilities such as nature trails, picnic/recreation pavilions and parks.

6.3.4. KING OAKS, TEXAS

King Oaks is a horse/equestrian community that comprises a total land area of 380 hectares. This land is subdivided into 500 to 1,200 m2 lots. This development was planned for the adventure/equine lover. The development incorporates a number of horse trail networks, as well as picnic/recreation and fishing areas.

6.3.5. SEMINOLE WOODS, FLORIDA

Seminole Woods is a rural/lifestyle farm estate in Florida. Its land area is approximately 650 hectares and is subdivided into 2-3 hectare lots. The estate includes a lake which can be





utilised for water activities such as fishing, kayaking and canoeing, as well as a series of nature and horse trails.

6.3.6. CONCLUSION

Table 11 shows a matrix of the five rural residential/equine lifestyle farm case studies. These properties and estates highlight the successful attributes that are implemented for these types of estates to be sought after. These attributes include:

- Allotments need to be subdivided into a minimum of 3-4 hectares to provide sufficient land to incorporate stables/kennels, water storage, septic units and a small horse yard;
- A close proximity to equine related infrastructure such as training facilities, trails, veterinary clinics and stockfeed;
- A provision of nature and horse trail networks, as well as a sufficient amount of public open space; and
- Create a network of rural residential/lifestyle farms that are of similar function in order to increase the number of residents leveraging off equine facilities in the area and maximise their use. Locate residential development in locations appropriate to its intended use.

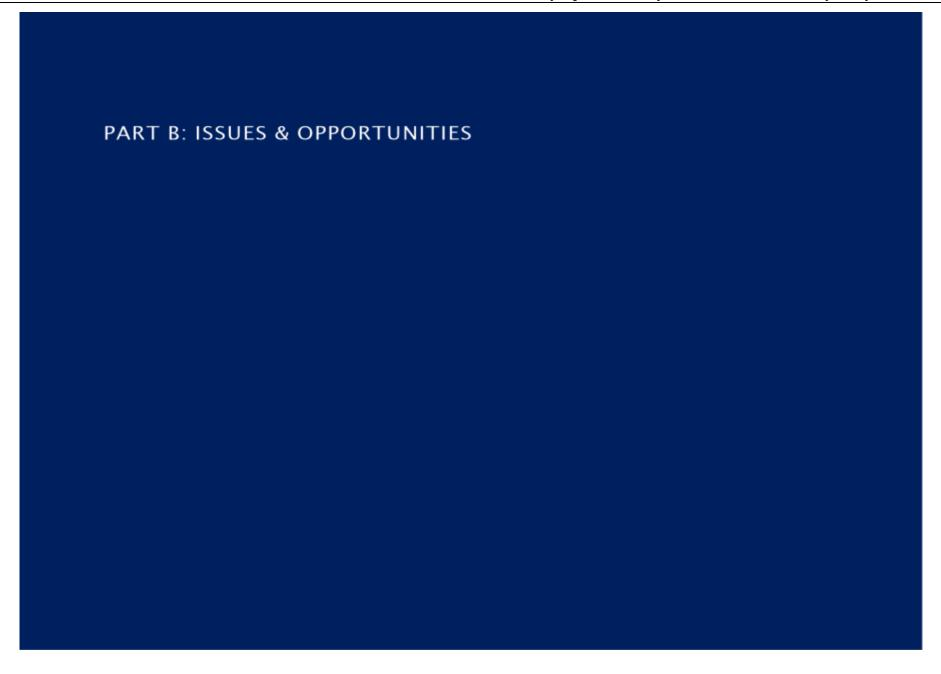
GOULBURN VALLEY HARNESS AND GREYHOUND RACING PRECINCT FEASIBILITY STUDY AND MASTERPLAN
DRAFT REPORT

TABLE 11 MATRIX OF RURAL RESIDENTIAL/EQUINE LIFESTYLE FARM CASE STUDIES

LOCATION	DESCRIPTION	LOT SIZE	EQUINE / COMMUNITY FACILITIES
Dowling Forest, Ballarat	Horse trainer, equine enthusiast, hobby farm precinct surrounding the Ballarat Racecourse. Leverages off the racing precinct operations to give rise to a state of the art horse training precinct.	Allotment size varies. Sorce areas have a minimum 4 ha lat size, other areas have a 10 ha minimum lot size. Zones vary between Farming Zone (achedule 1 & 2), Rural Residential and Special Use Zone.	Rural residential allutments incorporate day yards and stables Horse training facilities Ballarat Thoroughbred Racecourse Veterinary Recreation areas Horse related areas
Brighton, Tasmania	Flural residential/lifestyle forms situated around Brighton Training Centre	Very significantly per lot. Range from approximately 1-10 hectares	Brighton Training Track Pontville Park Equestrian and Recreation Centre
Globe Derby Park, South Australia	Rural residential lots surrounding Betezy Park (Globe Derby Harness Racing Club) in South Australia Mahains Estate is an estate purpose built to leverage off equine facilities in the area	A mix between medium density and rural residential. Existing lots range from 1-5 hectares. Mahains Estate has been subdivided into 4 hectare lots	Betezy Park (Globe Derby Harness Racing Club) Globe Derby Equestrian Centre Equus Horse and Pony Club and Public Riding Arena
King Oaks, Texas	Horse community located in Texas, USA, King Oaks is a gated community that is a total of 380 hectares	Residential lots range from 500-1,200 m ²	Horse and Nature Trail Network throughout the estate Recreational Lake for water Activities such as fishing, swimming, kayaking and canceing Picisic and recreation areas.
Seminole Woods, Florida	Horse community situated in Florida, USA. The estate is approximately 650 hectares.	Lot Sizes vary between 2 and 3 hoctares	Series of public horse and nature trails Recreational lake utilised for water activities such as fishing, swimming, kayaking and canoeing







7. PHYSICAL ISSUES AND OPPORTUNITIES

7.1.1. INTRODUCTION

The following provides a comprehensive analysis of the physical issues and opportunities that arose from the consultation workshops with stakeholders such as Shepparton Harness and Greyhound Racing Clubs, Shepparton equine clubs, referral authorities such as Vic Roads, Goulburn Valley Water, Goulburn Murray Water, Goulburn River Valley Tourism, as well as various landowners who are situated within or adjoining the investigation area.

- Figure 13 shows the key physical issues associated with the investigation area and harness and greyhound racing precinct;
- Figure 14 shows the potential physical opportunities that may be presented for the investigation area and harness and greyhound racing precinct; and
- Figure 15 shows the existing situation and conditions for the harness and greyhound racing precinct.

KEY FINDINGS

The key physical issues and opportunities to be considered when developing the precinct and investigation area are

- Only one entry point should be made to the precinct and investigation area from the Goulburn Valley Highway. A service road may be implemented to provide access to properties.
- Some land on the corner of the Goulburn Valley Highway and River Road will be required to allow for a sweeping bend and traffic changes in the long term to support large vehicle transport.
- Improved traffic management at all interactions surrounding the precinct will be required with further development of the investigation area;
- Large areas of the site are subject to flooding and development in these areas should be minimised.
- Due to the precinct's distance from water and sewerage treatment plants it is Goulburn Valley Water's preference that conventional residential development in the area be minimised, otherwise large and costly infrastructure improvements will be required.
- Channel water is provided to the precinct, which could be relocated underground
 as the demand for water in the area is not of a large agricultural scale. This means
 that a straight track could be built within the precinct in replacement of the existing
 channel, allowing the channel to be piped where required.
- There is potential for racing precinct to develop improved promotional and way finding signage.





7.2. INVESTIGATION AREA

7.2.1. ROADS

ENTRY POINT

The Goulburn Valley Highway is to have one entry point which will service the racing precinct as well as the potential commercial tenancies as discussed with Vic Roads. Currently the sole entrance to the Goulburn Valley Racing Precinct is located on Goulburn Valley Highway. During a race meeting for either the Harness or Greyhound Clubs, congestion becomes an issue on the Goulburn Valley Highway when vehicles are performing a right hand turn into the precinct. The traffic banks up and vehicles are forced to enter the emergency lane. This issue could be addressed by extending the turning lane into the precinct.

SWEEPING BEND

A potential long term requirement is to input a sweeping bend on the corner of Goulburn Valley Highway and River Road to improve the intersection and cater for increased traffic conditions. The sweeping bend would encroach on the North West corner of the precinct, therefore land would need to be acquired for this.

ACCESS POINTS

There is a need to minimise access points to the precinct on River Rd, as it is a highly used thoroughfare that absorbs high vehicle numbers travelling east west. Main access points to the precinct should be focused toward Archer Rd.

TRAFFIC

There will be a need to assess traffic conditions at the four intersect points around the perimeter of the precinct with further growth in use. Pending the outcome of analysis, there will be a requirement to treat each of the intersection points of the precinct.

FLOODING

The road bridge crossing over Seven Creeks on Mitchell Rd is subject to flooding, and as a result has flow on traffic affects for the surrounding roads.

7.2.2, SERVICING

RETICULATED WATER AND SEWERAGE

Reticulated water stops at River Rd and is pumped into the Hamess Racing Club. The same conditions apply for the sewerage line.

The water mains are most likely to continue further down the Goulburn Valley Highway with the subsequent residential development potentially occurring opposite the Shepparton racing precinct.

Capacity constraints exist in relation to the water mains and sewerage drains into this part of Shepparton. Significant medium density, standard lot development will require significant infrastructure upgrades. These infrastructure upgrade costs would fall on the developer.

If the precinct was to take the direction of rural residential/lifestyle farms, lots would need to be large enough to be able to self-contain water. If this can be achieved there may not be a requirement to extend reticulated water. However, allotments can be provided with raw irrigation water, notably from the channel.

Approximately 1000 m2 is required for septic disposal. This requirement needs to be considered when determining lot sizes, as they would need to be large enough to allow sufficient area for sewerage treatment on site.

A gas pipeline runs through the precinct and should be noted for future potential development, particularly with regard to communal uses.

CAPACITY

The investigation area is at the extremity of servicing due to its distance from the Shepparton sewerage treatment plant. The treatment plant is in North Shepparton, putting a strain on its capacity to service the investigation area.

7.2.3. WATER CHANNEL

A water channel runs from east to west through the precinct directly south of the racing precinct, and also runs from north to south on the western edge of the precinct. The channel

COULBURN VALLEY HARNESS AND GREYHOUND RACING PRECINCT FEASIBILITY STUDY AND MASTERPLAN
DRAFT REPORT

has the potential to be relocated underground and thus water can be piped into the precinct where required. This cost would fall on the developer as an infrastructure levy

The channels water supply gets cut off from May 15th to August 15th every year for servicing and maintenance. Water storage would need to be present within each residential allotment in order to access water supply during these months.

If constructing near the water channel, a 30m setback (10m if piped) is required. The setback has the potential to be changed if necessary and would be at the developer's discretion.

7.2.4. ENVIRONMENT

NATURAL VEGETATION

There would be an opportunity to maintain stands of trees throughout the precinct where present, notably on the banks for Seven Creeks.

There is also the potential to use vegetation buffers where required. These could act as barriers which would break up areas within the precinct as well as combatting unfavourable exposures such as noise, light and smells from the racing precinct

SEVEN CREEKS

A 60m setback is required for developing near/around Seven Creeks. Therefore there is potential to utilise the Seven Creeks area for recreation purposes such as an equine cross country course or other equine friendly uses.

OVERLAYS

A large proportion of the precinct is affected by a Flood Overlay (FO) and Land Subject to Inundation Overlay (LSIO). This will place development constraints in some areas of the site. Refer to figure 3 for a map of the current planning overlays.

Flood prone land areas could potentially be utilised for open space/recreation trails/horse tracks.

7.3. GREYHOUND AND EQUINE PRECINCT FACILITIES

7.3.1, EVENT FACILITIES

The Shepparton Harness Racing Club and the Shepparton Greyhound Racing Club both have good quality, large capacity function facilities. Function facilities are used for social and corporate events such as weddings and parties, as well as greyhound and harness purposes. There is a potential and capacity to expand the use of their facilities for an array of events. The Harness Racing Club and Greyhound Racing Club could stage multiple events at the one time and potentially brand/promote the two clubs together. I.e. the Shepparton Racing Precinct.

The Shepparton Harness Racing Club could use their stabling complex (big shed) to hold events/exhibitions/trade shows due to its size and capacity.

7.3.2. PRECINCT AMENITY

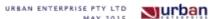
There is a potential for commercial amenity on the western face of the precinct, along the Goulburn Valley Highway. There is untapped space either side of the Greyhound Racing Club and car park that could be leased for commercial tenancy.

There is also a need to increase the signage and car parking capacity. The signage on the Goulburn Valley Highway is non-existent and the sign at the entrance to the precinct is small and confusing. Once you enter into the precinct, the layout is confusing and signage needs to be introduced to direct patrons.

Car parking is adequate for the majority of the race meetings for both racing clubs, however on the occasion that two club race meetings overlap, the car parking facilities cannot withstand the excess number of vehicles, and therefore spills over into the grassed areas. The car parking is a shared facility between the two clubs, and creates conflict at times. Therefore an opportunity exists to extend the car parking further.

7.3.3. RACING CLUB FACILITIES

The Shepparton Harness Racing Club expressed interest in developing a straight line track for training purposes. There would be a potential need to pipe a portion of the channel and take it underground to provide ample space for the track.

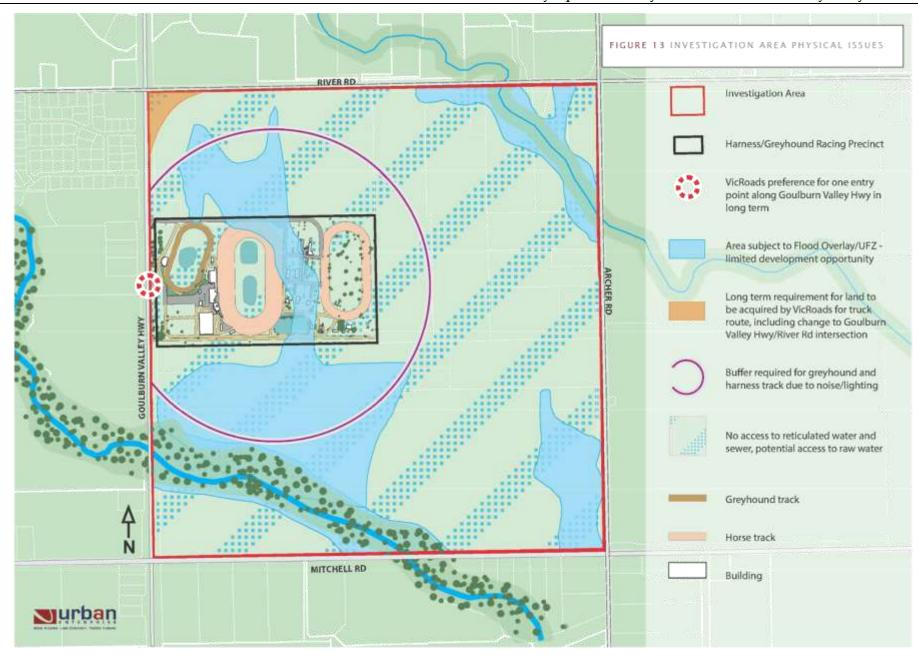




The unused land on the western face of the precinct, along the Goulburn Valley Highway has the potential to provide equine and greyhound friendly accommodation. This accommodation would require stables and kennels for owners and trainers to safely lock up their animals, as well as ample power outlets.

7.3.4. TRAINING TRACK AND FACILITIES

A use conflict exists between the Shepparton Pony Club and Shepparton Harness Racing Club. There is a lack of adequate space to accommodate the Pony Club on site. I.e. There is no cross country course and there are also scheduling conflicts.





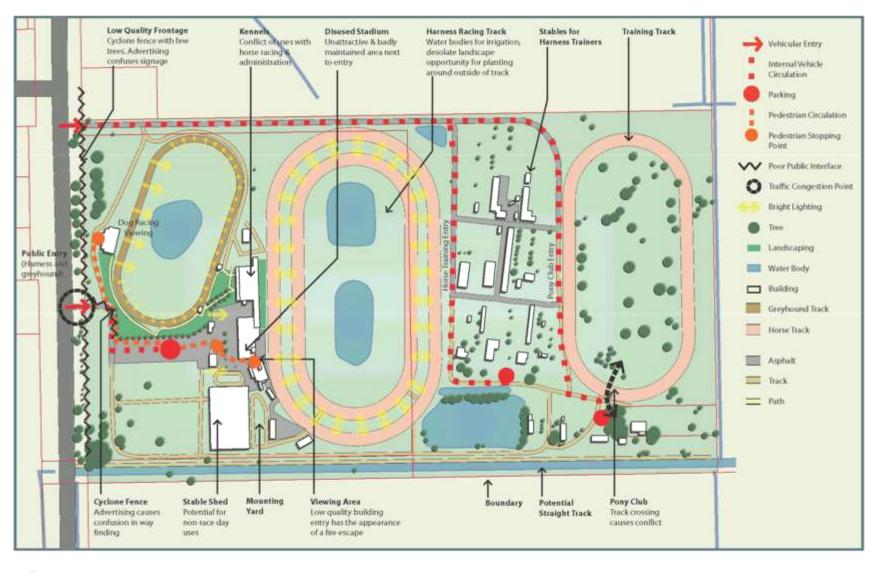




FIGURE 15 GREYHOUND AND HARNESS PRECINCT EXISTING CONDITIONS

8. FUTURE LAND USE ASSESSMENT AND RECOMMENDATIONS

8.1. INTRODUCTION

This section considers future land use apportunities that may be considered within the investigation area based on market information, consultation, workshops, planning policy and strategy, as well as physical constraints and opportunities. Land use options considered include:

- Standard lot residential;
- Low density residential;
- Rural living (equine);
- Equine recreation;
- Commercial and tourism uses (visitor accommodation & small tourism uses);
- Service centre;
- Village centre
- Equine/greyhound services.

Recommendations on land use are based on an assessment of demand and supply for the potential uses identified.

KEY FINDINGS

- The future land use opportunities of the investigation area include residential (low density and rural living), equine recreation, commercial, tourism and equine/greyhound services.
- There is strategic support for low density residential uses in the precinct, however
 it will be important that these do not adversely impact the existing Hamess and
 Greyhound Racing Precinct. If this were themed for equine purposes, it would
 build on the synergies with the current Greyhound and Harness Racing functions
 in the precinct.
- Strengthening the equine role of the precinct through land provided for equine recreational uses and commercial equine uses will provide greater market demand for equine themed low density residential uses. This will also assist in growing the precinct as the home of the equine industry.
- There is market support for visitor accommodation within Investigation Area 1, notably to leverage off visitation to the racing precinct and equine recreation uses.
- The precinct is best developed with a mix of the above uses in mind as they can
 complement each other. The key for the investigation area is to bring all of these
 uses together in a spatial way that complements the existing function of the area.
- In addition to equine related uses within the precinct a highway service centre leveraging from exposure to Shepperton's heavy vehicle route may also be considered.

8.2. RESIDENTIAL LAND

This section provides an overview of the residential housing market in Greater Shepparton. In particular, the current and future provision of residential land according to key council documents and demand through population projections.

The Greater Shepparton Housing Strategy 2011 identifies a number of growth opportunities for residential land to the north, south and east of Shepparton. The Housing Strategy allows for adequate land stocks for conventional and medium lot density (Residential 1 Zone) and Low Density Residential within the growth area of Shapparton to be delivered to 2031.

8.2.1. GROWTH CONTEXT

The Greater Shepparton population is expected to increase significantly over the next 20 years, with the population projected to grow from 63,447 in 2014 to 77,675 in 2031. This represents approximately 22% of growth over that period.

This has consequences for the opportunities within the investigation area such as increased demand for residential housing, increased demand for function spaces and accommodation and increased demand for equine related facilities.

The number of occupied private dwellings in Greater Shepparton are projected to steadily increase from 2011 to 2031. An estimated 7,700 additional occupied private dwellings are projected in Greater Shepparton.

TABLE 12 PROJECTED POPULATION - GREATER SHEPPARTON

Year	2011	2016	2021	2026	2031
Population	61,744	64,775	68,973	74,189	77,675

Victoria in Future, Population Projections

TABLE 13 PROJECTED DWELLINGS GREATER SHEPPARTON

Year	2011	2016	2021	2026	2031
Number of Occupied Private Dwellings	24,256	25,711	27,788	29,896	31,985

Victoria in Future, Deeding Projections

8.2.2. STANDARD LOT RESIDENTIAL

Greater Shepparton Housing Strategy (GSHS) shows that there is currently a total of approximately 5,000 ha of zoned residential land in Shepparton which consists of:

- 2,400 ha of GRZ and NRZ;
- 775 ha of LDRZ;
- 775 ha of TZ; and
- 1.000 ha of RLZ.

Of the total zoned residential land, it is estimated that a total of 605 ha is available for future residential development in greenfield locations. This land consists of large, contiguous tracts of undeveloped land which is currently zoned for residential development and includes 476 ha of GRZ land and 41 ha of combined LDRZ and TZ land.

The residential development targets in the Housing Strategy seek to provide for a variety of choice in terms of location and type of living setting while also contributing to appropriate growth management and enhancing the viability of Greater Shepparton's small towns.

The residential development targets have been informed by:

- The type, amount and proportion of existing residential zones;
- The existing average lot sizes in each residential zone type:
- A qualitative assessment of dwelling demand and housing market conditions;



- Our understanding of sustainable development and the need to conserve land and energy; and
- The need to achieve the strategic directions and objectives of the GSHS.

The residential targets in the Greater Shepparton Housing Strategy identify the proportion of dwellings that should be achieved in each zone type and the likely average lot size for residential development within each zone. Targets have been set for both infill development in established areas and Greenfield development in new areas.

The residential development targets for the GSHS are as follows:

- Infill Development accommodate at least 10 percent of the 9,100 dwellings (910 dwellings) in existing areas through infill and redevelopment at higher densities. New dwelling construction in these areas is highly encouraged by the GSHS and this target should be exceeded where possible.
- Greenfield Development -accommodate the remaining 8,190 dwellings in greenfield locations with:
- 60% as conventional living (GRZ);
- 20% as medium density housing (GRZ);
- 15% as low density living (LDRZ and TZ); and
- 5% as rural living (RLZ).

From a demand and supply perspective, there are adequate land reserves to accommodate conventional residential growth in the south of Shepparton with a number of areas already prioritised for conventional residential development to accommodate in advance of 15 years supply. Therefore there is no requirement for the investigation area to deliver additional medium/conventional density residential land to meet demand.

8.2.3. LOW DENSITY RESIDENTIAL AND RURAL LIVING RESIDENTIAL ALLOTMENTS

The Greater Shepparton Housing Strategy also considers low density residential uses:

"Low Density Residential and Rural Living development has been limited in Greater Shepparton in recent times. There is anecdotal evidence that the current minimum lot size of 8ha within the Rural Living Zone (RLZ) is inhibiting further development. Other explanations include the reluctance of landholders to subdivide land where there is a perception that there could be further development and rezoning opportunities for higher densities".

And;

"There is some potential for rural living and low density within the current growth boundaries of Shepparton, Mooroopna and Kialla, however the location of these developments should not inhibit the future growth of the urban area and encourage land banking or leapfrogging. One example is the Kialla Paceway precinct that will require careful planning to minimise land use conflicts between this facility and future residents".

The housing strategy above acknowledges the potential conflict of use between the Goulburn Valley Harness and Greyhound Racing Precinct (Kialla Paceway). Based on this and also the current restrictions on servicing the precinct, some form of rural living uses would be well suited to the precinct as:

- . It will allow for a buffer from the Goulburn Valley Harness and Greyhound activities;
- It may provide opportunities for equine and greyhound enthusiasts such as trainers to locate next to the facility; and
- It will provide for a diversity of uses to the south of Shepperton in line with the recommendations of the Shepparton Housing Strategy.

Discussions with horse owners from recreation equine clubs and trainers highlighted the need for allotments to be a minimum of 5000m² and up to 2.5 hectares to accommodate stabling and a small yard for horses. Case studies such as the Dowling Forrest Precinct Masterplan in Ballarat show that equine allotments between 4 and 10 hectares are ideal, with a minimum of 2 hectares to allow animal keeping infrastructure on the premises. There must also be sufficient land for essential infrastructure such as septic and water storage. Sites of this size would also be required for effective wastewater treatment.

Review of the panel report provided for the implementation of the Greater Shepparton Housing Strategy (Amendment C93) determines average and minimum lot sizes for the Low Density Residential Zone (LDRZ) and the Rural Living Zone (RLZ). Average lot sizes provided for Low Density Residential Zone is 2,000 - 8,000 m² and Rural Living Zone incorporates a lot size of 2 - 8 hectares.

For highest and best use, as well as allowing for potential horses on site with stables and day yards, the Rural Living Zone within Investigation Area 1 would be best suited to lot sizes of 1 - 2.5 hectares. For Low Density Residential Zone, optimal lot sizes will be approximately 2,000 - 4,000 m2. Consultation with local agents highlights that there is major demand for rural lifestyle and low density residential allotments in close proximity to Shepparton CBD and suggest that Kialla, and in particular Investigation Area 1 would be an ideal location. Agents suggest that the lot sizes mentioned above are fitting, as anything less would be competing with residential estates such as Kialla Lakes and Seven creeks Estate.

The Greater Shepparton Housing Strategy highlights the lack of diversity in the housing stock. in Greater Shepparton. The investigation area may provide opportunity to strengthen diversity in housing stock and provide choice for larger low density allotments and equine. focused rural living allotments. These allotments will be suitable for trainers to locate in close proximity to the paceway and equine recreational uses to locate in a horse friendly estate.

8.3. RECREATIONAL EQUINE GROUPS

Two clubs have shown interest in relocating to the area south of the Kialla Paceway within Investigation Area 1. The two clubs who are in support of co-locating are the Shepparton Pony Club and Goulburn Valley Equestrian Club.

Both clubs have a steady membership base, with Goulburn Valley Equestrian Club experiencing growth in recent years and expecting growth in the future.

The Shepparton Pony Club have a number of land and infrastructure requirements

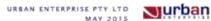
- 50 acres for a cross country course;
- 8 arenas approximately 60m x 80m;
- 200 car parking spaces with floats;
- Clubrooms; and
- 55 day yards approximately 10m2

In addition, Goulburn Valley Equestrian Club have the following land and infrastructure requirements:

- 3 all-weather surface arenas (one covered) approximately 80m x 40m each;
- Clubrooms with toilets/showers;
- Day yards:
- External power outlets, PA system and lights for arenas;
- Sufficient provision of car and float parking.

The total land requirements for both clubs is approximately 30 hectares, which includes circulation space.

With both clubs expecting significant growth in membership in the near future, an opportunity exists to create a regionally significant recreational equine precinct. This would not only benefit the Greater Shapparton community, but also grow tourism events through the provision of equins and other tourism events. Currently there is no cross country course in Shepparton and very few in Victoria and delivery of a high quality recreation equine precinct would provide significant opportunity to grow outdoor equine events.





8.4. COMMERCIAL AND TOURISM USES

There is opportunity for the precinct to consider commercial and tourism uses that may leverage from the Harness and Greyhound Racing activities. In particular, commercial uses may leverage from exposure along the Goulburn Valley Highway to passing trade. Specific commercial uses that may be suited to the precinct are highlighted below.

8.4.1. VISITOR ACCOMMODATION

The Harness and Greyhound events have a combined total of around 150 race meets per year with visitation to the precinct at around 65,000 per annum, which deliver around 10,000 overnight visitors to the precinct. Discussions with the clubs highlight there is potential for this to increase and that the Goulburn Valley Precinct could become one of the premier Harness and Greyhound precincts in Victoria. In addition to race meets that bring visitors from across Victoria and interstate, the precinct also accommodates an expanding number of events including special interest events such as automobile and trade shows, large family events and sporting events. A range of accommodation segments may be considered in the investigation area which appeal to different market need, including:

- Self-contained accommodation (farm stay/nature based tourism);
- Caravan park with potential equine holding infrastructure;
- 4 star motel/hotel accommodation; and
- B&B's

In addition, allowing for equine recreational uses in the investigation area will create additional demand for overnight accommodation, particularly if cross country and pony club events are held in the area. This will provide additional demand for group accommodation and camping sites.

If the Shepparton Pony Club and Goulburn Valley Equestrian Club co-locate to the area south of the Kialla Paceway, it will generate an abundance of events within the investigation area. Assuming the two recreation clubs host a combined 30 events annually, and attract more an additional 200 visitors from outside the region including competitors and their

friends and family per vent the precinct has the potential to attract 6000 visitors to the precinct, of which many will require overnight accommodation due to the duration of events.

Outlined in section 5.5.4, the Kialla Paceway experiences an estimated 64,760 visitors, with approximately 9,484 overnight visitors. The equine recreation clubs in the precinct are likely to increase this to say at least 15,000 overnight visitors due to their events schedule.

This level of overnight visitation to events in the precinct can support an estimated 35 rooms. However this could increase if the accommodation provided for a market broader than precinct uses (e.g. international markets, touring markets and business markets). There is scope for the accommodation type and capacity to increase over time as the Investigation Area develops through increase operations of the Kialla Paceway and Recreational Equine Groups.

The area south west of Seven Creeks is an ideal location for a major visitor accommodation offer, which can leverage off the harness and greyhound racing operations and potential recreational equine activities. The accommodation establishment should be of high quality design and be able to support key market gaps in tourist accommodation, as well as maximizing the exposure to the natural setting of the area. Consideration may be made to an integrated resort development which caters for a number of user groups, similar to the RACV Invertoch resort. This could service the touring market, group accommodation market and weekend escape market.

There is also an opportunity to provide a mid and budget market accommodation establishment in close proximity to Kialla Paceway that directly services the users of the Paceway, as well as recreational equine group users. For example, a caravan park which incorporates infrastructure to accommodate horses.

Refer to Appendix A for a comprehensive accommodation assessment.

COULBURN VALLEY HARNESS AND GREYHOUND RACING PRECINCT FEASIBILITY STUDY AND MASTERPLAN
DRAFT REPORT

8.4.2. SERVICE CENTRE - PETROL STATION

A service centre/petrol station within the investigation area is being considered due to exposure to Shepparton's heavy vehicle route along the Goulburn Valley Highway and River Road

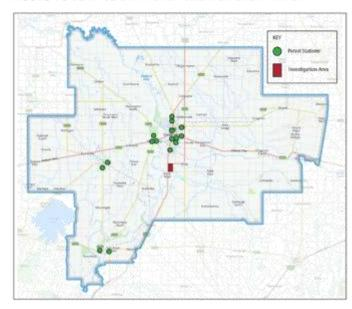
There are 16 petrol stations in Greater Shepparton; one located in Kialla, eight in Shepparton, three in Mooroopna, two in Tatura and two in Murchison.

The majority of petrol stations in Shepparton are located within the CBD, show in Figure 16. There is one petrol station in Kialla, and is located on the Goulburn Valley Highway.

TABLE 14 SERVICE STATIONS: GREATER SHEPPARTON

Service Station	Address	Distance from	Truck stop
United Petroleum	8010 Gouloum Valley Hwy, Kialla	4.5 km	No
Coles Express	\$30-\$32 Wyndham St. Shepparton	6.3 km	Ne
Mobil OII	105 Archer St. Shepperton	£4 km	Ne
Archer St Service Station	115 Archer St. Shepparton	8.5 km	No
Sofra's Service Senta	75 Benalla Rd, Shepparton	9.4 km	No
Caltex Shepparton	187 Wyndham St, Shepparton	7.0 km	No
Caltex New Dookie Rd	117-123 New Dookse Rd. Shapparton	11.6 km	Ne
Groves DR&HM	145 Numurkah Rd. Shepparton	10.3 km	No
Pat & Tina's Service Station	176 Numurkah Rd, Shapparton	10.5 km	No
BP Echaca Rd	Eshusa Rd. Mooroopna	9.2 km	No
Caftex, Mooreopsa	40 McLennan St. Mocroopna	8.2 km	No
BP, Mostoopna	105 McLennan St, Mooresopna	8.6 km	Ne
Fishers Fuel Tatina	180 Hogan St. Tatura	23.4 km	Ne
Independent Fuel Services	101 Ross St. Tatura	24.2 km	No
Shell Murchison East	4895 Goulburn Valley Hwy, Murchison	27.1 km	N=
Murchison Service Station	23 Stevenson St. Murchison	29.1 los	Ne

FIGURE 16 SERVICE STATIONS: GREATER SHEPPARTON





According to the Australian Valuation Property Classification Codes (AVPCC), the petrol station industry operates on a three-tiered market:

- Primary Tier (AVPCC 216) the primary category is divided into two sub categories;
- Super sites very large petrol stations or service centre truck stops usually located on freeways, major highways/arterials. These sites cater for large transports i.e. B-doubles and semi-trailers and frequently have fast food outlets available i.e. McDonalds, KFC, plated food and amenities.
- Primary sites large main road sites, generally with starter gate canopies, larger convenience stores and other uses, with Oil Company or larger independent branding.
- Secondary Tier (AVPCC 215) the secondary category is divided into two sub categories:
- Neighbourhood Sites smaller sites often with older improvements and limited facilities. Can include 7-Eleven sites.
- b. Shopping Centre Pads are driven by supermarket discount vouchers and are frequently located within shopping centre complexes or without prime exposure. While the Supermarket Pad sites have been separately categorised it should be noted that these sites may need to be further grouped into Primary Pad sites and Secondary Pad sites.
- Marginal older sites with limited facilities and old tanks. Primarily utilised as auto service/workshops or similar. Value generally driven by underlying land value after deduction for demolition and remedial costs.

None of the petrol stations in Greater Shepparton have a purpose built truck stop and thus reflects a gap in service station amenity. There is an opportunity to locate a service station with truck facilities (primary Ser, supersite) within the investigation area, taking advantage of the frontage on Goulburn Valley Highway and River Road. This station would potentially pick-up truck traffic travelling east west, as well as north south. A large truck stop service centre would require approximately 3 hectares of land based on case studies of newly developed comparable centres.

8.4.3. EQUINE/GREYHOUND SERVICES

There may be opportunity to explore equine and greyhound related services in the precinct such as stockfeed, farriers, saddlery and equipment. This will be largely left to market demand, however there are clearly synergies between these uses and the market for the precinct.

The following Table and Figure show the numerous veterinaries and stock feed establishments in Greater Shepparton.

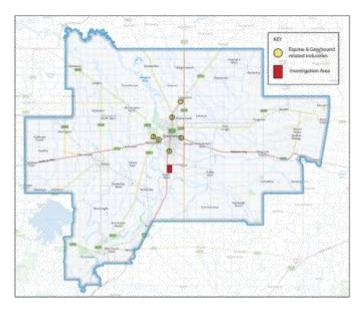
The proposed commercial space in the alternative concepts considered presents an opportunity to add to the Harness and Greyhound racing precincts operations. A veterinary and/or wholesale stock feed and supplies establishment would add to the equine/greyhound hub already present in the area.

TABLE 15 EQUINE AND GREYHOUND RELATED INDUSTRIES: GREATER SHEPPARTON

	Name	Address	Services
٠	Gaulburn Valley Equine Hospital	855 Goulburn Valley Hwy. Congupna	Lameress, radiagraphy, arthroscopy, schilgraphy, fracture repair, respiratory repair, reproduction and surgical services.
2	Shepparton Veterinary Clinic	2 Wanganu Rd. Shepparton	Pet care, healthcare, surgical and wellbeing services
•	Mosroopna Veterinary Clinic	21 Eshasa Rd. Mosmopha	Dogs. Cats. Brits. Poultry and exists pets. Breeders/Greyhound services, grooming, consultation, surgeries, vaccination 8 more chipping.
•	The Causeway Veterinary Clinic	10 MoLennan St. Mooroopna	Healthcare, surgical and well-being services.
5	Kialia Veterinary Clinic	7996 Goulburn Valley Hwy, Kielle	Pet care, healthcare, surgical and wellbeing services
•	PETStock Shapparton	210 Beneile Rd, Shepparton	Domestic pet food, supplies and equipment Casers for dogs, case, fish, reptiles, horses and shohers.
7	Tatura Vereninary Clinic	29 Ross St. Tatara	Equire & Livestock services

GOULBURN VALLEY HARNESS AND GREYHOUND RACING PRECINCT FEASIBILITY STUDY AND MASTERPLAN
DRAFT REPORT

FIGURE 17 EQUINE AND GREYHOUND RELATED INDUSTRIES: GREATER SHEPPARTON



8.4.4. RETAIL

SHOPPING PRECINCTS

Riverside Plaza is located approximately 4.5 km from the investigation area and is the closest shopping precinct to the investigation area and thus services the residents of Kialla, including new medium density residential developments (Kialla Lakes, Kialla Green and Seven Creeks Estate).

Riverside Plaza includes:

- Coles Supermarket;
- Target;
- Medical centre;
- Dental surgery:
- Pharmacy:
- Enteries:
- Butcher;
- Bakery; and
- Various clothing stores.

Riverside Plaza more than satisfies the current residents of Kialla and provides a good mix of amenity. If residential development continues to the south of Kialla, there will be a need for retail space.

Figure 18 shows the numerous medium density residential developments in Kialla. Kialla Green, Riverview Park Estate, Seven Creeks Estate and Kialla Lakes Estate are being delivered in stages and are experiencing strong take up rates.

Riverside Plaza is shown in Figure 18 and highlights its close proximity to these developments. Riverside Plaza is a large retail centre that services the Kialla area, in particular the growing number of residential estates. Due to the lack of water and sewerage infrastructure to the south of the investigation area, residential development is likely to continue north of the investigation area, as well as through the northern growth corridor. As a result, Riverside Plaza is more than serviceable for the current provision of residents in the area. Thus the proposed commercial space reserved in the investigation area will best





suit a service provider that leverages from the operations of the Harness and Greyhound racing clubs.

FIGURE 18 RESIDENTIAL DEVELOPMENT IN KIALLA



Base May Source: Googly Earth

DEMAND FOR RETAIL

Given the proximity of the precinct to Riverside Plaza, there will be no requirement for higher order retail within the precinct. Preliminary outcomes from the Greater Shepparton Commercial Land Use Study 2014/15 highlight that retail in the investigation area would not be suitable given the distance and isolation of the area from the existing retail core.

Some allowance may be made within the investigation area for retail that services the local catchment only such as a general store or food and beverage outlet. This could be included within a village centre concept within the precinct and have dual role of servicing visitors to the precinct and residents within the investigation area.

8.4.5. FARM GATE TOURISM

There is a potential opportunity to leverage off small scale agriculture in the precinct,

The Goulburn River Valley Destination Management Plan identifies an opportunity to investigate the potential for farm gate accommodation, produce and/or retail. This is recognised as a tourism opportunity for Shepperton as it could promote local business and tourism within the region. This use may be supported on rural residential allotments within the precinct.

8.5. SUMMARY OF LAND USES

The following table is a summary of the land requirements needed to satisfy the different land uses which have been identified for Investigation Area 1.

Low Density Residential will comprise approximately 50-60 hectares of land, primarily along Archer Road and is expected to yield between 250 and 300 allotments.

Rural Residential Living is concentrated to the area directly east of the Kialla paceway and extends to the north and south of the Investigation area. Rural Living will comprise an estimated 45-55 hectares of land yielding approximately 40-50 allotments, with 30-40 allotments being for rural equine residential and the remaining 10 allotments being a rural residential buffer between rural equine uses and low density residential uses.

Recreational Equine is identified for the land directly south of the Kialla Paceway and includes approximately 30 hectares of land. The two clubs who have shown interest in colocating here have specific land requirements, which are shown in Table 16.

Land for accommodation has been concentrated to the area south of Seven Creeks for a high quality accommodation offer and a tourist park facility to the north east of the Kialla Paceway to leverage off equine and greyhound operations. It is recommended that there be animal holding facilities on site. The caravan park would require around 12 hectares, whilst the integrated resort would require around 10-15 hectares as well as linkages with the natural setting along the Seven Creeks.

The North West corner of the precinct, in which the Goulburn valley Highway and River Road meet has been designated for a highway service centre (with truck stop) and a retarding basin to facilitate the development of the commercial land. It is assumed that 3 hectares will be utilised for the service station, and a further 2 hectares for the retarding basin.

TABLE 16 ESTIMATE OF LAND REQUIREMENTS PER LAND USE

Land Use	Lot Sizes	Estimated Number of Lots	Estimated Land Budget
Lose Density Residential	2,000 - 4,000 sqm	250-300	50-60 hectares
Rural Residential Living	10,000 Sgm	10	10 hectares
Rural Equine Living	10,000 - 25,000 sqm	30-40	35-45 hectares
Commercial Uses			
Highway Service Centre and Truck Stop	35,000 sigm	1	3.5 hectares
Accommodation			
Corawan Park	N/A	1	12 hectares
hitegrated Resort	N/A	1	10-15 hectares
Recognismal Equine Clubs		1	30 hectares
Shepparton Pany Club			
Cross Country course	20 hectares	1	20 hectares
Aresis	50m x 50m	B	4 hectares
car spaces with Roats	5m.x 5m	200	0.5 hectares
Day yurds	10 sqm each	55	0.055 hectares
Chartones	300 sgm	1	0.03 hectares
Goutburn Valley Equestrian Chili			
Arenas	BOm x 40m	3	0.1 hectares
Day yurth	10 sqm each	70	0.07 hectares
Cubroems	300 sqm	1	0.03 hectares
Retarding basin	2 hectares	1	2 hectares



9. MASTERPLAN

9.1. OVERVIEW

The masterplan has been designed to develop a strong integrated precinct which leverages off the existing equine and greyhound events and training role of the Kialla Paceway. Expansion of equine uses including a new purpose designed recreation equine area and rural equine residential will create a strong home for the equine sector uses in Greater Shepparton.

Commercial accommodation uses are proposed to leverage from visitation to the precinct, but will also meet accommodation gaps in the Greater Shepparton Region.

Low density residential uses will provide diversity in the dwelling stock for Shepparton, creating a high quality residential precinct.

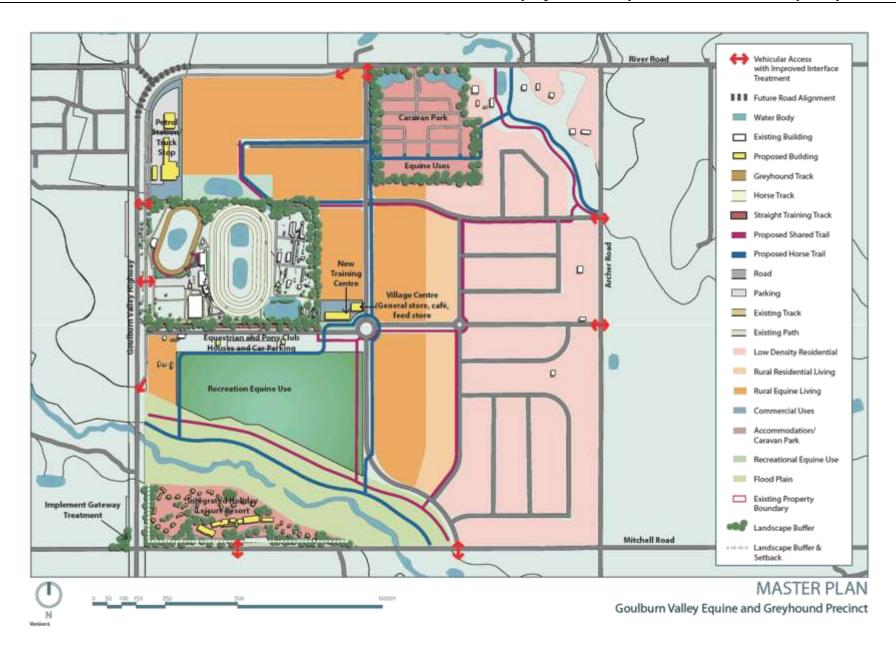
Key elements of the masterplan include:

- Expansion of recreational horse facilities will create stronger demand for rural lifestyle allotments. The recreation equine area will support purpose built facilities for the Shepparton Pony Club and Goulburn Valley Equestrian Club and provide opportunities to grow outdoor equine events.
- Relocation of training track into the centre of the harness racing track allows additional land for increased stabling and facilities for on-site trainers. This will also provide improved management of the training facilities by collocating training in one location.
- The large high quality accommodation establishment identified to the south of the
 precinct has the potential to capture overnight visitation from the harness and
 greyhound racing precinct and become a key piece of tourism infrastructure in the
 region, supporting a number of market segments. It is envisaged that this infrastructure
 may be staged overtime, aligned to a quality masterplan for the site.
- Commercial uses on the corner of River Road and the Goulburn Valley Highway can fill a market gap in the provision of large service centres which cater for heavy vehicles

and further allowance is provided for other large format uses that may service the transport industry such as a truck wash;

- The masterplan satisfies the Greater Shepparton Housing Strategy by providing a viable mix of low density residential and rural living residential allotments, without interrupting the operations form the Kialla Paceway;
- Rural equine residential uses provide opportunity for horse trainers and other recreational equine enthusiasts to locate in a strongly focused equine precinct with equine trails and links to equine training facilities;
- An internal trail network will support the equine residential properties and provide direct access to the Harness Racing area and recreational equine area;
- Rural living provides a buffer between equine residential uses and low density residential uses;
- A village centre next to a newly developed indoor equine training centre will be established to service residents and visitors to the precinct. It is envisaged that this would house a café/general store and feed store.
- Road entry points are minimised on Goulburn Valley Highway and River Road;
- A caravan park is identified along River Road to support the equine uses within the broader precinct including the harness racing track and recreation equine events. If the Caravan Park is not pursued the Low Density Residential Zone should be applied to this land.

Two versions of the masterplan are included on the following pages. Version two includes an indicative lot layout to demonstrate how the precinct may be delivered. This layout is likely to change with further detailed design during the implementation phase.





10. ECONOMIC IMPACT

10.1. INTRODUCTION

An economic impact assessment is provided below which identifies the estimated benefits of the proposed masterplan once fully developed.

The economic impact assessment provides an economic analysis of the following:

- Economic impact during construction phases. This estimates the economic impact from construction expenditure within the precinct and calculates direct and indirect output and jobs generated.
- Economic impact during operational phases. There are a number of facilities in the precinct which will drive ongoing economic benefit for Greater Shepparton. This includes a new training centre, events conducted within the equine recreational area, revenue generated from the integrated resort facility and caravan park. The below assessment analyses estimated output and jobs generated from these uses.

Urban Enterprise utilises input output modelling for Victoria to determine the flow on (indirect) benefits of expenditure and jobs.

KEY FINDINGS

The proposed masterplan for the Equine and Greyhound precinct will enable the following economic benefits to the Victorian economy.

- . \$287 million in output and 744 jobs during the construction phases of
- A minimum ongoing impact of \$12 million in output and 73 jobs.

The vast majority of these jobs will be within Greater Shepparton due to the large scale of Shepparton's construction industry and population base to support ongoing service sector jobs.

The angoing economic impact identified is conservative as it does not include angoing jobs generated from the proposed service centre nor does it account for additional expenditure to Greater Shepperton by attracting new visitors to the region outside of accommodation expenditure and expenditure within the Equine and Greyhound Precinct.





10.2. CONSTRUCTION PHASE IMPACTS

Table 17 summarises the estimated cost during the construction phase which will implement the masterplan. This is likely to be staged and occur over a long time period, potentially up to 10 years. The source for the cost estimates provided in the table below. Further detailed design and documentation is required to arrive at more accurate costs, however for the purpose of a broad economic impact assessment a general allowance is useful to understand the scale of economic impact that the masterplan will enable.

The delivery of the masterplan concept is estimated at around \$183 million based on the assumptions included in table 17. Using Urban Enterprises input-output model this will deliver around 474 direct full time equivalent jobs during the construction phase in the Victorian economy.

The flow on benefits are estimated to be \$104.3 million in output which equates to an additional 270 jobs in the Victorian economy.

In total during the construction phase the output from delivery of the masterplan is estimated at \$287 million and will deliver 744 jobs to the Victorian economy. Due to Shepperton's large and well developed construction sector it is anticipated that majority of the jobs identified will be locally based.

TABLE 17 CONSTRUCTION PHASE COST ESTIMATES

ben	Cost Estimate	Notes	Searce
Equine Rural Living and Rural Residential Allotments	\$18 Million	Includes 47 newly established allotments, with one deelling per allotment. Includes allowance for services, driveway landscaping, funcing and shedding. Serving: \$30,000. Dwelling: \$350,000. Landscaping, fencing, driveway, sheds \$50,000.	Rawlinson's Construction Cost Handbook, Urban Enterprise
Low Density Allotments	\$106 Million	Includes approximately 255 newly established low density alloments with one dwelling per allement. Includes allowance for servicing, driveway and landscaping. Servicing \$25,000 Dwelling \$350,000 Landscaping, ferrang, divieway, sheds \$35,000	Rawlinson's Construction Cost Handbook. Urban Emergine
Road Network	\$3.5 Million	Approximately 10 kilometres of sealed road and disinage, excludes disinage as this is an unknown requirement. See made \$ 3350 per metre.	Rewlingtons
Caravan Park	359 milion	This includes allowance for SS00,000 in servicing (power, sewer, water etc.) All cabins & S00K each = S3.2 million Reception building S000,000 Recreation facilities \$600,000 Amenities block \$800,000	Victoria Lake Caravan Park Masterplan (Urban Enterprise)
Integrated Report	S40 Million	This is based on the costs of a similar resort. RACV Invertion Resort	Source RACV
Village Centre and new Training Centre	\$2.5 Million	There are no concept plans for the indoor equine training centre. An allowance has been made of \$2 million for the training centre and \$500,000 for the village centre complex.	
Service Centre	\$5 Million	Total cost estimated from service centre components including fael tanks, building, shelter and large sealed our park. This is a broad estimate and will depend on the specific size and nature of the service centre/Petral station.	Source: Unit costs from Flawlingsons

URBAN ENTERPRISE PTY LTD MAY 2015 NUTDEN 73



Equine Recreation	\$2.26 Million	This includes: 2 club houses (\$500,000 for each clubhouse): [\$1 million] 50 acres for a cross country course [allowance \$85,000] 8 arenus approximately 60m × 80m [\$300,000] 2 all-weather surface arenus (one covered) approximately 20m x 40m each [\$250,000] 200 sar parking spaces with flows (level with drainage and crushed rock) [\$200,000] 70 day yards approximately 10m2 (\$4000 per day yard) [\$260,000] External power outlets: PA system and lights for arenus [allowance \$150,000]	Source: Various Growth area DCPs, Kinglaive Equestion Centre Feasithely Study (Udjun Enterprise)
Total Construction Cost	5183 Million		

GOULBURN VALLEY HARNESS AND GREYHOUND RACING PRECINCT FEASIBILITY STUDY AND MASTERPLAN DRAFT REPORT

10.3. OPERATIONAL PHASE IMPACTS

Unlike a conventional residential subdivision in the growth areas of Shepparton the proposed masterplan will provide strong ongoing economic benefits delivered from the various uses that attract and service visitors to Greater Shepparton.

Specifically the following uses will drive new jobs in Greater Shepparton's economy:

- The training centre at the Kialla Paceway, through the attraction of new and visiting trainers;
- Additional events conducted within the recreation equine precinct, which would not have been attracted previously to Shepparton due to the lack of facilities;
- Visitors staying in the proposed caravan park;
- Visitors attracted by the proposed integrated resort.

Table 18 steps out the additional visitors/expenditure as a result of these proposed facilities that are supported by the masterplan.

The annual economic impact from the above uses is estimated to be \$7.5 million as shown in table 18. This is a highly conservative figure for the following reasons:

- Does not include revenue from additional trainers attracted to Shepparton through the strengthening of the harness and equine precinct;
- For accommodation establishments only takings from accommodation is included and not revenue from food and beverage and other visitor expenditure;
- Revenue generated from retail uses within the precinct such as the service centre and village centre concept;
- Expenditure attributed to visitors to the precinct spend outside of the precinct, such as food, beverage and retail expenditure.

Annual revenue of \$7.5 million in the precinct will support 46 full time equivalent jobs directly within the precinct.

Flow on indirect impacts will lead to an additional \$4.5 million in regional output and 27 jobs.

Total economic impact from businesses and organisations proposed for the Equine and Greyhound Precinct is estimated at a minimum of \$12 million in output and 73 jobs to the Victorian economy. The vast majority of these jobs are service sector related within the Greater Shepparton.

TABLE 18 ONGOING ECONOMIC DRIVERS

Facility	Discussion	Additional Direct Expenditure in Region
Training Centre	It is estimated that a purpose built indoor training centre would require two new full time staff to service the facility. Based on input output modelling this would equate to an annual turnover of around \$500,000 for the facility. It is likely that the training centre would also attract new trainers to be locate in Sheppariton, however further detailed investigation is required to determine the precise impacts of this.	\$500,000
Recreational Equine Uses	It is estimated that the recreational equine precinct would draw in 6000 visitors from outside. Shepparton for various events conducted. Based on the National Visitor Survey, visitors would spend around 5153 per day. We may estimate that the average length of stay is a low 1.5 rights with around half of the events being one day events and the other half being multi-day events.	5918,000
Caravan Park	Based on a caravan park that has 40 cabins and 80 sites, with an occupancy of 65% for the cabins and 35% for the sites, the arenal furnover for the caravan park would be in the order of \$1.3 million for the cabins (@ \$140 per night) and \$357,700 for sites (@ \$35 per site night).	\$1,657,700
Integrated Resort	Based on a facility that has the equivalent of 100 guest rooms in various formats and an occupancy rate of 70% the takings from accommodation would be \$4.5 million. (© \$130 per room per night). Additional revenue is likely to be delivered by foolf and beverage on site not accounted for	\$4,500,000
Revenue/Expenditure		\$7,575,700





APPENDICES

Appendix A ACCOMMODATION ASSESSMENT

INTRODUCTION

This section provides an assessment of current accommodation supply in Greater Shepperton, as well as demand for accommodation establishments. There is an opportunity to provide accommodation within the investigation area to leverage off the harness and greyhound operations as well as taking advantage of the favourable location and aspect of the Seven Creeks, in the south west corner of Investigation Area 1.

HOTELS, MOTELS

SUPPLY

There are 19 hotels, motels and motor inns in Shepparton equalling a total of 523 rooms.

TABLE 19 HOTELS, MOTELS AND MOTOR INNS IN SHEPPARTON

Shepparton	Number of Establishments	Number of Rooms
Shepparton	19	523

Source: Urban Enlerprise, Greater Shapparton Accommodation Opportunities Study, 2012

SIZE

The two largest motels are the Quality Hotel Parklake with 82 rooms available and the Quality Hotel Sherbourne Terrace, with 55 rooms available.

QUALITY

There is a broad range of accommodation ranging from AAA ratings between 3 & 4 stars, In addition, a number of smaller establishments are unrated, but are predominantly considered

to rate at the lower end of the quality scale. Whilst there are a number of establishments that have four star ratings, this does not reflect the age of the facilities on offer; many of which are aging and outdated.

AVERAGE ROOM RATES

Advertised room rates range from \$95 per standard double room per night to \$168 per standard double room per night. There is a significant difference in price based on the quality of establishments.

FACILITIES

The facilities provided range from basic amenities expected in 3 star establishments and below, to a more luxury offering in higher quality establishments; such as swimming pools, spas, a la carte restaurants and corporate function and conference facilities.

GAPS

There is a wide variety of motel, hotel and motor inn accommodation in Shepparton. The motel and hotel stock is generally becoming dated, with a distinct lack of new or modern quality stock coming to market in recent years. There is no large format, high quality international branded hotel in Shepparton which services the significant business and conference market (other than the quality inn).

SERVICED APARTMENTS

NUMBER AND TYPE OF ESTABLISHMENTS

There are five serviced apartment establishments operating within Shepparton. Establishments ranged from the high quality Quest apartment complex, to single self-contained units and apartments.

GOULBURN VALLEY HARNESS AND GREYHOUND RACING PRECINCT FEASIBILITY STUDY AND MASTERPLAN DRAFT REPORT

ROOMS

There are 101 apartment rooms identified in Shepparton. The majority of these rooms are provided by Quest Apartments, supported by smaller establishments across the area.

SIZE

The single largest serviced apartment provider in Shepparton is Quest, who operates 69 rooms on Welsford Street in a self-contained 4 storey building. Smaller establishments provide self-contained units, such as In-Style Apartments, who operate 4 apartments across 4 different sites in Shepparton.

QUALITY

Two apartment providers in Shepparton are AAA rated - Quest Apartments (4.5 star) and Central Shepparton Apartments (4 star). These providers account for 84 of the 101 apartments within the catchment. These establishments provide a high quality of serviced apartment accommodation in Shepparton to meet the needs of business and luxury leisure travellers. These establishments are located in close proximity to Victoria Lake. Central Shepparton Apartments is opposite the lake and some rooms have views over the lake. Quest is located within walking distance north of Victoria Lake. The remaining serviced apartments in Shepparton are small scale, unrated establishments, though the offer provided is considered to be of a good quality based on facilities and price.

AVERAGE ROOM RATES

Advertised room rates range from an average of \$165 to \$240 per standard double room apartment per night. All establishments are within a medium to high price bracket, representing the quality of the facilities on offer.

FACILITIES

All apartments feature fully equipped kitchen and other facilities, alongside other household products/appliances expected in a serviced apartment unit. The higher quality apartments offer a range of facilities such as a gymnasium, pool and spa; and provide service aimed at the business traveller, such as shopping, business administration services and conference facilities.

GAPS

Shepparton is served by an adequate supply of serviced apartments relative to its size.

Serviced apartment accommodation is primarily targeted at the business stay market and is reflected by the supply of apartments in Shepparton, which is the business and trade centre of the region.

Serviced apartments do not suit the market within this precinct, as they are generally service the business sector.

BED & BREAKFAST & GUEST HOUSE ACCOMMODATION

NUMBER AND TYPE OF ESTABLISHMENTS

There are currently 2 bed and breakfasts/guest house establishments operating in Shepparton, totalling 7 rooms.

ROOM RATES

Advertised room rates range from \$140 to \$150 per standard double room / establishment per night. These establishments are within a medium to high price bracket, representing the quality and boutique nature of the offer.

FACILITIES

Facilities within the B&B and guest house establishments provide facilities that create a more intimate, homely experience such as lounges, outdoor courtyards and BBQ facilities.

GAPS

The supply of bed and breakfast/guest house accommodation is relatively low in Shepparton; however this is reflective of the business role of Shepparton and visitor market. This type of accommodation is generally more suited to rural areas of the region.

CARAVAN PARKS

The following section provides an audit of Caravan Park accommodation in Shepparton. The audit is intended to assess the supply of Caravan Parks in the Shepparton area, their accommodation capacity, rates and general attributes.

There are seven caravan parks in close proximity to the Shepparton CBD. These parks have formed the basis of the assessment.





The majority of the Caravan Parks cater to visitors, apart from Aspen Lodge Caravan Park which is primarily for permanents/annuals. This Caravan Park has therefore not been assessed as a competitor.

The majority of parks offer a base level of services and amenities including amenity blocks, camp kitchens, shared facilities, accommodation cabins, powered and unpowered sites.

Parks such as BIG4 offer a greater level of services and amenities and cater to the holiday and leisure and in particular the family market.

Pricing of accommodation (cabins and sites) is generally consistent across the Caravan parks. However, parks that provide a higher level of services, amenities and higher quality cabins generally charge a premium rate for accommodation.

The majority of the parks are rated 3 star (AAA), with the two BIG4 parks rated 4 stars

LOCATION

Using the Shepparton CBD as a reference point, there are seven Caravan Parks within close proximity to the Shepparton CBD. These parks include:

- Victoria Lake Caravan Park (south of Shepparton CBD);
- Goulburn Valley Motor Village Holiday Park (south of Shepparton CBD);
- Strayleaves Caravan Park (north east of Shepparton CBD);
- Aspen Lodge Caravan Park (west of Shepparton CBD);
- BIG4 Shepparton Parklane (south of Shepparton CBD);
- Acacia Gardens Caravan Park (west of Shepparton CBD); and
- BIG 4 Shepparton East Caravan Park (east of Shepparton CBD).

The map on the following page shows the location of the above Caravan Parks and their distance from the CBD in kilometres and drive time. The Victoria Lake Caravan Park is in the closest proximity to Shepparton CBD and is the only park that is within close walking distance to the CBD. This is a major point of difference for Victoria Lake Caravan Park when compared to other parks.

GOULBURN VALLEY HARNESS AND GREYHOUND RACING PRECINCT FEASIBILITY STUDY AND MASTERPLAN
DRAFT REPORT



FIGURE 19 MAP OF CARAVAN PARKS NEAR SHEPPARTON

URBAN ENTERPRISE PTY LTD MAY 2015



CARAVAN PARK ACCOMMODATION

There are currently 7 caravan parks operating within close proximity to the Shepparton Area. These parks offer a broad range in accommodation and quality, from luxury cabins to unpowered sites. Table 10 summarises the number of sites and cabins for each Caravan Park. A more detailed analysis of these parks can be found on the following page in Table 11. There are approximately 403 powered sites and 115 cabins available across the seven Caravan Parks.

The Victoria Lake Caravan Park is the largest park in Shepparton, providing 129 powered sites and 17 ensuite cabins. Goulburn Valley Motor Village provides the largest amount of cabin accommodation, operating 27 separate cabins. The following table illustrates the number of unpowered sites, powered sites and cabins in the 5 caravan parks.

TABLE 20 SUPPLY OF CARAVAN PARK ACCOMMODATION NEAR SHEPPARTON

Name	Powered Sites*	Cabins**	Star Rating
BIG4 Shepparton East Caravan Park	52	23	4
BIG4 Shepparton Parklane	26	29	4
Goulburn Valley Motor Village Caravan Park	26	30	3
Strayleaves Caravan Park	120	7	3
Victoria Lake Holiday Park	129	17	3
Acacia Gardens Caravan Park	50	9	3
Aspen Lodge Caravan Park	Predom	inately perman	ents
TOTAL	403	115	

Source: compiled by Urban Enterprise using RACV Accommodation Guide, Gesaler Shepperton VIC Data and website research

QUALITY

The quality of caravan parks within close proximity to Shepparton range from 3 to 4 star (AAA). There are two 4 star parks, operated by BIG4, at Shepparton East and Shepparton Parklands. There are four 3 star parks, including Victoria Lake Caravan Park.

ROOM RATES

Rates for camping/caravan sites range from between \$12 and \$50 for powered, en-suite and un-powered sites; and \$50 to \$150 for cabins and villas. The price range reflects the diversity of offer available on caravan parks in Greater Shepparton.

FACILITIES

The facilities on offer in Shepparton's caravan parks reflect the diversity of the offer and differences in quality available. Four star parks, operated by BIG4, provide a range of facilities which are additional to those provided in 3 star parks, such as swimming pools, adventure playgrounds and sporting/recreation facilities. Three star parks provided the range and breadth of facilities expected in a standard caravan/camping park, such as communal washing, kitchen, toilet and BBQ facilities.

GAPS

There is a significant supply of caravan park accommodation in Shepparton, providing a range of accommodation options including cabins, villas, powered sites, powered en-suite sites and unpowered sites.

If the recreation equine component within the precinct is realised, this would provide additional demand for caravan park accommodation.

GOULBURN VALLEY HARNESS AND GREYHOUND RACING PRECINCT FEASIBILITY STUDY AND MASTERPLAN
DRAFT REPORT

[&]quot;Powered Sites include ensuite aites

[&]quot;"Cabins are for holiday and feliurix purposes this figure does not include personent or annual accommodation cabins

TABLE 21 SUPPLY OF CARAVAN PARK ACCOMMODATION NEAR SHEPPARTON

Name	Address	Township	Cabins/Villas	Sites	Average Price per Double	Star Rating	Facilities
BIG4 Shepparton East Caravan Park	15 Orrvale Road, Shepparton	Shepparton	23 Cabins	12 Ensuite Sites 40 Powered Sites 14 Mobile Homes	Cains: \$95 to \$168 Sites: \$35 to \$53	4	Solar-heated swimming pool, giant jumping pillow, pedal go-karts, adventure playground, recreation room with table tennis, pool table, video games & DVD, giant chess, tennis/ basketball court, new camp kitchen/BBQ area, wireless internet & licensed kiosk.
BIG4 Shepparton Parklane	7835 Goulburn Valley Hwy , Kialia	Shepparton	29 Cabins	8 Ensuite Sites 18 Powered Sites 62 Resident Sites	Cabins: \$99 to \$166 Sites: \$33 to \$56	4	Solar-heated swimming pool, giant jumping pillow, pedal go-karts, adventure playground, recreation room with table tennis, pool table, video games & DVD, giant chess, tennis/ basketball court, new camp kitchen/98Q area, wireless internet & licensed kiosk.
Goulburn Valley Motor Village Caravan Park	8045 Goulburn Valley Hwy , Shepparton South	Shepparton	30 Cabins	26 Powered Sites	Cabins: \$90 to \$149 Sites: \$29 to \$35	3	Barbecue, Camping Sink, Drive through caravan sites, Guest Laundry, Individual Sullage, LPG, Shared Washing Machine, Wireless internet access
Strayleaves Caravan Park	1 Mitchell St, Shepparton	Shepparton	7 Cabins	120 Powered Sites	Cabins: \$90 Sites: \$25 to \$28	3	BBQ Facilities, Ground Floor, Playground, Clothes Dryer, Kitchenette Shop / Klosk, Cooking Facilities, Laundry Facilities, Off Street Parking
Victoria Lake Holiday Park	536 Wyndham St, Shepparton	Shepparton	17 Cabins	4 Ensuite Sites 125 powered Sites	\$30-\$50 for sites and \$90 to \$160 for cabins	3	Walking and bike paths, Kidstown playground, Aquamoves aquatic centre, S-cape skate park, BBQ facilities, LPG Refills, Guest Laundry
Acacia Gardens Caravan Park	6705 Midland Hwy, Mooroopna	Mooroopn #	9 cabins	60 (50 powered and 10 unpowered sites)	Cabins: \$90 to \$100 Sites: \$20	3	Barbecue, Cafe/Coffee Shop/Tea Room, Campers Kitchen, Camping Sink, Communal Refrigerator, Guest Laundry, Internet Access, Swimming Pool
Aspen Lodge Caravan Park	1 Lawson Street, Mooroopna	Mooroopn a			Predominately cateri	ng to perm	anents/ annuals

URBAN ENTERPRISE PTY LTC MAY 2015



DEMAND FOR ACCOMMODATION

The following section provides a demand assessment for hotel and caravan park accommodation in Shepparton. This is achieved by comparing the accommodation choices of overnight domestic visitors to regional Victoria to the accommodation choices of domestic overnight visitors to Greater Shepparton and by benchmarking provision of accommodation in Shepparton with other regional centres.

TRAVEL PARTY ACCOMMODATION CHOICES

The table on the following page shows the five year average of accommodation choices for domestic overnight travellers to regional Victoria compared to domestic overnight visitors to Greater Shepperton between 2009 and 2013 calendar years. The table is segmented by accommodation types and travel party.

The data reveals the following accommodation choices for domestic overnight visitors to regional Victoria.

- Friends or Relatives travelling together with Children are most likely to stay in a Caravan Park or Commercial Camping Ground. This differs however for Friends or Relatives travelling together without Children who are more likely to stay in a Hotel/Resort/Motel or Motor Inn.
- Family Groups (with Children), are likely to stay in a Caravan Park or Commercial Camping Ground, closely followed by a Hotel/Resort/Motel or Motor Inn.
- This data reveals that Caravan Parks and/or Camping Grounds are an important accommodation choice for the family market, particularly when travelling with children.

This highlights the need for Caravan Parks to provide facilities and amenities that cater to the family market.

 The data also highlights the importance of Hotels/Resorts/Motels and Motor Inns for Business Travellers, Adult Couples and Sole Travellers.

The table reveals key points relating to accommodation choices:

- 7% of Family Groups (parents and children) are staying in Caravan Parks or Commercial Camping Ground in Shepparton compared to 16% across regional Victoria;
- 5% of friends or relatives (with children) are staying in Caravan Parks or commercial camping ground in Shepparton compared to 19% across regional Victoria.
- 72% of business travellers are staying in a hotel/resort/motel or motor inn across regional Victoria compared to 76% in Shepparton.
- Most market segments have a higher propensity to stay in hotels/resorts/motels and motor inns across Greater Shepparton, excluding friends or relatives (without children) and business travellers which are comparable. However, this data is not reflective of the quality of supply, which is a significant limitation to the data.
- There is also a higher proportion of visitors to Greater Shepparton who are staying with friends and relatives compared to regional Victoria.

TABLE 22 ACCOMMODATION CHOICES FOR DOMESTIC OVERNIGHT VISITORS TO REGIONAL VICTORIA - 5 YEAR AVERAGE

Travel Party	Sole Traveller		Adult couple		Family group (parents and children)		Friends or relatives (with children)		Friends or relatives (without children)		Business Travellers		Travel Group (school, sporting, community)	
	Gr. Shep	Reg. Vic	Gr. Shep	Reg. Vic	Gr. Shep	Reg. Vic	Gr. Shep	Reg. Vic	Gr. Shep	Reg, Vic	Gr. Shep	Reg. Vic	Gr. Shep	Reg. Vic
Hotel/resort/motel or motor inn	35%	22%	41%	26%	25%	16%	19%	14%	21%	21%	76%	72%	81%	24%
Guest house or Bed & Breakfast	0%	1%	1%	4%	0%	1%	0%	1%	0%	2%	0%	3%	0%	1%
Rented house/apartment/flat or unit	0%	2%	0%	7%	0%	11%	11%	17%	0%	12%	0%	5%	0%	9%
Caravan park or commercial camping ground	1%:	4%	10%	14%	7%	16%	5%	19%	3%	12%	18%	4%	19%	22%
Backpacker or hostel	0%	0%	096	0%	0%	0%	0%	1%	0%	1%	0%	0%	0%	3%
Other commercial accommodation	0%	0%	0%	D16	0%	D%	0%	1%	096	1%	0%	0%	0%	-0%
Own property	1%	5%	.0%	11%	0%	9%	2%	8%	12%	6%	0%	1%	0%	0%
Friends or relatives property	54%	57%	45%	33%	65%	40%	57%	26%	54%	33%	2%	696	0%	3%
Caravan or camping - non commercial	4%	4%	3%	3%	2%	5%	7%	12%	9%	11%	0%	3%	0%	18%
Other Private Accommodation	1%	2%	0%	1%	0%	1%	0%	1%	0%	1%	0%	4%	0%	10%
Other Accommodation	4%	2%	1%	0%	0%	0%	0%	1%	0%	1%	4%	2%	0%	10%

Source: Touriern Research Australia, NVS, 2014

URBAN ENTERPRISE PTY LTI



4 STAR + ACCOMMODATION

The following table shows the number of 4 star+ accommodation establishments in Greater Shepperton and compares this with key regional towns including Bendigo, Ballarat and Warrnambool. The table highlights the key points:

- Greater Shepparton has the lowest supply of 4 star+ accommodation establishments, whilst Ballarat has the highest;
- Bendigo has almost double the number of 4 star+ accommodation establishments;

- Ballarat has more than double the number of 4 star+ accommodation establishments;
- Warmambool has double the number of 4 star+ accommodation establishments and has comparable domestic overnight visitation with Shepparton and
- Bendigo, Ballarat and Warrnambool have two establishments rated 4.5 stars whilst Shepparton has only one.

TABLE 23 4 STAR+ ACCOMMODATION ESTABLISHMENTS

Shepparton	Star Rating	Bendigo	Star Rating	Ballarat	Star Rating	Warrnambool	5tar Rating
Overnight Visitors 2013: 22	8,000*	Overnight Visitors 2013	3: 488,000*	Overnight Visitors 2013: 546,000		Overnight Visitors 2013: 278,000*	1
Quest Shepparton	4.5	Quest Bendigo	4.5	Lake Inn	4.5	Gallery Apartments	4.5
Quality Hotel Parklake Shepparton	4	Quest Bendigo Central	4.5	Quality Inn Heritage on Lydiard	4.5	Quest Warrnambool	4.5
Best Western Plus The Carrington	4	Comfort Inn Julie-Anna	-4	Lake Wendouree Luxury Apartments	4	Comfort Inn on Ragian	4
Addison Motor inn	4	The Schaller Studio	4	Seymours on Lydiard	4	Quality Suites Deep Blue	4
		All Seasons Quality Resort	4	Comfort inn & Suites City Views	4	Mid City Hotel Warrnambool	4
		Alexandra Place	4	Craig's Royal Hotel	4	Comfort inn Warrnambool International	4
		Hotel Shamrock	4	Oscar's Hotel & Café Bar	4	Best Western Tudor Motor Inn	4
				Ballarat Lodge and Convention Centre	4	Lady Bay Resort	4
				The Ansonia on Lydlard	4		
				Mid-City Motel	4		
Total: 4		Total: 7		Total: 10		Total: 8	

[&]quot; Domestic Overnight Visitors - NVS, 2013 - Tourism Research Australia

KEY FINDINGS: ACCOMMODATION NEED

Compared with other benchmarks set by other regional Victorian centres, there is a limited supply of 4 star+ accommodation. Shepparton is smaller in population and visitation compared to Bendigo and Ballarat, which accounts for the larger discrepancies. However, Shepparton is larger than Warmambool and has similar domestic overnight visitation levels and Warmambool has double the quantity of 4 star + accommodation establishments.

Should Shepperton continue to develop as a key event, business and holiday leisure destination, a new quality branded hotel will be required to meet visitor need.

The Shepparton Harness and Greyhound racing precinct draws large numbers of overnight visitors each year, through the numerous race meets held each week. A branded accommodation establishment would be able to capture much of this visitation.

In addition equine recreational uses in the precinct will provide additional demand for group accommodation and camping sites,

In order to meet the various accommodation needs of the precinct and given the gaps in accommodation supply in Shepparton an integrated resort/accommodation offer should be explored in the precinct. This will include:

- Large cabin accommodation for groups;
- Caravan /camping sites;
- High quality amenity;
- Complimentary recreation facilities such as tennis courts etc.

The accommodation facility should be identified in a high amenity area along the seven creeks.

Appendix B OUTCOMES FROM DISCUSSION PAPER EXHIBITION

OVERVIEW

Greater Shepparton City Council carried out further consultation for the Goulburn Valley Harness and Greyhound Racing Precinct Feesibility Study and Masterplan. The Background Discussion Paper was released for public consultation and thus the general public were invited to submit in support or opposition of an alternative considered for Investigation Area 1, provided by Urban Enterprise.

Submissions were to be made in writing, giving the submitter's name and contact address, clearly stating the grounds on which the Discussion Paper and Concept Plan(s) are supported or opposed and indicating what changes (if any) the submitter wishes to make. Respondents were prompted to fill out a number of questions to complete a formal submission. Feedback was received until 5pm, Tuesday 23 December 2014. An extension was provided to submitters which concluded on the 28th January 2015.

The Background Discussion Paper and alternative concepts considered, received a total of 24 submissions. Submissions are summarised in the following table.

SUMMARY OF SUBMISSIONS

Submission Number	Submitter	Preferred Concept Option
-11	Ms Wendy Jones (Goulburn River Valley Tourism)	None of the Proposed Concepts
2	Mr Michael and Mrs Suzanne Toll	None of the Proposed Concepts
3	Mr Gordon Hamilton	None of the Proposed Concepts
4	Ms Judy Fry (Goulburn Valley Equestrian Club)	Concept 3
5	Mr Richard McAliece (Public Transport Victoria)	Did not specify
6	Mrs Faye Jasper (Goulburn Valley Equestrian Club)	Concept 1
7	Mr Guy Tierney (Goulbum Broken Catchment Management Authority)	Did not specify
8	Mr Paul Kerrins (Goulburn Valley Water)	Did not specify
9	C and J Aloi	None of the Proposed Concepts
10	Mr Michael Toll (Kialla Investigation Area 1 Association Inc prepared by Mr Peter Hawkins of PM Planning Pty Ltd	None of the Proposed Concepts
11	Mr Tim Anderson	Did not epecify
12	Solid Property Investments PL	None of the Proposed Concepts

COULBURN VALLEY HARNESS AND GREYHOUND RACING PRECINCT FEASIBILITY STUDY AND MASTERPLAN DRAFT REPORT

Submission Number	Submitter	Preferred Concept Option
13	Ms Faye Farrant	Concept 1
14	Mr Michael D'Amore	None of the Proposed Concepts
15	Ms Kerrie Lee	Concept 3
16	Mr Vince Page	None of the Proposed Concepts
17	Mus Helen Parsons	None of the Proposed Concepts
18	Mrs Mandy Whitfort	Concept 1
19	Mrs Tracey Hamilton (Greater Shepparton Pony Club)	None of the Proposed Concepts
20	Neil Repacholi (Goulburn Murray Water)	Did not specify
21	VicRoads	Did not Specify
22	Shepparton Harness Racing Club	Concept Option 3
23	Harness Racing Victoria	Concept Option 3
24	APA GasNet	Did not Specify

SUMMARY OF SUBMISSIONS

This section provides a summary of the key supporting and opposing comments provided by the submitters to the Background Discussion Paper and alternatives considered for Investigation Area 1 prepared by Urban Enterprise.

KEY OPPORTUNITIES SUPPORTED

The following section summarises the key apportunities that were supported through the submissions made to Council.

PROTECT A MAJOR COMMUNITY, HERITAGE AND ECONOMIC ASSET

The expansion of the Harness and Greyhound racing precinct and the protection of the clubs racing environs should be encouraged. The Goulburn Valley Racing precinct has received major State and Local Government funding to improve and expand facilities. The precinct has experienced major upgrade to infrastructure including the development of the Greyhound Racing track, construction of new dining complexes and the development of an undercover stable complex. This investment is to protect a major cultural asset, as the Goulburn Valley Region is renowned for its breeding and training industries, as 60% of all Australian foals originate from the area on an annual basis.

An Economic Impact Assessment of the Harness Racing Industry in the Goulburn Valley region was prepared by Essential Economics in 2007. The Goulburn Valley region's harness racing industry consists of:

- 500 registered breeders (commercial and non-commercial);
- 280 licensed trainers (commercial and non-commercial);
- 100 drivers or trainer / drivers
- 1,000 working horses; and
- 3,000 brood mares.

The findings of the Economic Impact Assessment from 2007 shows that the Goulburn Valley region's harness racing industry is a key driver of regional economic activity in terms of regional expenditure, support for local businesses and employment generation.



A summary of Economic Value associated with the Goulburn Valley Harness Racing Industry includes:

- Herness Racing Industry Assets (\$140 million);
- Value of Industry Activities (\$36 million pa);
- Gaming Revenue (\$24 million pa);
- Taxation Revenue (\$12 million pa);
- Employment (1,200 jobs);
- Multiplier (indirect or flow-on) employment (1,800 jobs);
- Volunteerism (50-100 persons).

FURTHER DEVELOPMENT OF RACING AND TRAINING FACILITIES

Both racing clubs have invested significantly in upgrading current facilities and are hoping to enhance current infrastructure in the racing precinct.

Harness Racing Victoria's Strategic Plan proposes the development of new communal training facilities in Northern Victoria which would be perfectly situated in the Goulburn Valley Precinct. A new state of the art training centre would procure new perticipants and attract certified equine training courses which would complement commercial operations.

MAXIMISE TOURISM AND COMMERCIAL OPPORTUNITIES

Submissions are generally content with the proposed accommodation and tourism options proposed for Investigation Area 1. There is support for a large visitor accommodation and proposed tourism options (farm gate) for the Investigation Area. Due consideration must be given to the Goulburn River Valley Destination Management Plan in terms of tourism references for this area.

RECREATIONAL EQUINE GROUPS

The Goulburn Velley Equestrian Club has experienced steady growth and would like to see a partnership with the Shepparton Pony Club, in order for both organisations to utilise the proposed equine facilities to the south of the Hamess and Greyhound racing precinct. The GV Equestrian Club has stated that WB Hunter reserve is providing use conflicts with sport and recreation users and that a designated equine precinct will be beneficial for the community and attract high visitation numbers through the provision of equine events.

RURAL LIFESTYLE/LOW DENSITY ALLOTMENTS

Some submissions were in favour of the low density and/or rural lifestyle allotments, as standard lot residential development would not be possible due to the Harness and Greyhound Racing precinct and the noise, light, odour and dust issues that these residents would be subject to.

KEY ISSUES RAISED

The following section summarises the key issues raised with the alternative concepts considered through submissions made to Greater Shepparton City Council.

BIAS TOWARDS HARNESS AND GREYHOUND RACING CLUBS

Submissions are concerned that there was bias in the Background Discussion Paper and that the Harness and Greyhound Clubs have had far too much influence in the decision making process. Submissions also suggest that the study is merely focussed on the operations of these clubs and not on the greater community.

The Harness and Greyhound Racing Clubs presence on the Project Steering Committee is attributed to the fact that they are a major stakeholder within Investigation Area 1 and operate a major tourist and community asset for Greater Shepparton. The Kialla Paceway attracts major daytrip and overnight visitation and contributes value to the local economy.

The City of Greater Shepparton express that the Shepparton and Harness Racing Club's manifestation on the Project Steering Committee is to provide input into the strategic outcome of the study and provide suggestions on improving and fulfilling operations of the racing clubs. The Steering Committee provided strategic input and recommendations into the project, but are in no way involved in the decision making process, this is solely the responsibility of Greater Shepparton City Council. The racing clubs presence on the Project Steering Committee is partly due to the Greater Shepparton Municipal Strategic Statement which states:

COULBURN VALLEY HARNESS AND GREYHOUND RACING PRECINCT FEASIBILITY STUDY AND MASTERPLAN
DRAFT REPORT

Investigation Area 1 - Kialla Paceway and Shepparton Greyhound Racing environs. This area surrounds and includes the greyhound and trotting facilities and is directly adjacent to the Shepparton South Growth Corridor. There is potential to extend services to this land, However, future residential development within this area will be dependent on amenity issues such as lighting, noise, odour and dust being addressed to ensure that the long term interests of the racing facilities are protected.

As aforementioned, there are major encroachment issues that need to be addressed for future residential development in this Investigation Area. Future development in Investigation Area 1 needs to take into consideration the daily operations of the Kialla Paceway

Urban Enterprise conducted a workshop with the Project Steering Committee to understand existing conditions for the racing precinct, and understand current operations. The workshop also helped understand physical constraints and potential opportunities for the precinct.

IMPACTS ON HARNESS AND GREYHOUND RACING OPERATIONS

There is concern that the any proposed future development will have an impact on the racing operations at the Kialla Paceway. One submission discusses that the Background Discussion Paper fails to recognise that the Harness and Greyhound Racing clubs were previously located at the Shepparton Showgrounds, and have relocated to the Kialla Paceway in order to protect surrounding residents and reduce the impact of noise, odour, light and dust arising from racing operations.

It is important that the future development of Investigation Area 1 protects the continued operation of the Harness and Greyhound Racing clubs, and allows future development apportunities for racing greyhound and equine infrastructure. There is a requirement that no more additional constraints are placed on the operations compared to those that

The racing clubs are particularly concerned with any proposed residential development directly surrounding the Kialla Paceway. The potential of future residents in these areas will result in ongoing complaints in regards to:

 Dust generation from training and racing operations and horse and vehicle movements:

- Noise from operation of facilities including public address systems on race days and evenings, and general noise from crowds and vehicle movements;
- Traffic to and from the site during race days and evenings;
- Light spill from the track lighting; and
- The presence of horses and feed on site can result in some unpleasant odours.

Any residential or commercial development proposed surrounding the Kialla Paceway will require suitable planning controls, and ensure that potential residents are made fully aware of the racing precinct operations.

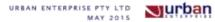
CONSULTATION PROCESS

A number of submissions from affected landowners express their dissatisfaction with the lack of consultation with primary stakeholders. Submissions argue that landowners should have been included on the Project Steering Committee as they are the property owners and stakeholders most affected by this investigation.

Greater Shepparton City Council sent letters to affected Landowners within and adjoining the Investigation Area 1 a number of weeks prior to the scheduled one-on-one meetings and group workshops held on Tuesday 22nd and Wednesday 23nd of April 2014. Shepparton Harness and Greyhound Racing Clubs, Recreational Equine Clubs, Referral Authorities and affected landowners were notified of the project and were invited to participate in the consultation process by contacting Urban Enterprise and arranging a designated time to meet and discuss key issues and constraints with the area, as well as potential opportunities for the future use of the area. Further details can be found in Section 1.3 of the Background Discussion Paper, which discusses the consultation methodology in detail.

In addition, for those landowners who did not have time to respond to the consultation invitation or who could not attend the workshops were invited to phone Urban Enterprise to conduct a one-on-one meeting over the telephone

It would be highly impractical to include all affected landowners (approximately 60) on the Project Steering Committee. This would cause major conflicts with regard to project outcomes.





Greater Shepparton City Council invited the general public to submit issues and opportunities in an additional consultation process. The general public, notably affected landowners, the Harness and Greyhound Racing clubs, referral authorities and recreation equine groups were invited to submit in support or opposition of the proposed concept options. Submissions supported aspects of the alternatives considered and also issues and concerns were reised. The additional consultation process will allow Urban Enterprise to provide a recommended concept to further satisfy relevant issues.

GREATER SHEPPARTON HOUSING STRATEGY

A number of submissions were concerned with the inadequate consideration given to the Greater Shepperton Housing Strategy, notably that the proposed concept options did not give considered reference to future residential development within Investigation Area 1, as identified in the Greater Shepparton Housing Strategy.

Section 2.3 of the Background Discussion Paper provides a literature review, whereby Urban Enterprise researched strategic context for Investigation Area 1.

Urban Enterprise noted the Investigation Area's significance for future residential development. Urban Enterprise stated:

The Greater Shepperton Housing Strategy was prepared in order to provide a guide for the future provision and long term identification of residential land within the municipality.

The Greater Shepparton Housing Strategy (2011) has predicted that accommodating the growing population will require an additional 9,100 dwellings by 2031. This means that an average of 365 new dwellings will be needed every year to meet demand. Additional land for residential development will be required. While there is more than sufficient residential zoned land to accommodate conventional residential development over the next 10-20 years, opportunities for low density and rural living are quite limited.

Some of the relevant strategic directions of the Greater Shepparton Housing Strategy (2011) are:

- Locate residential development in locations appropriate to its intended use;
- Create sustainable living environments which conserve land and energy and are integrated with existing networks and systems; and

 Provide a diversity of housing options which become long-term assets to their neighbourhood.

The Housing Strategy plans for a mix of housing into locations proximate to shops, jobs, public transport, entertainment and open space. This will allow the most amount of people to take advantage of these local uses and spread the benefits of these areas as widely as possible.

Greater Shepparton currently has approximately 5,000 ha of zoned residential land which consist of 2,400 ha of Residential Zone 1 (R1Z), 775 ha of Low Density Residential Zone (LDRZ), and 1,000 ha of Rural Living Zone (RLZ).

The Greater Shepparton Housing Strategy also acknowledges that the investigation area is a potential location for future low density residential and rural living:

"Low Density Residential and Rural Living development has been limited in Greater Shepparton in recent times. There is anecdotal evidence that the current minimum lot size of 8ha within the Rural Living Zone (RLZ) is inhibiting further development. Other explanations include the reluctance of landholders to subdivide land where there is a perception that there could be further development and rezoning opportunities for higher densities".

And:

"There is some potential for rural living and low density within the current growth boundaries of Shepparton, Mooroopna and Kialla, however the location of these developments should not inhibit the future growth of the urban area and encourage land banking or leapfrogging. One example is the Kialla Paceway precinct that will require careful planning to minimise land use conflicts between this facility and future residents".

As mentioned above, Urban Enterprise recognises and acknowledges the investigation area as a potential location for future low density residential and rural living, and is reflected in the proposed concept options detailed in the Background Discussion Paper. The three concept options provide a high level of low density and rural residential development for the investigation area. More than half of the investigation area is set aside for such development. The logic behind having this type of development is informed by the Greater Shepparton Housing Strategy Background Report and Key Issues Paper, which states:

COULBURN VALLEY HARNESS AND GREYHOUND RACING PRECINCT FEASIBILITY STUDY AND MASTERPLAN
DRAFT REPORT

- There is a need for an increase in the supply of rural living opportunities which entail larger lots that are a lifestyle choice.
- Development should complement existing, surrounding infrastructure.

In addition, the Housing Strategy makes the following statement:

"Six investigation areas were identified for future residential growth, however, these areas have significant issues or constraints such as environmental, flooding, infrastructure and/or land use conflicts. The relevant issues are to be resolved on a site-by-site basis through as more detailed analysis."

This statement is particularly relevant to Investigation Area 1, whereby there is a Flood Overlay and Land Subject to Inundation Overlay throughout the majority of the South East of the Investigation Area, which completely restricts areas of the Investigation Area for residential development.

Reticulated water stops at River Rd and is pumped into the Harness Racing Club. The same conditions apply for the sewerage line.

The water mains are most likely to continue further down the Goulburn Valley Highway with the subsequent residential development potentially occurring opposite the Shepparton racing precinct.

Capacity constraints exist in relation to the water mains and sewerage drains into this part of Shepparton. Significant medium density, standard lot development will require significant infrastructure upgrades. These infrastructure upgrade costs would fall on the developer.

The Greater Shepparton Housing Strategy acknowledges that these services can be extended to Investigation Area 1.

Investigation Area 1 - Kialla Paceway and Shepparton Greyhound Racing environs. This area surrounds and includes the greyhound and trotting facilities and is directly adjacent to the Shepparton South Growth Corridor. There is potential to extend services to this land. However, future residential development within this area will be dependent on amenity issues such as lighting, noise, odour and dust being addressed to ensure that the long term interests of the racing facilities are protected.

From a demand perspective, there are adequate land reserves to accommodate conventional residential growth in the south of Shepparton with a number of areas already prioritised for conventional residential development to accommodate in advance of 15 years supply.

Discussions with servicing agencies (Goulburn Valley Water) in Shepparton highlight the current restrictions on the capacity of existing sewer to the south of Shepperton and that it is Goulburn Valley Water's preference that higher order residential development be concentrated to areas of Shepparton closer to the treatment plant.

In addition there are limited synergies that can be drawn between the Goulburn Valley Harness and Greyhound Racing Precinct and conventional residential activity. It is likely that conventional residential activity in close proximity to the Harness and Greyhound Precinct will be affected by excess light and noise from the events held at the precinct which may cause conflict in the future.

Based on the above, there is limited requirement for parts of the investigation area to be used for conventional residential activity and there are adequate growth fronts in Shepparton to accommodate this type of residential use.

AM C93 - IMPLEMENTING THE GREATER SHEPPARTON HOUSING STRATEGY

Amendment C93 implements the Greater Shepparton Housing Strategy 2011 amending Clause 21.04 to include the strategic directions and framework plans and Clause 21.09 to include the strategy as a reference document.

Amendment C93 refers to the provision of future residential developments in Greater Shepparton, notably within the major growth corridors of Shepparton, in particular the six investigation areas. In addition, the amendment defines average lot sizes within their corresponding zones.

The amendment mentions the requirement for the provision of additional residential zoned land. The amendment refers to the future provision of Low Density living (15%) and Rural Residential living (5%).

The panel acknowledged that flooding constraints affect extensive areas in Southern Shepparton and that development in the corridor relies on engineered solutions and the





operational integrity of these solutions must be maintained. This adds to costs, environmental impacts and risks to future residents and infrastructure as flood events are expected to be more frequent and more extreme due to climate change.

The Housing Strategy predicts that for the Rural Living Zone (RLZ), there is an estimated 71% of future requirements to 2031 (14 years supply).

In reference to the six investigation areas as mentioned in the Greater Shepperton Housing Strategy, the panel has concerns that the inclusion of such expansive areas for potential developments could establish unreliable development expectations that may never eventuate. This can undermine planning strategies by inflating property values with effects on farm viability, discouraging appropriate land management, and contributing to pressures for premature rezoning and dispersal forms of urban development.

The panel discusses mandatory lot sizes. Low Density Zone (LDZ) was amended to include lot sizes between 2,000 - 8,000 m² and Rural Living Zone (RLZ) was amended to include lot sizes between 2 and 8 hectares.

Low density residential developments should be intended in unsewered areas around existing townships, whereas rural living is significantly different from LDRZ as it is intended to provide for residential use in a rural environment.

The requirements give justification to the recommended concept provided in Section 11.

Low Density residential and rural lifestyle allotments are the viable mixture of residential development for Investigation Area 1 giving consideration to aforementioned aspects of the Greater Shepparton Housing Strategy via Amendment C93.

10.3.1. EPA GUIDELINES

Several submissions are concerned with the allocated area for rural lifestyle/greyhound allotments in the North West corner of Investigation Area 1. The Environmental Protection Authority states that a buffer of 500 metres should be put in place between dog kennels and residential properties located in the GRZ1 and NRZ1.

It is interesting to note that the Kialla Paceway, which includes the racing operations of the Greyhound and Harness Racing Club is less than 500 metres from residential properties to the east of the Goulburn Valley Highway. The Masterplan will closely consider buffer techniques to shield surrounding residents from the Kialla paceway's operations and any animal keeping/boarding in rural allotments. Techniques such as vegetation, acoustically baffled kennels, visual screens and electronic masking noise devices would be investigated.

However, this is a valid issue, and one that will need significant consideration. The recommended concept provided in the following section revises alternative concept 3 to disallow dog kennels on the residential properties to eradicate the potential for nuisances from barking, odour of dogs/kennels on surrounding residential areas. There is potential to allocate the North West corner of Investigation Area 1 to be set aside for low density residential living or commercial uses (see Section 9: Future Land Use Opportunities).

FLOOD OVERLAY AND LAND SUBJECT TO INUNDATION OVERLAY

The Goulburn Broken Catchment Management Authority raised the issue of the Flood Overlay and Land Subject to Inundation Overlay that exists in the investigation area. These areas are liable to flooding in a 100-year ARI type flood event. Pathways are required to incorporate a 15 metre setback from waterways, this includes the Seven Creeks, The Goulburn Broken CMA urge that the recommended concept protect waterways and incorporate sound water management systems.

Urban Enterprise have allowed for a buffer of the Seven Creeks, which runs through the south west corner of the investigation area. The alternative concepts considered show that recreation reserves and pathways are to be input at least 15 metres from the waterway. In addition, stands of trees and native vegetation will be kept to contribute to natural ecological processes.

GROUND AND SURFACE WATER

Goulburn Murray Water (GMW) are concerned with the management and quality of surface and groundwater within Investigation Area 1. The recommended concept must provide development scenarios whereby there is no detrimental impact on the flow and quality of surface and groundwater.

GMW noted that the water channel which traverses through Investigation Area 1, is able to be realigned or converted to an underground pipeline. If the allotments detailed in the recommended concept are to access raw water, it is GMW's preference that the allotments are serviced via a single service point on the precinct boundary. The proposed retention basin (which could be utilised as a winter storage basin - with appropriate licencing) should be included in any design considerations to enable it to be used as a discharge point for a bulk water supply.

The water channel is able to be realigned and converted to pipeline, wherever any residential development (low density/rural lifestyle) allotments are proposed. This will ensure the water channel will not enter any private property. Depending on the sequencing of development, there may be an opportunity to reduce the length of the channel.

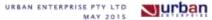
Overall, GMW does not object to any of the alternative concepts considered.

USE CONFLICTS

Submitters are concerned with the potential use conflicts that may arise between the proposed equine precinct users and the Harness Racing Club. The Shepparton Pony Club argue that multiple recreation equine users in the one location will cause use conflicts, thus clear guidelines must be set out or a manager be put in place to oversee scheduling and use of resources.

Also, there are concerns that the increased number of harness racing trainers on site will cause issues between the Harness Racing Club and the recreational equine user groups

The area designated for the expansion of the equine precinct is much larger than the Shepparton Pony Club's current facilities. There will be ample space to accommodate a number of recreational equine groups. The purpose of expanding this equine precinct to the south is to give recreation equine groups an independent space to utilise for club raffies and events, eradicating any current conflicts that exist between the Pony Club and the Harness Racing Club.





Submission closing date: 24 August 2015

3 710 Archer Road Queries * Questions regarding accuracy of the flood controls	dge grassfire and bushfire risks. ver loading for the development be provided for comment when available.
No objection but comments for consideration 1 CFA North East Region 205 Numurkah Road 206 No objection subject to conditions 207 Road- 208 Road-	dge grassfire and bushfire risks. ver loading for the development be provided for comment when available. s on the land.
No objection but comments for consideration 1 CFA North East Region 205 Numurkah Road 206 No objection subject to conditions 207 Road- 208 Road-	dge grassfire and bushfire risks. ver loading for the development be provided for comment when available. s on the land.
No objection but comments for consideration 1 CFA North East Region 205 Numurkah Road 206 No objection subject to conditions 207 Request that the proposed water demand and sew and consideration and consider	dge grassfire and bushfire risks. ver loading for the development be provided for comment when available. s on the land.
No objection but comments for consideration 1 CFA North East Region 205 Numurkah Road 206 No objection subject to conditions 207 Request that the proposed water demand and sew and consideration and consider	dge grassfire and bushfire risks. ver loading for the development be provided for comment when available. s on the land.
1 CFA North East Region 205 Numurkah Road consideration * Draft Masterplan should be amended to acknowled * No objection, though requests made. * Request that the proposed water demand and sew 3 710 Archer Road Queries * Questions regarding accuracy of the flood controls * Draft Masterplan must identify and consider the high	dge grassfire and bushfire risks. ver loading for the development be provided for comment when available. s on the land.
2 GV Water PO Box 185 No objection subject to conditions *Request that the proposed water demand and sew 3 710 Archer Road Queries Questions regarding accuracy of the flood controls *Draft Masterplan must identify and consider the high	ver loading for the development be provided for comment when available.
2 GV Water PO Box 185 No objection subject to conditions * Request that the proposed water demand and sew 3 710 Archer Road Queries * Questions regarding accuracy of the flood controls * Draft Masterplan must identify and consider the high	s on the land.
2 GV Water PO Box 185 No objection subject to conditions * Request that the proposed water demand and sew 3 710 Archer Road Queries * Questions regarding accuracy of the flood controls * Draft Masterplan must identify and consider the high	s on the land.
3 710 Archer Road Queries * Questions regarding accuracy of the flood controls * Draft Masterplan must identify and consider the high	s on the land.
* Draft Masterplan must identify and consider the hig	
* Draft Masterplan must identify and consider the hig	
4 APA Group PO Box 4204 Comments on proposal * Certain development within the	
5 GM Water PO Box 165 No objection	
	g Industries Development Fund to upgrade the training facilities and is
6 Shepparton Harness Racing Club PO Box 395 Support awaiting a budget allocation. If successful, training c	
	Ries) from the racecourse have affected their amenity.
Compliants or nussance (noise, dask, odour, light, a * Questions regarding the accuracy of the flood cont	
7560 Goulburn Valley Believe that the only flooding that has occurred wa	
7 Landowner Highway No objection Request that their land adjacent to the highway be	rezoned continercias.
* Support of changes in the most recent draft.	
* Request that more land is zoned commercial.	
* Question the accuracy of the existing flood controls	
8 Kialla Investigations Area 1 Inc 635 Archer Road No objection, changes requested * Request that the G-MW channel is piped through the	
	lies) from the racecourse have affected their amenity .
* Question the accuracy of the flood controls on the	
* Believe that the only flooding that has occurred wa	
7560 Goulburn Valley * Strongly oppose the proposed use of their land for	
9 Landowner Highway Objection * Request that their land adjacent to the highway be	rezoned commercial.
* No Objection.	
No objection but comments for A Requiset that bus access is provided to the racecount	urse.
10 Public Transport Victoria PO Box 4724 consideration *Request that the masterplan shows how the propos	sed trails will fit in with existing pedestrian trails in the area.
* Object to the location of the "Recreational Equine I	Use'. Believe it should be located to the north of the paceway or outside of
the investigation area and this land should be rural in	residential instead.
* Question the accuracy of the flood controls.	
PO Box 33042, Domain * Request that commercial uses be extended accros	ss GV Hwy to the frontage between the paceway and Sevens Creek.
	properly determine the buffer distances required around the paceway.
	lies) from the racecourse have affected their amenity .
*Questions regarding the accuracy of the flood cont	
* Believe that the only flooding that has occurred wa	
12 Landowner 114 Stevedore Street Objection *Request that their land adjacent to the highway be	
TE LIGHTANTIES 1173 STEVENATE STEEL PARPORATE TROUBE BRID BRID BRID BRID BRID BRID BRID BRID	TOLUME COMMUNICATION
* Request that more land be zoned commercial for e	anuine related service
* Believe more shops, a medical centre, and a prima	
Would like to see all existing dwellings and sheds i	
13 Webb & Toll Surveyors Pty Ltd PO Box 416 Objection Request that the planning permit application for the	e caravan park on their land be considered once the masterplan is finalised.
* Support the proposed caravan park.	
* Request that more land be zoned commercial for e	
* Believe more shops, a medical centre, and a prima	
	r Equine-Related Rural Residential be considered on their land.
14 Landowner 100 River Road Objection * Request that the planning permit application for the	e caravan park on their land be considered once the masterplan is finalised.

				Trim No: M15/58016
				* Supports the general direction of the draft Masterplan.
				* Objects to the 'Recreational Equine Use' to the south of the Paceway. Requests that it be moved to the north of the Paceway
		1		or out of the precinct.
		1		* Objects to the buffer around the Paceway and request that it be removed.
		1		* Objects to the requirement for certain Rural Residential lots to be 'equine related'. Believe that this requirement is complicated,
		1		restrictive and lacking strategic justification.
		1		* Implies that other lands affected by flood controls have more intensive uses proposed, while their land (also affected by flood
				controls) is only suitable for 'Recreational Equine Uses'.
		7142 Goulburn Valley		* Question the accuracy of the flood controls in the precinct and request that a model of flood behaviour is undertaken.
15	Better Local Government Association Ltd	Highway	Objection	* Request that more land be zoned commercial for equine related services.
				* Complaints of nuisance (noise, dust, odour, light, flies) from the racecourse have affected their amenity.
		1		* Questions regarding the accuracy of the flood controls on the land.
		1		* Believe that the only flooding that has occurred was a result of the G-MW channel.
		1		* Request that the G-MW channel be repaired or piped to prevent further flooding.
		L		* Request that their land adjacent to the highway be rezoned commercial and the land at the east of their property be zoned
16 1	Landowner	18 Howe Street	Objection	rural residential.
				* Complaints of nuisance (noise, dust, odour, light, flies) from the racecourse have affected their amenity .
			1	* Questions regarding the accuracy of the flood controls on the land.
			1	* Believe that the only flooding that has occurred was a result of the G-MW channel.
			1	* Request that the G-MW channel be repaired or piped to prevent further flooding.
4.70	and deven as	42 D D	Ohionia	* Request that their land adjacent to the highway be rezoned commercial for equine related services and the land at the east of
171	Landowner	12 Dean Drive	Objection	their property be zoned rural residential.
				* Complaints of nuisance (noise, dust, odour, light, flies) from the racecourse have affected their amenity.
		1		* Questions regarding the accuracy of the flood controls on the land.
		1		* Believe that the only flooding that has occurred was a result of the G-MW channel.
		1		* Request that the G-MW channel be repaired or piped to prevent further flooding.
				* Request that their land adjacent to the highway be rezoned commercial for equine related services and the land at the east of
181	Landowner	10 Sidebottom Road	Objection	their property be zoned rural residential.
				* Believe that more land be zoned Commercial for a supermarket, shops, a medical centre and a school in the northwest portion of the precinct.
19	Landowner	6 Sutton Street	Objection	* Question the accuracy of the current flood controls.
_				
- 1		1		
20 1	andowner		Objection	* Believe that all land designated 'Recreational Equine Use' be zoned 'Commercial use' or 'Rural Living'.
	.andowner .andowner	760 Archer Road	Objection Objection	* Request that existing property boundaries and all existing buildings are shown on the proposed Masterplan.
		760 Archer Road		* Request that existing property boundaries and all existing buildings are shown on the proposed Masterplan. * Believes that Low Density Residential zoning should be extended from the land to the West of Archer Road to the land to the
		760 Archer Road		* Request that existing property boundaries and all existing buildings are shown on the proposed Masterplan. * Believes that Low Density Residential zoning should be extended from the land to the West of Archer Road to the land to the East of Archer Road.
		760 Archer Road		* Request that existing property boundaries and all existing buildings are shown on the proposed Masterplan. * Believes that Low Density Residential zoning should be extended from the land to the West of Archer Road to the land to the
21 1		760 Archer Road 7550 Melbourne Road		* Request that existing property boundaries and all existing buildings are shown on the proposed Masterplan. * Believes that Low Density Residential zoning should be extended from the land to the West of Archer Road to the land to the East of Archer Road. * Believes that the Shepparton Pony Club needs land in the precinct. * Complaints of nuisance (noise, dust, odour, light, flies) from the racecourse have affected their amenity.
21 1	Landowner		Objection	* Request that existing property boundaries and all existing buildings are shown on the proposed Masterplan. * Believes that Low Density Residential zoning should be extended from the land to the West of Archer Road to the land to the East of Archer Road. * Believes that the Shepparton Pony Club needs land in the precinct. * Complaints of nuisance (noise, dust, odour, light, flies) from the racecourse have affected their amenity. * Questions regarding the accuracy of the flood controls on the land.
21 1	Landowner		Objection	* Request that existing property boundaries and all existing buildings are shown on the proposed Masterplan. * Believes that Low Density Residential zoning should be extended from the land to the West of Archer Road to the land to the East of Archer Road. * Believes that the Shepparton Pony Club needs land in the precinct. * Complaints of nuisance (noise, dust, odour, light, flies) from the racecourse have affected their amenity.
21 1	Landowner		Objection	*Request that existing property boundaries and all existing buildings are shown on the proposed Masterplan. *Believes that Low Density Residential zoning should be extended from the land to the West of Archer Road to the land to the East of Archer Road. *Believes that the Shepparton Pony Club needs land in the precinct. *Complaints of nuisance (noise, dust, odour, light, flies) from the racecourse have affected their amenity. *Questions regarding the accuracy of the flood controls on the land. *Believe that the only flooding that has occurred was a result of the G-MW channel. *Request that the G-MW channel be repaired or piped to prevent further flooding.
21 1	Landowner		Objection	* Request that existing property boundaries and all existing buildings are shown on the proposed Masterplan. * Believes that Low Density Residential zoning should be extended from the land to the West of Archer Road to the land to the East of Archer Road. * Believes that the Shepparton Pony Club needs land in the precinct. * Complaints of nuisance (noise, dust, odour, light, flies) from the racecourse have affected their amenity. * Questions regarding the accuracy of the flood controls on the land. * Believe that the only flooding that has occurred was a result of the G-MW channel.
21 1	Landowner		Objection	*Request that existing property boundaries and all existing buildings are shown on the proposed Masterplan. *Believes that Low Density Residential zoning should be extended from the land to the West of Archer Road to the land to the East of Archer Road. *Believes that the Shepparton Pony Club needs land in the precinct. *Complaints of nuisance (noise, dust, odour, light, flies) from the racecourse have affected their amenity. *Questions regarding the accuracy of the flood controls on the land. *Believe that the only flooding that has occurred was a result of the G-MW channel. *Request that the G-MW channel be repaired or piped to prevent further flooding.
21 1	Landowner		Objection	*Request that existing property boundaries and all existing buildings are shown on the proposed Masterplan. *Believes that Low Density Residential zoning should be extended from the land to the West of Archer Road to the land to the East of Archer Road. *Believes that the Shepparton Pony Club needs land in the precinct. *Complaints of nuisance (noise, dust, odour, light, files) from the racecourse have affected their amenity. *Questions regarding the accuracy of the flood controls on the land. *Request that the only flooding that has occurred was a result of the G-MW channel. *Request that the G-MW channel be repaired or piped to prevent further flooding. *Request that their fand to the south of the Paceway be rezoned commercial for equine related services and the fand at the east of their property be zoned rural residential. *Questions regarding the accuracy of the flood controls on the land.
21 1	Landowner Landowner	7550 Melbourne Road	Objection	* Request that existing property boundaries and all existing buildings are shown on the proposed Masterplan. * Believes that Low Density Residential zoning should be extended from the land to the West of Archer Road to the land to the East of Archer Road. * Believes that the Shepparton Pony Club needs land in the precinct. * Complaints of nuisance (noise, dust, odour, light, files) from the racecourse have affected their amenity. * Questions regarding the accuracy of the flood controls on the land. * Believe that the only flooding that has occurred was a result of the G-MW channel. * Request that the G-MW channel be repaired or piped to prevent further flooding. * Request that their fand to the south of the Paceway be rezoned commercial for equine related services and the land at the east of their property be zoned rural residential.
21 1	Landowner Landowner	7550 Melbourne Road	Objection	*Request that existing property boundaries and all existing buildings are shown on the proposed Masterplan. *Believes that Low Density Residential zoning should be extended from the land to the West of Archer Road to the land to the East of Archer Road. *Believes that the Shepparton Pony Club needs land in the precinct. *Complaints of nuisance (noise, dust, odour, light, files) from the racecourse have affected their amenity. *Questions regarding the accuracy of the flood controls on the land. *Request that the only flooding that has occurred was a result of the G-MW channel. *Request that the G-MW channel be repaired or piped to prevent further flooding. *Request that their fand to the south of the Paceway be rezoned commercial for equine related services and the fand at the east of their property be zoned rural residential. *Questions regarding the accuracy of the flood controls on the land.
21 1	Landowner Landowner	7550 Melbourne Road	Objection	*Request that existing property boundaries and all existing buildings are shown on the proposed Masterplan. *Believes that Low Density Residential zoning should be extended from the land to the West of Archer Road to the land to the East of Archer Road. *Believes that the Shepparton Pony Club needs land in the precinct. *Complaints of nuisance (noise, dust, odour, light, flies) from the racecourse have affected their amenity. *Questions regarding the accuracy of the flood controls on the land. *Request that the only flooding that has occurred was a result of the G-MW channel. *Request that the G-MW channel be repaired or piped to prevent further flooding. *Request that their fand to the south of the Paceway be rezoned commercial for equine related services and the land at the east of their property be zoned rural residential. *Questions regarding the accuracy of the flood controls on the land. *Believe that the only flooding that has occurred was a result of the G-MW channel.
21 1	Landowner Landowner	7550 Melbourne Road	Objection	*Request that existing property boundaries and all existing buildings are shown on the proposed Masterplan. *Believes that Low Density Residential zoning should be extended from the land to the West of Archer Road to the land to the East of Archer Road. *Believes that the Shepparton Pony Club needs land in the precinct. *Complaints of nuisance (noise, dust, odour, light, flies) from the racecourse have affected their amenity. *Questions regarding the accuracy of the flood controls on the land. *Believe that the only flooding that has occurred was a result of the G-MW channel. *Request that the G-MW channel be repaired or piped to prevent further flooding. *Request that their land to the south of the Paceway be rezoned commercial for equine related services and the land at the east of their property be zoned rural residential. *Questions regarding the accuracy of the flood controls on the land. *Believe that the only flooding that has occurred was a result of the G-MW channel. *Request that the G-MW channel be repaired or piped to prevent further flooding.
21 1	Landowner Landowner	7550 Melbourne Road	Objection	*Request that existing property boundaries and all existing buildings are shown on the proposed Masterplan. *Bolieves that Low Density Residential zoning should be extended from the land to the West of Archer Road. *Believes that the Shepparton Pony Club needs land in the precinct. *Complaints of nuisance (noise, dust, odour, light, files) from the racecourse have affected their amenity. *Questions regarding the accuracy of the flood controls on the land. *Believe that the only flooding that has occurred was a result of the G-MW channel. *Request that the G-MW channel be repaired or piped to prevent further flooding. *Request that their fand to the south of the Paceway be rezoned commercial for equine related services and the fand at the east of their property be zoned rural residential. *Questions regarding the accuracy of the flood controls on the land. *Believe that the only flooding that has occurred was a result of the G-MW channel. *Request that the G-MW channel be repaired or piped to prevent further flooding. *Request that the infand adjacent to the highway be rezoned commercial for equine related services and the land at the east of
21 1 22 1 23 1	Landowner Landowner VicRoads	7550 Melbourne Road 7550 Melbourne Road PO Box 135	Objection Objection Objection Support	*Request that existing property boundaries and all existing buildings are shown on the proposed Masterplan. *Bolieves that Low Density Residential zoning should be extended from the land to the West of Archer Road to the land to the East of Archer Road. *Believes that the Shepparton Pony Club needs land in the precinct. *Complaints of nuisance (noise, dust, odour, light, files) from the racecourse have affected their amenity. *Questions regarding the accuracy of the flood controls on the land. *Believe that the only flooding that has occurred was a result of the G-MW channel. *Request that the G-MW channel be repaired or piped to prevent further flooding. *Request that their fand to the south of the Paceway be rezoned commercial for equine related services and the fand at the east of their property be zoned rural residential. *Questions regarding the accuracy of the flood controls on the land. *Believe that the only flooding that has occurred was a result of the G-MW channel. *Request that the G-MW channel be repaired or piped to prevent further flooding. *Request that the individual controls on the land to the proposed that the proposed or piped to prevent further flooding. *Request that the g-MW channel be repaired or piped to prevent further flooding. *Request that the proposed upgrades to the intersection of GV Hwy and River Road for improved access.
21 1 22 1 23 1 24 1	Landowner Landowner Landowner	7550 Melbourne Road 7550 Melbourne Road	Objection Objection Objection	*Request that existing property boundaries and all existing buildings are shown on the proposed Masterplan. *Believes that Low Density Residential zoning should be extended from the land to the West of Archer Road to the land to the East of Archer Road. *Believes that the Shepparton Pony Club needs land in the precinct. *Complaints of nuisance (noise, dust, odour, light, flies) from the racecourse have affected their amenity. *Questions regarding the accuracy of the flood controls on the land. *Believe that the only flooding that has occurred was a result of the G-MW channel. *Request that the G-MW channel be repaired or piped to prevent further flooding. *Request that their land to the south of the Paceway be rezoned commercial for equine related services and the land at the east of their property be zoned rural residential. *Questions regarding the accuracy of the flood controls on the land. *Believe that the only flooding that has occurred was a result of the G-MW channel. *Request that the G-MW channel be repaired or piped to prevent further flooding. *Request that their land adjacent to the highway be rezoned commercial for equine related services and the land at the east of their property be zoned rural residential.

ArA Gloup

APA GasNet Australia (Operations) Pty Limited ACN 083 009 278

180 Greens Road Dandenong VIC 3175 PO Box 4204 Dandenong South VIC 3164 P: 61 3 9797 5222 F: 61 3 9797 5295 www.apa.com.au

BY EMAIL

8 October 2015

APA Ref: *APA43059.2* Your Reference: *M15/50600*

Mr. Ian Boyle Greater Shepparton City Council Locked Bag 1000 SHEPPARTON VIC 3632

Email to: Ian.Boyle@shepparton.vic.gov.au

Dear Ian,

RE: GOULBURN VALLEY EQUINE AND GREYHOUND RACING PRECINCT- FEASIBILITY STUDY & MASTERPLAN- DRAFT REPORT

Thank you for the meeting at Council Officers dated 11 September 2015, regarding the Racing Precinct Feasibility Study & Master Plan draft report (Urban Enterprise, May 2015). The project was initially referred to APA GasNet (herein APA) for comment in relation to the APA's pipeline asset (see Figure 1), managed under the *Pipelines Act 2005* (Vic) and the *Australian Standards 2885 (AS2885) for Pipelines – Gas and Liquid Petroleum (the Standards)*.

APA GasNet would like to formally respond to the results from discussions between Council and APA's Land Agent during the meeting. The meeting was held to go through APA's comments and recommendations made in its response 19 August 2015.

In APA's previous response dated 23 January 2015, APA has included attachments indicating the legislative requirements of development within the vicinity of its high pressure gas pipeline. These three attachments are still relevant and include:

- APA GasNet's Guidelines
- AS2885, Part 1, Clause 4.3.4 Primary Location Classification
- AS2885, Part 1, Clause 4.7.4 Change of Location Class

From the information supplied during the meeting (11 September, 2015), APA would like to express that the proposed Goulburn Valley Harness & Greyhound Racing Precinct will still impact on the APA assets due to the proposed land uses with the study area. APA has the following clarified comments on the proposal as an outcome of the meeting:

- Due to the change in land use and in accordance with Australian Standards 2885 (AS2885) for Pipelines Gas and Liquid Petroleum (Part 1), explicitly addressed in Clause 4.7.4 & 4.7.3 (Appendix 2 & 3) the development is subject to a mandatory Safety Management Study (SMS) (APA, 19/08/15);
 - This comment is still relevant and a mandatory Safety Management Study is still required under the Standards

ALY OLOUP

- The Rural Equine Living Area, Equestrian & Pony Club Houses and the Recreational Equine Use areas annotated on the master plan appear to be within the measurement length of the pipeline and could potentially be classified as an area of congregation and potentially a sensitive use under the Standards. Such land uses should be located outside of the pipeline's measurement length (APA, 19/08/15)
 - APA through discussions with Council can confirm that the Rural Equine Living Area will not be classified as a sensitive land use. The equestrian & Pony Club Houses and the Recreational Equine Use area land uses will be classified as a sensitive use, however; on the provision a 'Safety Management Study' be completed, has no objection to the masterplan and feasibility study.
- The current Goulburn Valley Harness & Greyhound Racing Precinct Feasibility Study & Master Plan draft report (Urban Enterprise, May 2015) does not make any mention of sensitive uses under the Australian Standard AS2885-2012 and the APA GasNet Tatura to Kyabram (PL132) high pressure gas pipeline and associated measurement length. The Feasibility Study should directly mention the pipeline and the issues surrounding the development proposed within the measurement length. The development of sensitive activities and land uses within the measurement length of the pipeline must be taken into account to ensure all relevant standards are satisfied, protecting life and property in the future (APA, 19/08/15).
 - APA still recommends the documents reference the high pressure gas transmission pipeline.
- The Master Plan (Figure 2) does not indicate the location of the APA high pressure gas pipeline, its easement or associated measurement length. These should be specifically annotated on the plan.
 - APA still recommends the Master Plan (Figure 2) makes reference of the high pressure gas transmission pipeline.
- The masterplan indicates that APA's significant High Pressure Gas Transmission Pipeline and 20 metre easement have individual private property allotments. The masterplan incorporates Low density Residential, Rural Residential and Rural Equine Living zones over the easement. It is important to note that the current easement must not be split up into numerous different titles and allotments which would increase the cost, time and resources required by pipeline licensee's to manage the asset in compliance with the Act and the Standards. In addition, splitting existing easement up into multiple ownership increases the risk/threat to pipeline assets. The final detailed development plan must be assessed and approved by APA prior to its adoption.
- When designing new developments around APA infrastructure it is important that APA is not limited in its ability to maintain and manage its easement and high pressure gas transmission pipelines. Examples of approved residential land uses adjacent to high pressure gas pipeline infrastructure can be found in Figures 3 & 4.
- APA would like to inform Council that APT O&M Services Pty Ltd (APA Group Networks), another APA Group subsidiary, manages and operates the gas distribution assets on behalf of Australian Gas Networks (formerly Envestra). AGN own a transmission pipeline that runs north south along Archer Road. This asset may be impacted by the proposed drainage infrastructure located in the north east section of the study area. Referral should be made to APA Group Networks for any recommendations they may wish to provide.

It is recommended that Greater Shepparton City Council Officers and/or design engineers have ongoing correspondence with APA GasNet in the future to discuss the scope of issues relating to the detailed designs of the development around APA GasNet infrastructure to ensure its assets are thoroughly protected and the threat to the pipeline is not increased.

For any further enquiries relating to this submission please feel free to contact APA GasNet's Heritage, Environment and Lands Team on (03) 9797 5118 or (03) 9797 5265 or by email helm@apa.com.au.

Yours faithfully,

LACHLAN MARSHALL LAND AGENT- VICTORIA

- Figure 1: APA pipeline T71 Tatura to Kyabram (PL132) high pressure gas pipeline and associated measurement length.
- Figure 2: Proposed Shepparton Racing Precinct Master Plan.
- Figure 3: Approved residential land use/subdivision adjacent to high pressure gas pipeline infrastructure- Example 1.
- Figure 4: Approved residential land use/subdivision adjacent to high pressure gas pipeline infrastructure- Example 2.

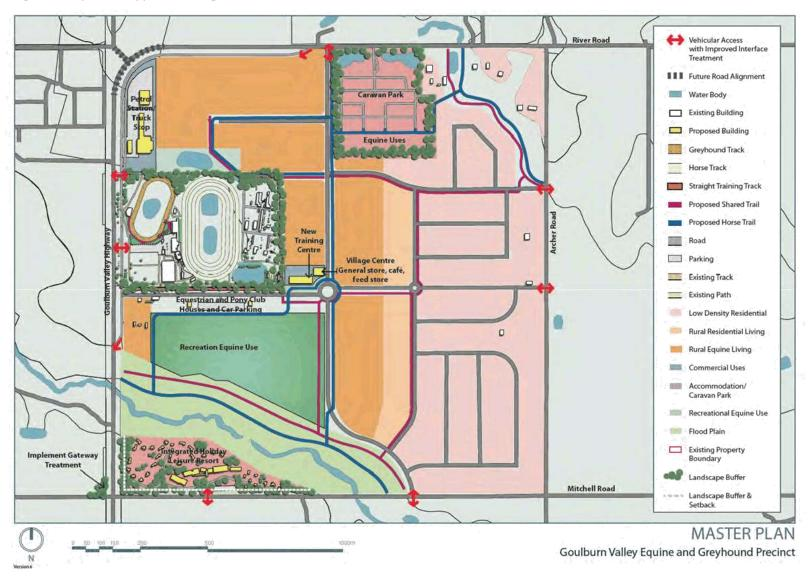


Figure 1: APA pipeline T71 Tatura to Kyabram (PL132) high pressure gas pipeline and associated measurement length.



ALV GLORA

Figure 2: Proposed Shepparton Racing Precinct Master Plan.



ALV GIORA

Figure 3: Approved residential land use/subdivision adjacent to high pressure gas pipeline infrastructure- Example 1.



LEGEND

Pipeline Alignment- RED

Easement Boundaries- YELLOW

ALV OLORA

Figure 4: Approved residential land use/subdivision adjacent to high pressure gas pipeline infrastructure- Example 2.



LEGEND

Pipeline Alignment- RED

Easement Boundaries- YELLOW



CONSULTANTS: ACOUSTICS, NOISE & VIBRATION CONTR

A.C.N. 005 446 5 ABN 44 445 257 2

WATSON MOSS GROWCOTT acoustics ptyl SUITE 7, 696 HIGH STREET, KEW EA VICTORIA, AUSTRALIA 31 TELEPHONE: (03) 9859 94 FACSIMILE: (03) 9859 55 EMAIL: reception@wmgacoustics.com. PO BOX 201, KEW EAST, 31

GOULBURN VALLEY EQUINE & GREYHOUND PRECINCT MASTER PLAN

Consideration of Noise Emission to Proposed Future Residential Areas

Prepared for: Greater Shepparton City Council 90 Welsford Street Shepparton VIC 3632

> Ref. 11785-2ng.docx 19 May 2016





CONSULTANTS: ACOUSTICS, NOISE & VIBRATION CONTRO

A.C.N. 005 446 5 ABN 44 445 257 2

TABLE OF CONTENTS

1.	INTRODUCTION	3
2.	NOISE ASSESSMENT TERMINOLOGY	4
3.	SUBJECT SITE AND SURROUNDS	4
4. PO	AMBIENT BACKGROUND NOISE LEVELS IN THE VICINITY OF RESIDENTIAL LOCATIONS TENTIALLY AFFECTED BY NOISE EMISSION FROM THE SUBJECT SITE	
5.	CONSIDERATION OF NOISE LEVEL OBJECTIVES AT RESIDENTIAL RECEPTORS	5
6.	SITE NOISE MEASUREMENTS	8
6	6.1 Greyhound Racing	8
6	6.2 Harness Racing	8
7.	PREDICTED NOISE LEVELS DUE TO NOISE EMISSION FROM THE SUBJECT SITE	9
7	7.1 Noise Prediction Methodology	9
7	7.2 Noise Prediction Results	9
8.	NOISE CONTROL MEASURES	17
9.	OVERVIEW	18
	PENDIX ONE: SITE LAYOUT PLAN SHOWING GOULBURN VALLEY HARNESS AND REYHOUND RACING PRECINCT AND INVESTIGATION AREA	19
API	PENDIX TWO: AERIAL PHOTO ILLUSTRATING AMBIENT NOISE MONITORING LOCATION 20	S
API	PENDIX THREE: EPA NOISE CONTROL GUIDELINES Publication 1254 October 2008	21



CONSULTANTS: ACOUSTICS, NOISE & VIBRATION CONTRO

A.C.N. 005 446 5 ABN 44 445 257 2

1. INTRODUCTION

Greater Shepparton City Council is preparing a Master Plan for the Goulburn Valley Harness and Greyhound Racing Precinct and Investigation Area in Kialla, south of Shepparton, bounded by the Goulburn Valley Highway, River Road, Archer Road and Mitchell Road.

WMG Acoustics Pty Ltd has been requested to conduct an assessment of noise emission from the Harness and Greyhound Racing Precinct to the remainder of the investigation area. The purpose of the noise emission investigation is to ensure that adverse noise impacts on areas developed for residential purposes do not occur, and in turn to ensure that the viability of the Harness and Greyhound Racing Precinct is not threatened by complaints regarding noise emission from future residents of the investigation area.

The public address system at the harness racing facility is responsible for the highest level of audible noise emission beyond the boundaries of the racing precinct. The greyhound racing public address system is lower powered, producing sufficient level to be audible at the track, but not to generate audible off-site noise.

The only other noise sources that are clearly audible off-site are two generator sets, but noise emission from these is only audible in a relatively localised area north of the area between the two tracks.

Other sources such as vehicles driving around the tracks (tractors and trucks preparing the track, ambulance) and the greyhound lure are occasionally audible off-site at some locations, but not consistently audible enough to require specific consideration.

This report covers the following aspects:

- Consideration of appropriate noise level objectives for residential and equine related residential development in the investigation area.
- An overview of the findings of site investigations into noise emission from harness and greyhound racing events held at the precinct and ambient background levels in the investigation area.
- Prediction of resultant Public Address system noise levels in the investigation area using a
 three dimensional noise modelling software package, for the PA system as it presently exists
 and for a modified system providing sufficient audio coverage for the effective conduct of
 racing but less off-site noise emission.
- Recommendations to maximise the extent of residential development in the investigation area without resulting in adverse noise impacts on future residents or future constraints on the racing precinct arising from residential noise impacts.

Page

3





A.C.N. 005 446 5 ABN 44 445 257 2

2. NOISE ASSESSMENT TERMINOLOGY

The following terms are used in this report:

- dB(A) Decibels recorded on a sound level meter, which has had its frequency response modified electronically to an international standard, to quantify the average human loudness response to sounds of different character.
- L₉₀ the level exceeded for 90% of the measurement period, which is representative of the typical lower levels in a varying noise environment. It is the noise measure defined by the EPA as the measure of the background noise level to use in determining recommended maximum noise levels.
- Leq the equivalent continuous level that would have the same total acoustic energy over the measurement period as the actual varying noise level under consideration. It is the noise measure defined by the EPA as the measure of noise emission to use in assessing compliance with recommended maximum noise levels.

In short, L₉₀ is the measure of background noise (in the absence of the noise under investigation or other intrusive noises) used in determining recommended maximum noise levels, and L_{eq} is the measure of noise emission used in assessing compliance with recommended maximum noise levels.

SUBJECT SITE AND SURROUNDS

The Goulburn Valley Harness and Greyhound Racing Precinct and Investigation Area is illustrated in the Plan attached at Appendix One.

4. AMBIENT BACKGROUND NOISE LEVELS IN THE VICINITY OF RESIDENTIAL LOCATIONS POTENTIALLY AFFECTED BY NOISE EMISSION FROM THE SUBJECT SITE

Unattended noise loggers were installed at two locations within the precinct area to monitor the ambient background level to assist in placing noise emission from the racing facilities in context. These locations are indicated on the aerial photo in Appendix Two. Noise monitoring occurred from 9 to 14 November 2015 at both locations.

Given that racing events occur during the day, evening and night periods on different occasions, it is the evening/night period that has the greatest potential to impact on future residents so this has been the focus of attention in this study.

Evening/night events typically run from approximately 6.30pm to approximately 11.00pm.

Ambient background levels were averaged over the period 6.30-11.00 pm at both locations, with the lowest average result during the monitoring period being 43dB(A) L₉₀ at logger location 1 and 40dB(A) L₉₀ at logger location 2.

Page





A.C.N. 005 446 5 ABN 44 445 257 2

5. CONSIDERATION OF NOISE LEVEL OBJECTIVES AT RESIDENTIAL RECEPTORS

There is no clear-cut State Policy limit for Public Address (PA) system noise on which to base decisions regarding the spread of noise around the precinct within the investigation area in relation to planning for residential development in the area. Therefore, consideration has been given to a number of sources of guidance in developing a framework for noise emission and resultant levels at different residential categories.

It was observed that for each harness race there were typically pre-race announcements about 5 minutes before the race with another announcement giving final odds about 2 minutes before the race, the race call and another announcement after the race confirming results.

The total duration of announcements was typically found to be in the range 8-9 minutes per race, with races occurring approximately every 30 minutes and an event comprising typically 10 races. This totals 80-90 minutes of announcements over an event duration of approximately 5 hours.

The non-continuous nature of the noise emission is relevant, as is the fact that there are only approximately 20-25 night/twilight harness events at the venue per year. Therefore the noise emission is far from continuous and the resultant off-site level is dependent on the weather conditions prevailing during an event, which will vary. These factors mitigate against the impact of noise emission.

A factor that would contribute to the potential for annoyance on the other hand, is the fact that the PA announcements are spoken words, which would be more noticeable and potentially annoying than a constant unidentifiable noise of the same overall level.

The harness and greyhound racing precinct occupies land zoned SUZ4. The definition of SUZ4 includes the following in relation to use of the land:

Amenity of the neighbourhood

A use must not detrimentally affect the amenity of the neighbourhood, including through the emission of noise:

- Noise emission levels must not exceed the following levels:
 - Public Address Systems 55dB(A) Leq.
 - Music or Concerts 65dB(A) L_{eq} measured outside any residential property.

Indications are that the facility complies with this requirement for the Public Address system at present as it only applies at noise sensitive premises, that is, residential dwellings, of which there are few in the investigation area.

The Planning Permit for the use includes a Condition that refers to compliance with SEPP N-2, and the noise limit for outdoor venues under SEPP N-2, applicable to music, is 65dB(A) Leq as identified in the SUZ4 definition.

Page





A.C.N. 005 446 5 ABN 44 445 257 2

65dB(A) Leq is a relatively high noise level, a reflection of the fact that the outdoor venue noise limit under SEPP N-2 relates to an outdoor venue having no more than 6 'concerts' or events per year. Events typically happening twice a month, which appears to be the typical frequency of occurrence of night harness racing, would need to be at lower levels than concerts occurring only up to 6 times per year in order to avoid attracting complaints from people expecting normal residential amenity.

The fact that the way the Permit is worded and interpreted means that relatively high noise levels are allowed by the Permit at residential premises has not been an issue as there are relatively few residential premises in the vicinity of the facility, but this could change in future with residential development.

An event at an outdoor venue is only counted as a 'concert' under SEPP N-2 if the effective noise level exceeds 55dB(A) Leq outdoors at a measurement point in a noise sensitive area. This level is consistent with the 55dB(A) referred to in the definition of SUZ for PA system noise.

55dB(A) as a reasonable target for events occurring approximately 20-25 times per year during the evening, however, this is still a prominent level and the acceptability of it to residents would depend on the expectations of those residents.

Residents in the vicinity of a racing venue who have an expectation of some noise impacts from that venue may well find up to 55dB(A) L_{eq} occurring for a cumulative total of up to an hour and a half per evening on approximately 20-25 evenings per year acceptable.

However, residents with a more purely 'residential amenity' expectation may not be satisfied by such levels. Therefore further consideration has been given to lower levels based on the EPA approach to general commercial, industrial and trade noise.

NOISE FROM INDUSTRY IN REGIONAL VICTORIA Recommended Maximum Noise Levels from Commerce, Industry and Trade Premises in Regional Victoria (NIRV) is the assessment framework for general noise emission to residential premises in regional Victoria.

Voices and noise from sporting events are not assessed by the NIRV guidelines, but it is considered useful to at least look at what the NIRV Recommended Maximum Noise Levels (RMNLs) would be in defining the extent of future residential development with an objective of avoiding adverse noise outcomes and land use conflict.

Recommended Maximum Noise Levels are determined under NIRV principally based on planning scheme zonings, with secondary consideration given to background levels in some circumstances. For a noise source in a Special Use Zone and a receptor in a Residential Zone, the zone RMNL for the evening period is 45dB(A).

NIRV includes some other subtleties in the derivation of RMNLs, but the lowest measured background level of 40dB(A) L₉₀ during the evening period is consistent with the 45dB(A) Recommended Maximum Noise Level without pursuing other factors.

Page





A.C.N. 005 446 5 ABN 44 445 257 2

The EPA-defined 'evening' period ends at 10pm and the last race is typically at more like 11pm, but considering the evening period NIRV RMNL is appropriate to the 'evening' nature of the event as it does not continue into the night beyond 11pm and only occurs a small number of times per month.

It is considered that 45dB(A) would represent a level consistent with a purely 'residential' expectation of amenity, as distinct from residents who have chosen to occupy land with a zoning of Equine Related Rural Living, where a level of up to 55dB(A) is considered to be reasonable.

Therefore, the following is proposed as a reasonable framework for considering the development of residential uses within the investigation area:

- <45dB(A) Leq during use of Public Address system: Rural Living or Low Density Residential;
- 45dB(A) to 55dB(A) Leq during use of Public Address: Equine Related Rural Living; and
- >55dB(A) Leq during use of Public Address: Non-Sensitive land uses.

The EPA NOISE CONTROL GUIDELINES (Publication 1254, October 2008) also contain guidance regarding noise due to PA systems in Section 13 'PUBLIC ADDRESS SYSTEMS'. The full PA section of EPA Publication 1254 is attached at Appendix Three.

The Guidelines have as an objective PA system noise intrusion of not more than 5 dB(A) above background at any affected residences or other noise-sensitive locations. This is consistent with an objective of 45 dB(A) L_{eq} with a measured background level during the operational period of 40 dB(A) L_{eq}.

The Guidelines suggest that corrections for tonal or impulsive noise usually are not necessary, and a further tolerance of up to 5 dB(A) may be allowed for unique or very infrequent activities with recognised social merit. This is consistent with allowing an additional 5 dB(A) for 'Equine Related Rural Living' in the context of the racing precinct, compared with Rural Living or Low Density Residential.

According to the Guidelines, amplifier level settings must be minimised whilst ensuring conveyance of information to audience or participants is adequate. The Guidelines note that restrictions on the times of use of public address systems should be considered, and noise from PA systems must not be audible inside a residential dwelling during normal sleeping hours.

Page



A.C.N. 005 446 5 ABN 44 445 257 2

SITE NOISE MEASUREMENTS

6.1 GREYHOUND RACING

A visit was made to the site and surrounds on the night of Monday 9 November 2015 to measure noise levels during a greyhound racing event. Weather conditions on the night of the visit were dry and calm, suitable for outdoor noise measurements.

Noise associated with the event was found to be localised and neither consistently audible nor measurable outside the racing precinct. A brief measurement during a lull in highway noise was possible just outside the southern boundary of the precinct due south of the track, where the PA system noise level was 51-52dB(A) Leq.

At the track, PA system noise levels were found to be up to 69dB(A) Leq at a distance 20m from the loudspeakers.

The generator set noise level was found to be 62dB(A) at 20m, but this reduced to 50dB(A) at the precinct boundary.

Overall, noise emission from greyhound racing was found to not present any constraints regarding the future development being considered within the investigation area.

6.2 HARNESS RACING

A visit was made to the site and surrounds on the night of Monday 14 November 2015 to measure noise levels during a harness racing event.

Actual weather conditions during the evening proved to be significantly windier than forecast, making it impossible to reliably measure off-site noise levels despite it being apparent that the PA system loudspeakers were generating significantly higher levels than the greyhound track loudspeakers.

The larger loudspeakers at the harness racing track were generating levels of 72-73dB(A) L_{eq} at a distance of 60m from the loudspeaker. This is equivalent to 82dB(A) L_{eq} at a distance of 20m, 13dB(A) higher than the greyhound track loudspeakers. To put this in context, a difference of 10dB(A) is usually considered to represent a doubling of perceived loudness.

Due to the weather conditions, the focus for the evening became measuring loudspeaker source noise levels close to the speakers to allow off-site noise levels to be calculated using noise modelling software, the results of which are the subject of the following section.

Page





A.C.N. 005 446 5 ABN 44 445 257 2

7. PREDICTED NOISE LEVELS DUE TO NOISE EMISSION FROM THE SUBJECT SITE

7.1 Noise Prediction Methodology

Modeling of operational noise emissions has been conducted using the Australian developed computer software package known as the Environmental Noise Model (ENM). The ENM package, which runs in a 3 dimensional environment, has been successfully used to model noise emissions from sites at numerous locations within Victoria.

The noise modelling has allowed for the effects of light breezes from the noise sources to the investigation area enhancing sound propagation. Under other conditions, the resultant noise levels would be lower than predicted on this basis.

Apart from the reduction of sound due to distance and atmospheric effects, sound attenuation results from acoustic shielding. The model included solid fences and buildings within the precinct.

The model used as input the sound power level for 19 loudspeakers at the harness racing facility, based on the noise measurements conducted during the site visit

7.2 Noise Prediction Results

Modelling was initially conducted using the output of the loudspeakers as they presently exist for a range of breeze conditions with the potential to enhance sound propagation towards the investigation area.

Critical wind conditions for sound propagation are a light breeze only, up to approximately 10kph. Stronger winds also enhance sound propagation, but they increase the ambient background level significantly, reducing audibility of the sound in question.

The outputs of noise contour modelling for calm conditions and range of breeze conditions from southerly through westerly to northerly appear below superimposed over a plan of the development being considered for the investigation area.

Page



A.C.N. 005 446 5 ABN 44 445 257 2

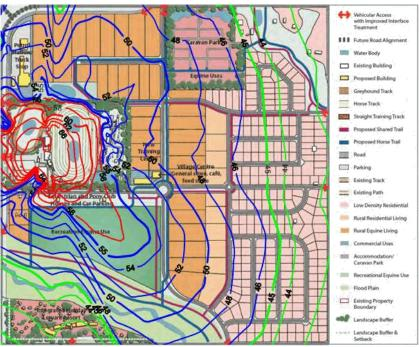


Figure One: PA system dB(A) Leq. Calm conditions, existing loudspeakers.

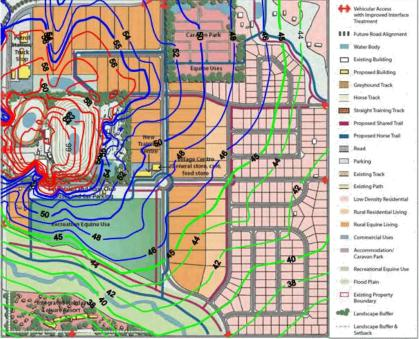


Figure Two: PA system dB(A) Leq. Southerly breeze, 10kph, existing loudspeakers.



A.C.N. 005 446 5 ABN 44 445 257 2

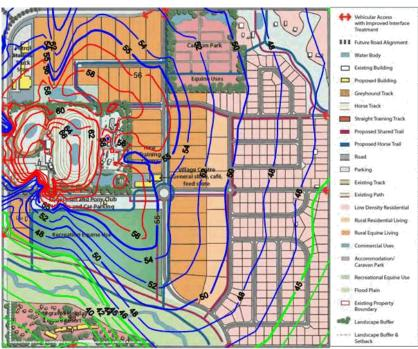


Figure Three: PA system dB(A) Leq. South westerly breeze, 10kph, existing loudspeakers.

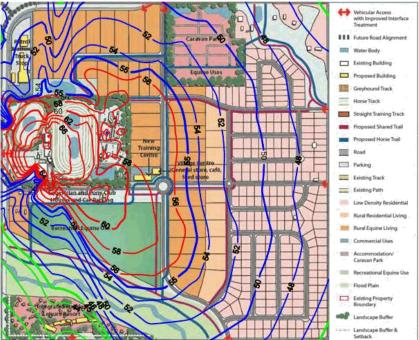


Figure Four: PA system dB(A) L_{eq}. Westerly breeze, 10kph, existing loudspeakers.



A.C.N. 005 446 5 ABN 44 445 257 2

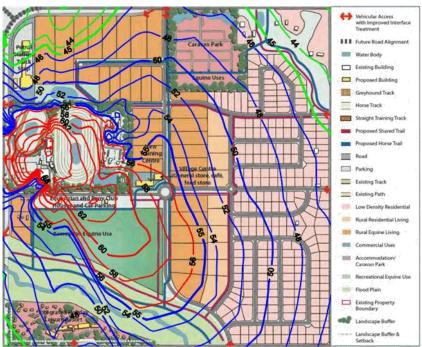


Figure Five: PA system dB(A) Leq. North westerly breeze, 10kph, existing loudspeakers.

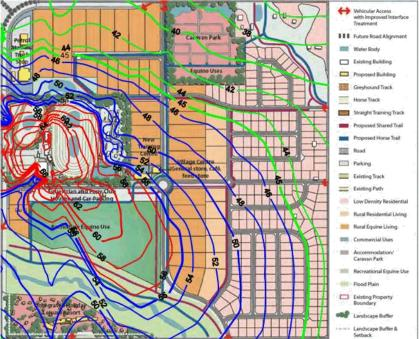


Figure Six: PA system dB(A) Leq. Northerly breeze, 10kph, existing loudspeakers.

Page



A.C.N. 005 446 5 ABN 44 445 257 2

The noise modelling results therefore show:

- resultant noise levels exceeding 45dB(A) L_{eq} during use of Public Address system in areas currently being considered for Rural Living or Low Density Residential use; and
- resultant noise levels exceeding 55dB(A) L_{eq} during use of Public Address in areas currently being considered for Equine Related Rural Living use.

If accepted, the extent of the PA noise levels higher than the adopted framework levels would substantially limit the extent of residential development currently being considered in the investigation area.

Given that PA levels within the harness racing facility were observed to be higher than required for effective communication, this provides scope to reduce the output of loudspeakers to reduce noise emission beyond the racing precinct boundaries, while maintaining effective communication locally at the harness track and immediate vicinity.

Contact has been made with the company responsible for the PA system at the racing precinct and modifications to the PA system developed, which will reduce off-site noise emission, maintain adequate communication at the facility and reduce power consumption.

The PA system modifications proposed, which have been accepted by the racing club, are:

- Turned the two long throw speakers that point west down by about 15dB as they did not need
 to emit such a high level and are on a separate circuit to the rest of the speakers.
- Replace the three long throw speakers facing east and south east with short throw speakers, probably angled down a bit more. These are also expected to reduce sound power output by at least 15dB(A).
- Add a switch so that the 6 loudspeakers in the north-south grandstand along the finish straight
 do not operate for all except one event per year, which is the only time they are required.

The source files in the noise model were modified to reflect these changes and the model re-run, with the results set out below.

Page



A.C.N. 005 446 5 ABN 44 445 257 2

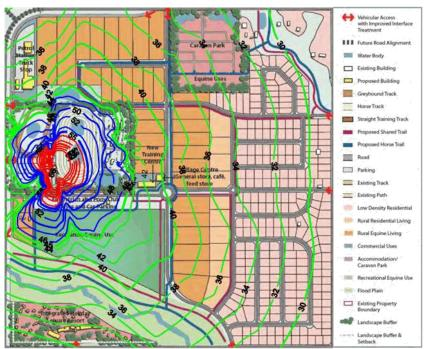


Figure Seven: PA system dB(A) Leq. Calm conditions, modified loudspeakers.

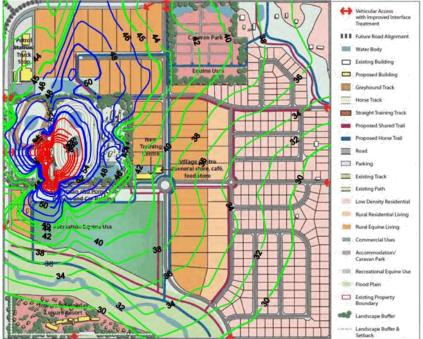


Figure Eight: PA system dB(A) Leq. Southerly breeze, 10kph, modified loudspeakers.



A.C.N. 005 446 5 ABN 44 445 257 2

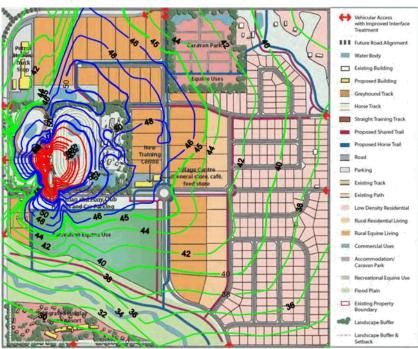


Figure Nine: PA system dB(A) Leq. South westerly breeze, 10kph, modified loudspeakers.

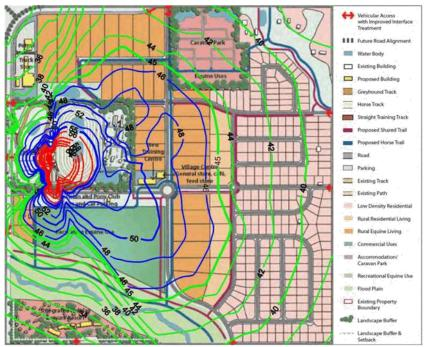


Figure Ten: PA system dB(A) Leq. Westerly breeze, 10kph, modified loudspeakers.

Page





A.C.N. 005 446 5 ABN 44 445 257 2

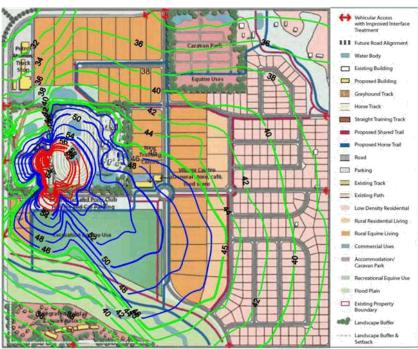


Figure Eleven: PA system dB(A) Leq. North westerly breeze, 10kph, modified loudspeakers.

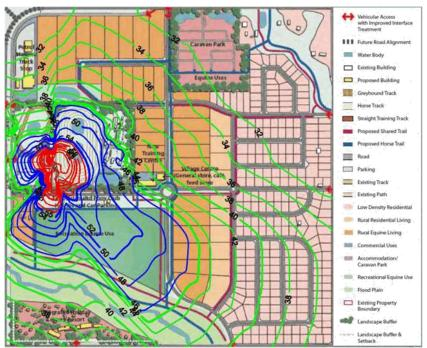


Figure Twelve: PA system dB(A) Leq. Northerly breeze, 10kph, modified loudspeakers.



A.C.N. 005 446 5 ABN 44 445 257 2

The noise contour plots indicate achievement of the suggested framework for PA system noise emission under all conditions with the exception of:

- Predicted noise levels up to 46dB(A) L_{eq} at the proposed caravan park under south westerly breeze conditions. This is considered to be of negligible significance, particularly in view of the transitory nature of the occupation of a caravan park.
- Predicted noise levels up to 46dB(A) L_{eq} at the proposed 'Rural Residential Living' under westerly and north westerly breeze conditions. This is also considered to be of negligible significance, as the framework that has been developed is not a 'black and white' pass/fail criterion. It is a framework to provide guidance, and under all conditions other than westerly and north westerly breezes the resultant levels would be lower.

8. NOISE CONTROL MEASURES

The noise modelling results together with overall consideration of noise emission from the racing precinct imply that the proposed modifications to the PA system at the harness racing facility are the only noise control measures required in order for the residential development under consideration for the investigation area to proceed without adverse noise impacts at the future residential premises.

In order to align expectations with reality, there would be benefit in including a notice on titles to the effect that Rural Equine Living land will be subject to audible noise emission from the racing precinct at times.

Page



A.C.N. 005 446 5 ABN 44 445 257 2

OVERVIEW

A noise assessment has been conducted in order to investigate potential adverse noise impacts associated with the racing precinct on areas within the investigation area being considered for residential development.

The following is proposed as a reasonable framework for considering the development of residential uses within the investigation area:

- <45dB(A) Leq during use of Public Address system: Rural Living or Low Density Residential;
- 45dB(A) to 55dB(A) Leq during use of Public Address: Equine Related Rural Living; and
- >55dB(A) L_{eq} during use of Public Address: Non-Sensitive land uses.

It has been concluded that, with the existing Public Address system at the harness racing facility, there is potential for adverse noise impacts at locations within the investigation area being considered for residential development under some weather conditions.

Modifications to the harness racing facility Public Address system have been identified, which would reduce noise emission beyond the racing precinct to a level consistent with residential occupation, while maintaining effective communication at the harness racing track and immediate vicinity.

Resultant noise levels within the investigation area have been confirmed by noise modelling.

The noise modelling results, together with overall consideration of noise emission from the racing precinct, imply that the proposed modifications to the PA system at the harness racing facility are the only noise control measures required in order for the residential development under consideration within the investigation area to proceed, without adverse noise impacts at the future residential premises.

In order to align expectations with reality, there would be benefit in including a notice on titles to the effect that Rural Equine Living land will be subject to audible noise emission from the racing precinct at times.

NEVILLE GODDARD

WATSON MOSS GROWCOTT

Neille Soldand

acoustics pty ltd



A.C.N. 005 446 : ABN 44 445 257 :


APPENDIX ONE: SITE LAYOUT PLAN SHOWING GOULBURN VALLEY HARNESS AND GREYHOUND RACING PRECINCT AND INVESTIGATION AREA





A.C.N. 005 446 : ABN 44 445 257 :

APPENDIX TWO: AERIAL PHOTO ILLUSTRATING AMBIENT NOISE MONITORING LOCATIONS





A.C.N. 005 446 57 ABN 44 445 257 24

APPENDIX THREE: EPA NOISE CONTROL GUIDELINES PUBLICATION 1254 OCTOBER 2008

13 PUBLIC ADDRESS SYSTEMS

Public address systems are commonly used in conjunction with outdoor entertainment and sporting activities and can cause annoyance if used inappropriately. For the purpose of this guideline public address systems may be divided into two categories: low-power units needed for control of persons engaged in the activities or events; and high-power units used for making public commentaries and announcements.

Objectives

In all cases, the environmental objective should be noise intrusion of not more than 5 dB(A) above background at any affected residences or other noise-sensitive locations. Corrections for tonal or impulsive noise usually are not necessary, and further tolerance of up to 5 dB(A) may be allowed for unique or very infrequent activities with recognised social merit. Amplifier level settings must be minimised whilst ensuring conveyance of information to audience or participants is adequate. Restrictions on the times of use of public address systems should be considered. Noise from PA systems must not be audible inside a residential dwelling during normal sleeping hours.

Low-power systems for event control

These are usually small systems such as are used for controlling competitors in events like BMX bike races and go-kart races. Where such systems may cause noise annoyance, the following criteria should be applied:

- The public address system must only be used to control the event, not for giving commentaries, advertising or playing music.
- Speakers may only be installed in the essential control areas, such as marshalling sites.
- Speakers should be small, low-power horn units no more than 20 cm across the horn opening and operated by an amplifier of no more than 30 watts.
- Horn units are to incline downwards at an angle of approximately 45°, point in the appropriate direction and be mounted on poles approximately three metres tall, in such a way that the speaker is held firmly and cannot be rotated.
- A sound level limiting circuit should be incorporated in the amplifier to control the signal amplitude to a fixed level, regardless of the loudness of the operator's voice.
- Once the control knobs have been set to the correct positions, they should be removed and the
 potentiometer spindles covered with a fixed metal channel attached to the front panel of the
 amplifier.
- The spare microphone inputs should be covered with metal plates securely fitted to the rear or front panel of the amplifier, as the case may be.

High-power systems for commentaries and announcements

These are usually much larger systems used, for example, to give a running commentary during a sporting event or race meeting, to keep spectators entertained or for carnival-type advertising.

- Most of the criteria for lower power systems are applicable.
- Rather than use high-powered speakers placed in a few locations, it is preferable to place more low-powered speakers to cover the entire perimeter of the grounds, each pointing downward and inward towards the ground where the event is taking place.

Note:

- Consideration should be given to substitution of sound systems by visual displays such as electronic scoreboards and video screens for large operations.
- PA systems used for paging staff and patrons in business and catering operations may also be replaced where they adversely affect residences. In business, two-way radios or pocket beepers may be used. In hotels, meal ticket numbers may be presented on digital display boards instead of being announced.

Page







Investigation Area 1



July 2016





DOCUMENT STATUS

Version	Doc type	Reviewed by	Approved by	Distributed To	Date issued
v01	Draft	Ben Tate	Ben Tate	Michael MacDonagh	29/06/2016
v02	Draft	Ben Hughes / GSCC	Ben Hughes	Michael MacDonagh	39/06/2016
v03	Draft	Ben Hughes / GSCC	Ben Tate	Michael MacDonagh	05/07/2016

PROJECT DETAILS

Project Name	Investigation Area 1 GV Equine	
Client	Greater Shepparton City Council	
Client Project Manager	Michael MacDonagh	
Water Technology Project Manager	Lachlan Inglis	
Report Authors	Lachlan Inglis	
Job Number	4136-01	
Report Number	R01	
Document Name	4136-01R01v05.docx1	

Cover Photo: The existing Goulburn-Murray Water (G-MW) channel which runs through

Copyright

Water Technology Pty Ltd has produced this document in accordance with instructions from **Greater Shepparton City Council** for their use only. The concepts and information contained in this document are the copyright of Water Technology Pty Ltd. Use or copyring of this document in whole or in part without written permission of Water Technology Pty Ltd constitutes an infringement of copyright.

Water Technology Pty Ltd does not warrant this document is definitive nor free from error and does not accept liability for any loss caused, or arising from, reliance upon the information provided herein.

Quality Environment Health & Safety ISO 9001 ISO 14001 AS 4801

Investigation Area 1

15 Business Park Drive Notting Hill VIC 3168

Telephone (03) 8526 0800 Fax (03) 9558 9365 ACN No. 093 377 283 ABN No. 60 093 377 283

4136-01 / R01 v03 05/07/2016



EXECUTIVE SUMMARY

The following report provides details on the flood behaviour study of an area of land at Kialla known as Investigation Area 1, which is proposed for future development. Water Technology was engaged by Greater Shepparton City Council (GSCC) to undertake this investigation. Investigation Area 1 contains a number of properties surrounding the Kialla Paceway, which incorporates the Shepparton Greyhound Racing Club, The Shepparton Harness Racing Club and the Shepparton Pony Club. t

Water Technology investigated the existing conditions flood behaviour for a 1% AEP flood event. This was compared to the proposed development conditions from a master plan developed by Urban Enterprise. The flood modelling showed that if this masterplan was implemented that it would result in unacceptable increases in flood levels in areas upstream and downstream of Investigation Area 1. A number of elements of the masterplan were found to be located in areas critical to floodplain function, and recommendations were made to change the masterplan to better accommodate the flood risk.

A revised masterplan was developed and was demonstrated through flood modelling that achieved an acceptable outcome with regards to managing flood risk. The revised masterplan seeks to strike a balance between the level of development and managing the flood risk for the safety of the community and future sustainable development.



TABLE OF CONTENTS

Executiv	e Sumn	nary	iii			
1.	Introd	uction	1			
1.1	Study 5	Study Site				
1.2	Current Flood Behaviour					
1.3	History	of Flood Investigations	7			
	1.3.1	Shepparton – Mooroopna Flood Study (1982)	7			
	1.3.2	Shepparton Mooroopna Floodplain Management Study (2002)	7			
	1.3.3	Flood Warning and Emergency Management Report (2007)	7			
	1.3.4	Shepparton-Mooroopna Flood Mapping and Intelligence Study (ongoing)	7			
2.	Propos	sed Development	8			
2.1	Submis	ssions to Proposed Development Precinct Masterplan	8			
3.	Develo	pment Flood Risk	14			
3.1	Develo	pment Scenario 1	14			
3.2	Develo	pment Scenario 2	18			
3.3	Develo	pment Scenario 3	22			
3.4	Develo	pment Scenario 4	29			
3.5	Land D	evelopment	34			
3.6	Plannir	ng Framework	35			
3.7	Potent	ial Flood Risk with Future Development	38			
	3.7.1	Flood Warning Time	38			
	3.7.2	Site Egress	38			
	3.7.3	Flood Conveyance and Storage	38			
	3.7.4	Earthworks	39			
4.	Conclu	sion	40			
LIST (OF FIG	GURES				
Figure 1	-1	Kialla and Shepparton South Framework Plan (Greater Shepparton Planning Sche	me)			
			1			
Figure 1	-2	Existing Flood Controls in the Greater Shepparton Planning Scheme	3			
Figure 1	-3	Existing Conditions Maximum Depth Plot	5			
Figure 1	-4	Existing Conditions Maximum Velocity Plot	6			
Figure 2	-1	Initial Proposed Subdivision (Urban Enterprise)	8			
Figure 3	-1	Development Scenario 1 - Flood Depth Plot	15			
Figure 3		Development Scenario 1 - Flood Level Difference Plot				
Figure 3		Development Scenario 1 - Flood Velocity Difference Plot				
Figure 3	-4 1	Development Scenario 2 - Flood Depth Plot	19			
Figure 3		Development Scenario 2 - Flood Level Difference PlotPlot.				
Figure 3	-6 1	Development Scenario 2 - Flood Velocity Difference Plot	21			

Development Scenario 3 Layout (Urban Enterprise)23

Development Scenario 3 - Flood Depth Plot......25

4136-01 / R01 v03 05/07/2016

Figure 3-7

Figure 3-8



Figure 3-9	Development Scenario 3 - Flood Level Difference Plot	26
Figure 3-10	Development Scenario 3 - Flood Velocity Difference Plot	27
Figure 3-11	Development Scenario 3 Maximum Flood Velocity Plot	28
Figure 3-12	Development Scenario 4 - Flood Depth Plot	30
Figure 3-13	Development Scenario 4 – Flood Level Difference Plot	31
Figure 3-14	Development Scenario 4 Maximum Velocity Plot	32
Figure 3-15	Development Scenario 4 - Flood Velocity Difference Plot	33
Figure 3-16	Proposed Development Plan (Urban Enterprise)	35
Figure 3-17	Example Overlays based on ARR guidelines	37
LIST OF 1	TABLES	
Table 3-1	Floodplain Storage Summary	39
Table 3-2	Farthworks Summary	30



1. INTRODUCTION

Water Technology was commissioned by the Greater Shepparton City Council to prepare a detailed assessment of existing flood behaviour and the potential for proposed development with regards to riverine flooding at Kialla West. The site is referred to as Investigation Area 1, and is viewed as an area of potential development growth in both the near and long term future as part of the Kialla and Shepparton South Framework Plan shown in Figure 1-1.

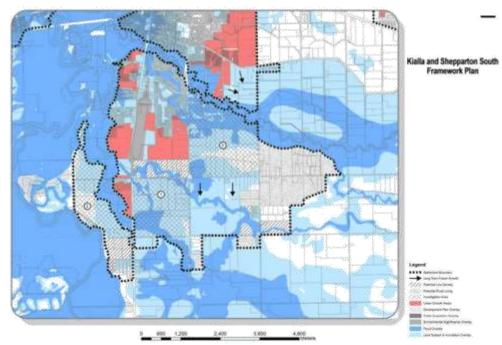


Figure 1-1 Kialla and Shepparton South Framework Plan (Greater Shepparton Planning Scheme)

A flood risk report for development within a flood prone area should take into account:

- · State Planning Policy and Local Planning Policy Frameworks
- · Consideration of existing use and potential development of the land
- · Susceptibility of development to flooding
- Effect of development on obstructing drainage or reducing flood storage, levels or velocities

This report covers the relevant riverine flooding requirements and flood behaviour for the site. It has contributed to the design of a revised recommended development layout, which may allow for a future planning scheme amendment. The development layouts utilised in this assessment are at a conceptual design level and would require more detail in regards to location of services and roadways prior to construction. At a detailed design level, flood behaviour should again be assessed to ensure development is occurring in an appropriate manner with regards to flood risk associated with Seven Creeks.



1.1 Study Site

The study site is located at Kialla on the southern fringes of the Shepparton urban area covering 301 hectares which includes the Goulburn Valley Harness and Greyhound Racing Precinct. Much of the site is flood prone, with 209 ha currently covered by a Land Subject to Inundation Overlay (LSIO), 45 ha covered by Floodway Overlay (FO), as well as two small areas totalling 29.27 ha of Urban Floodway Zone (UFZ), as shown in Figure 1-2. The Seven Creeks flows across the south-west of Investigation Area 1, crossing Mitchell Road on the southern boundary and the Goulburn Valley Highway on the western boundary. A smaller anabranch of Seven Creeks runs through the north west of the site, however much of this anabranch has been modified into a straight channel. The anabranch travels north west across the site from Archer Road to River Road, where it travels through a series of on farm crossings, under the Goulburn Valley Highway, and continues in a north westerly direction through a large wetland before returning back into Seven Creeks. The anabranch inflow from Seven Creeks breaks away around 2 km upstream of Investigation Area 1 and is controlled by a subway beneath a G-MW channel.

The site slopes to the north west on a very flat gradient from around 115.50 m AHD through to 114.0 m AHD. Several G-MW channels traverse the site which form part of the 'backbone' and 'non-backbone' network of stock and domestic supply channels. Much of the site is used for low density agriculture, equine use and lifestyle farming.





Figure 1-2 Existing Flood Controls in the Greater Shepparton Planning Scheme

4136-01 / R01 v03 05/07/2016



1.2 Current Flood Behaviour

Much of the Investigation Area is included within the Floodway Overlay (FO) or Land Subject to Inundation Overlay (LSIO) as well as two separate areas zoned Urban Floodway Zone (UFZ). Under existing flood conditions, water from Seven Creeks backs up behind the Goulburn Valley Highway as the flow rate is constricted through the bridge. Water then spills over both the southern and northern channel banks before the Goulburn Valley Highway is overtopped. Flood waters then spill further north to the G-MW channel that runs east-west between the Harness Racing Club and Seven Creeks. In large floods the channel may be overtopped and spill into the Harness Racing Club, with flood waters draining to the northwest towards the intersection of River Road and the Goulburn Valley Highway.

A separate anabranch of Seven Creeks also runs through Investigation Area 1, however the flow rate of this anabranch is limited mainly due to flow restricted through a subway in the G-MW Channel located 2 km upstream of Investigation Area 1. The anabranch enters on the eastern side of Investigation Area 1 at Archer Road and travels northwest through three properties until exiting through a series of culverts at River Road.

The maximum flood depth (Figure 1-3) and maximum velocity (Figure 1-4) for the 1% AEP flood event are shown in the plots below.

The 1993 floods are considered the largest in recent history, with a number of other flood events in the area including 1974, 1995 and 2010. A streamflow gauge on Seven Creeks at Kialla West (on the southern boundary of Investigation Area 1) was installed in 1977. The streamflow gauge provides information on historical flood events and allows for an accurate estimation of these events to calibrate flood modelling results.

During the 1993 flood event, the flow at the Kialla West streamflow gauge peaked at 8.23 m with an estimated flow of 718 m³/s (62,000 ML/d). The adopted 1% AEP flood event flow at the Kialla West streamflow gauge is 834 m³/s (72,000 ML/d). Aerial imagery of the 1993 event was captured around 48 hours after the peak flooding had passed through Investigation Area 1. This image requires careful consideration as the flood had receded by this time, but water can be detected in the paddocks across the area inundated. This was used to validate the flood modelling results for the Shepparton-Mooroopna Flood Mapping and Intelligence Study, along with a series of recorded peak flood height survey captured shortly after the flood event. This is discussed in more detail in section 1.3.

Local rainfall runoff generated from within the site was not assessed as part of the existing flooding conditions on the site. Any development plan should investigate local catchment runoff and stormwater drainage as part of a stormwater management plan.



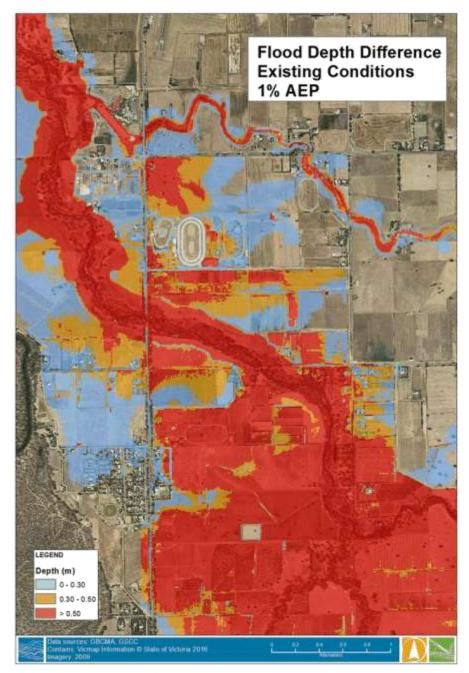


Figure 1-3 Existing Conditions Maximum Depth Plot



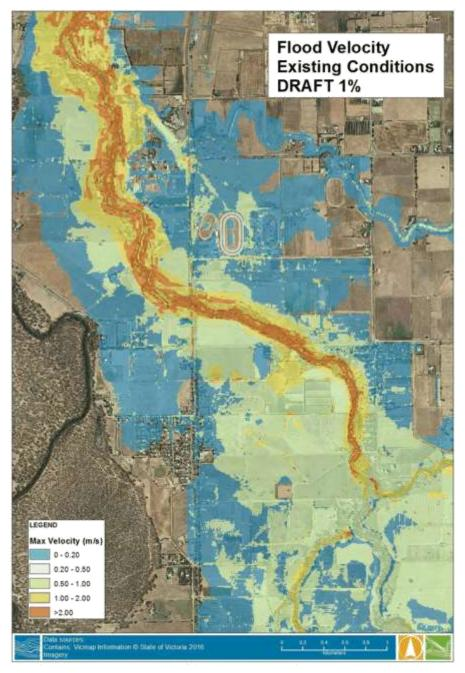


Figure 1-4 Existing Conditions Maximum Velocity Plot



1.3 History of Flood Investigations

1.3.1 Shepparton – Mooroopna Flood Study (1982)

A flood study undertaken by Sinclair Knight and Partners Pty Ltd was undertaken along with Kinhill Pty Ltd. This was prepared for the State Rivers and Water Supply Commission of Victoria, the City of Shepparton, the Shire of Shepparton, the Shire of Rodney and the Department of National Development and Energy. This study utilised much of the information gathered from the 1974 Goulburn River flood which caused extensive flooding through Shepparton.

1.3.2 Shepparton Mooroopna Floodplain Management Study (2002)

The Shepparton Mooroopna Floodplain Management Study was undertaken in 2002 by Sinclair Knight Merz in conjunction with Lawson and Treloar Pty Ltd. This study used computational floodplain modelling using MIKE 21 to calibrate the flood events of 1974 and 1993 to within +/- 500 mm. A model topography utilised photogrammetry flown in September 1999 and a model grid resolution of 12.5 m for the 'inner area' and a 25 m grid resolution in the 'outer area'. Investigation Area 1 sits in the 'outer area'.

The modelling undertaken in the 2002 flood study formed the basis for the current planning scheme. The existing 100 Year ARI flood level for the Investigation Area ranges from 115.4 m AHD at the south east of the property to 114.2 m AHD at the north west of the property.

1.3.3 Flood Warning and Emergency Management Report (2007)

Water Technology completed a Flood Warning and Emergency Management Report for Greater Shepparton City Council in 2007. This involved undertaking a number of recommendations from the 2002 SKM flood study around flood preparedness, flood warning, flood response and the development of improved information management systems. This project developed property specific flood charts for over 6,000 properties within the flood risk area, a flood monitoring plan and community flood alerting system.

1.3.4 Shepparton-Mooroopna Flood Mapping and Intelligence Study (ongoing)

Water Technology are currently undertaking flood modelling of the Shepparton-Mooroopna area; this will be used to update existing planning controls within the site. The modelling undertaken for Investigation Area 1 replicated the modelling being undertaken for the ongoing flood mapping and intelligence study. This involved utilising the same model parameters as used in the Shepparton-Mooroopna Flood Mapping and Intelligence Study and ensuring existing conditions flood levels matched the ongoing flood study results. The modelling for the Shepparton – Mooroopna Flood Mapping and Intelligence Study used high resolution Light Detection and Ranging (LiDAR) survey, resampled to a 10 x 10 m grid resolution. The model was calibrated using surveyed flood height marks from the 1974 and 1993 floods and further validated using aerial imagery from these events. Calibration of water levels for these events was aimed at within +/- 200 mm. The use of aerial imagery for validation was taken with some caution as often the timing of the photography does not coincide with the peak of the flood event. Additionally, local rainfall during the event can cause flooding in areas which may not be represented within the floodplain studies. At the time of the investigation, the calibration of the model to the historical events had been undertaken along with 1% AEP design modelling.



2. PROPOSED DEVELOPMENT

A proposed development masterplan, as illustrated in Figure 2-1 was developed by Urban Enterprise in consultation with Greater Shepparton City Council. This initial development layout was tested with regards to riverine flooding in this investigation, as well as testing against a number of other factors such as amenity and acoustics associated with the Kialla Paceway. These other investigations are reported separately.

The masterplan was exhibited and received public comment. These comments area addressed below in Section 2.1. The masterplan was implemented in the flood model and was subsequently revised, the results are discussed in Section 3.



Figure 2-1 Initial Proposed Subdivision (Urban Enterprise)

2.1 Submissions to Proposed Development Precinct Masterplan

Greater Shepparton City Council received 23 written submissions to the Goulburn Valley Equine Precinct Masterplan. Water Technology was commissioned in the scope of works to provide a response to flood related issues within the submissions. Any flood related issues identified within the submissions are outlined below, while the submissions that did not relate to flooding issues are labelled as 'N/A'. Many of the submissions answered below in relation to flooding issues question the existing planning controls, including the Floodway Overlay. It is important to note that many of the submissions question the extent of the planning controls often in relation to the 1993 flood event. While this is one the largest events on the Seven Creeks system in recent history, the 1993 flood event is of smaller magnitude than the 1% AEP event. The 1% AEP event is the design event for which flood related planning controls are based upon in Victoria.



Submission 1 - N/A

Submission 2 - N/A

Submission 3 - 710 Archer Road, Kialla West - Flooding during the 1993 flood event came within 10-15 metres of the shed on the property. The submission has questions regarding the current zoning of LSIO on the property.

The property mentioned has an anabranch of Seven Creeks running through the property. Aerial imagery following the 1993 flood event as well as observed flood heights in the area tend to support the statement regarding the extent of the 1993 flooding.

It should be noted that while 1993 is one of the largest floods in recent history, the flow rates and flood heights obtained from design modelling show that it was of less magnitude than a predicted 1% Annual Exceedance Probability (AEP) flood event on Seven Creeks. The planning controls are based on the 1% AEP flood event, so are larger than the observed 1993 flooding.

Submission 4 - APA Group — An existing high pressure gas pipeline is within the masterplan precinct area.

Greater Shepparton City Council met with APA and discussed potential use and setback from the existing pipeline. This was taken into account by Urban Enterprise when developing a revised masterplan layout. No infrastructure related with the development, including roadways has been placed within the APA pipeline buffer zone. Passive floodplain infrastructure (floodplain storage) has been allocated for the area surrounding the APA pipeline, excavation depths around the pipeline buffer zone would need to be taken into consideration.

Submission 5 - N/A

Submission 6 - N/A

Submission 7 - 7560 Goulburn Valley Highway, Kialla - Flooding on the property occurred in 1993 as a result of overflow of the G-MW channel. The submission proposes the channel be piped as part of the masterplan.

This is outside the scope the Water Technology investigation, should decommissioning of the channel occur, a change in the flood behaviour is likely to occur. The Goulburn Broken CMA confirmed that the channel currently forms part of the 'backbone' G-MW channel system and there are no plans for decommissioning of the channel. The investigation highlighted that the channel banks form a critical hydraulic control in the area, and removal of the channel may cause negative impacts to properties downstream.

Submission 8 - Raised concerns over the accuracy of the existing floodway overlay in the southern section of the masterplan. The submission suggests that recent detailed survey levels show that 1% AEP flood levels quoted in the existing Goulburn Broken CMA flood map atlas would not result in flood depths of greater than 0.5 m in a 1% AEP flood event. The submission proposes that the G-MW channel height would have restricted flows heading north from Seven Creeks into the Harness/Racing Club stables.

The model developed by Water Technology for the Shepparton-Mooroopna Flood Mapping and Intelligence Study utilises a more detailed grid resolution than previous hydraulic modelling. The most recent model also utilises a higher level of vertical and horizontal accuracy topography compared with the previous hydraulic model. In addition, the channel crest heights obtained from the LiDAR and feature survey have been included as separate break lines to ensure the correct heights of the channel are included in the model topography. The current modelling represents a significant advancement in the model detail compared to the previous study which 1% AEP flood levels have previously been based on.



While it is noted that 1993 flood levels are not likely to cause flooding over the G-MW channel and into the Harness Racing Precinct (of which the hydraulic model calibration event of 1993 shows), the flow rates and flood heights obtained from design modelling show that the 1993 flood event was of less magnitude than a 1% AEP flood event on the Seven Creeks. The updated flood model results suggest that flooding on the properties to the south of the racing precinct are likely to be within an important overland flow path once water levels exceed the G-MW backbone channel.

The updated flood model results suggest that flooding on the properties to the south of the racing precinct are greater than 0.50 m in depth and the channel is overtopped resulting in flooding of the Harness/Racing Club stables during a 1% AEP flood event.

Submission 9 - 7560 Goulburn Valley Highway, Kialla - Flooding occurred on the property in the 1993 flood event as a result of overflow of the G-MW channel to the north of the property. The submission questions the existing floodway overlay on the property.

See response to Submission 8

Submission 10 - N/A

Submission 11 - 212-225 Mitchell Road, Kialla - Proposes a process to review and update the flood behaviour modelling prior to the master plan being finalised.

Water Technology agrees with this submission.

Submission 12 - 7560 Goulburn Valley Highway, Kialla - Flooding occurred on the property in the 1993 flood event as a result of overflow of the G-MW channel to the north of the property. The submission questions the existing floodway overlay on the property.

See response to Submission 8

Submission 13 - 780 Archer Road & 110 River Road Kialla. The submission questions the floodway overlays on the property.

See response to Submission 8

Submission 14 - N/A

Submission 15 - The submission suggests the proposed masterplan has ignored existing FO and that the existing FO and LSIO controls are inconsistent with the hydraulic and hydrologic flood maps contained in the approved Shepparton Mooroopna Flood Study (2002).

In regards to the existing FO, the submission suggests that where the FO applies to are inconsistent with the land survey work submitted on behalf of the 3 land owners who own land south of the Harness Precinct. This clearly demonstrates that the bulk of this area is above the accepted 1 in 100 year ARI level.

The model developed by Water Technology for the Shepparton-Mooroopna Flood Mapping and Intelligence Study utilises a more detailed grid resolution than previous hydraulic modelling. The most recent model also utilises a higher level of vertical and horizontal accuracy topography compared with the previous hydraulic model. In addition, the channel crest heights obtained from the LiDAR and feature survey have been included as separate break lines to ensure the correct heights of the channel are included in the model topography. The current modelling represents a significant advancement in the model detail compared to the previous study which 1% AEP flood levels have previously been based on.

In regards to the existing FO, the submission suggests that where the FO applies to is inconsistent with the statutory declarations submitted by several of the land owners who own land south of the Harness and Greyhound precinct (as part of this submission process), that the low level flooding which occurred on the bulk of this land in the 1993 flood event was caused by water spilling onto the land



from the adjacent Goulburn-Murray Water irrigation channel and from flood water flowing uphill from Seven Creeks.

Water Technology flood modelling of the 1993 flood event, which has been calibrated to observed flood heights in the surrounding area and validated using aerial imagery and anecdotal evidence suggests that the 1993 flood levels recorded would not have resulted in the G-MW channel being overtopped from flows from Seven Creeks.

It should be noted that while 1974 and 1993 are two of the largest floods in recent history, the flow rates and flood heights obtained from design modelling show that it was of less magnitude than a 1% Annual Exceedance Probability (AEP) flood event on Seven Creeks. The 1% AEP is the event which planning controls are based on, which explains why the flood controls are larger than that observed in the 1993 event. Flood modelling of the 1% AEP event suggest that the G-MW backbone channel is overtopped and the site in question becomes part of an overland flow path for water travelling from Seven Creeks.

In regards to the existing FO, the submission suggests that where the FO applies to is inconsistent with the hydraulic and hydrologic flood maps contained in the approved Shepparton Mooroopna Flood Study (2002), that represents the best available flood evidence and the models relied upon to apply the current flood controls.

The existing planning controls were based on hydraulic flood maps developed from the 2002 study were the best available flood evidence to apply to flood controls at the time. However, the model currently being used for the Shepparton-Mooroopna Flood Mapping and Intelligence Study offers significant improvements and is much more accurate. It is representing the local topography including the channel heights to a far greater level of detail, including survey of the bank crest level.

In regards to the existing FO, the submission suggests that land currently within the FO is inconsistent with the fact proven by recent survey work conducted on behalf of the 3 separate land owners south of the harness precinct, that shows the majority of the land covered by the FO is actually higher than the adjacent Goulburn Valley Highway levels. The survey indicates that in a Seven Creeks flood event, any flood water would simply flow over the highway instead of flowing north, rising 500 mm above the highway level and flowing over and into the irrigation channel.

This simply did not happen in either 1974 nor the 1993 flood events that form the basis of the current flood overlays.

It should be noted that while 1974 and 1993 are two of the largest floods in recent history, the flow rates and flood heights obtained from design modelling show that it was of less magnitude than a 1% Annual Exceedance Probability (AEP) flood event on Seven Creeks. I is this larger 1% AEP flood event that planning controls are based on.

The model developed by Water Technology for the Shepparton-Mooroopna Flood Mapping and Intelligence Study utilises a more detailed grid resolution than previous hydraulic modelling. The most recent model also utilises a higher level of vertical and horizontal accuracy topography compared with the previous hydraulic model. In addition, the channel crest heights obtained from the LiDAR and feature survey have been included as separate break lines to ensure the correct heights of the channel are included in the model topography. The current modelling represents a significant advancement in the model detail compared to the previous study which 1% AEP flood levels have previously been based on.

While it is noted that 1993 flood levels are not likely to cause flooding over the G-MW channel and into the Harness Racing Precinct (of which the hydraulic model calibration event of 1993 shows), the flow rates and flood heights obtained from design modelling show that the 1993 flood event was of less magnitude than a 1% AEP flood event on the Seven Creeks. The updated



flood model results suggest that flooding on the properties to the south of the racing precinct are likely to be within an important overland flow path once water levels exceed the G-MW backbone channel.

The crest levels of the Goulburn Valley Highway range from 114.74 to 114.94 m AHD through the Seven Creeks flow area. It is important to note that under high flows, not all the water travelling along Seven Creeks would pass over the highway. Water would back up and overtop the G-MW channel and into the Harness Racing Club. Crest levels along the G-MW backbone channel range from 114.71 to 115.12 m AHD. The results shown in the model of flood behaviour during the 1% AEP event that the channel is overtopped resulting in water flowing north through the Paceway. The 1% AEP flood level immediately upstream of the Goulburn Valley Highway and south of the G-MW channel ranges from 114.90 to 115.05 m AHD. This demonstrates why the model shows flood water overtopping both the Goulburn Valley Highway and the G-MW Channel in a 1% AEP event.

No storage has been assumed in the channel, as conditions within the system can vary significantly so no available storage within the system should be considered for design conditions.

Submission 16 - 7560 Goulburn Valley Highway, Kialla - Flooding occurred on the property in the 1993 flood event as a result of overflow of the G-MW channel to the north of the property. The submission questions the existing FO on the property.

See response to Submission 8

Submission 17 - Suggest water being pumped into the channel system along Archer Road and during the 1993 flood event and that the flooding caused on the property (7560 GV highway, Kialla) was a result of the channels overflowing at the time and not from Seven Creeks.

While it is noted that 1993 flood levels are not likely to cause flooding over the G-MW channel and into the Harness Racing Precinct (of which the hydraulic model calibration event of 1993 would suggest), the flow rates and flood heights obtained from design modelling show that it was of less magnitude than a 1% Annual Exceedance Probability (AEP) flood event on Seven Creeks. The updated flood model results suggest that flooding on the properties to the south of the racing precinct are likely to be within an important overland flow path once water levels exceed the G-MW backbone channel in a 1% AEP event.

Submission 18 - Suggest water being pumped into the channel system along Archer Road and during the 1993 flood event and that the flooding caused on the property (7560 GV highway, Kialla) was a result of the channels overflowing at the time and not from Seven Creeks.

See response to Submission 17

Submission 19 – 100 River Road, Kialla. The submission suggested the concept plan shows much of the land as flood affected. The submissions suggested whilst it may convey irrigation or rainfall runoff, it has never conveyed floodwater, and water lying on the property after heavy rainfall is due to poor drainage.

Despite 1993 being one of the largest floods in recent history, the flow rates and flood heights obtained from design modelling show that it was of less magnitude than a 1% Annual Exceedance Probability (AEP) flood event on Seven Creeks. Flood modelling suggests that for flow events of the larger 1% AEP event, the site contains an overland flow path from Seven Creeks that is engaged once flood levels overtop the G-MW channel to the South of the Paceway. It is this larger 1% AEP event that forms the basis of the flood controls not the smaller 1993 event.

Submission 20 - N/A

4136-01 / R01 v03 05/07/2016



Submission 21 - N/A

Submission 22 - 7550 Goulburn Valley Highway, Kialla - Flooding occurred on the property in the 1993 flood event as a result of overflow from the G-MW channel to the north of the property. The submission questions the floodway overlay on the property.

See response to Submission 8

Submission 23 - 7550 Goulburn Valley Highway, Kialla - Flooding occurred on the property in the 1993 flood event as a result of overflow from the G-MW channel to the north of the property. The submission questions the floodway overlay on the property.

See response to Submission 8



3. DEVELOPMENT FLOOD RISK

The flood model was updated to include the proposed masterplan. Fill pads were raised to reflect the intended development of the masterplan. The flood model was run for the 1% AEP event and compared to current conditions model results. The key criteria assessed included:

- No negative impact to flood levels outside of the Investigation Area.
- Any loss of floodplain storage be compensated with the addition of 130% of the floodplain storage volume removed.

To understand the impact the development would have on water levels, depths and extents, a direct comparison is drawn between the flood levels for existing conditions and proposed developed conditions. This comparison is calculated as follows:

Developed flood levels - Existing flood levels = Flood level difference

This comparison shows the impact of the development in terms of a change in flood levels. A positive change implies an increase in flood levels after development for the 1% AEP event. A negative change implies a decrease in flood levels after development during the 1% AEP event. The comparison will also show areas which were previous inundated and are now dry after the development and areas which were dry and are now inundated.

3.1 Development Scenario 1

The development layout for scenario 1 is shown in Figure 2-1, with Low Density Residential Zone (LDRZ), Rural Living Zone (RLZ) and 'equine living'. A caravan park in the north of the site along with a leisure centre in the south west of the site are also included. The low density residential zone, caravan park and leisure centre were all raised above the 1% AEP flood level.

The results of the modelling are shown in Figure 3-1, the development impact is shown in Figure 3-2, which highlights an increase in flood levels upstream of the Investigation Area (south of Mitchell Road) as well as West of the Goulburn Valley Highway. These increases are in the magnitude of 50-200 mm. An isolated area south of Mitchell Road shows increases in flood levels greater than 200 mm. These increases in flood levels are not acceptable, as they are disadvantaging other landholders.

Additionally, Figure 3-3 shows the change in maximum velocity within close proximity of the site. There is a considerable increase in maximum flood velocities across the Goulburn Valley Highway.

Under existing conditions, the parcel of land in the south west of the site plays an important role in conveying flood flows across the site and over the Goulburn Valley Highway.

The initial proposed masterplan is clearly inappropriate when considering floodplain risk management principles and performance criteria on new development. The development layout required redesign.



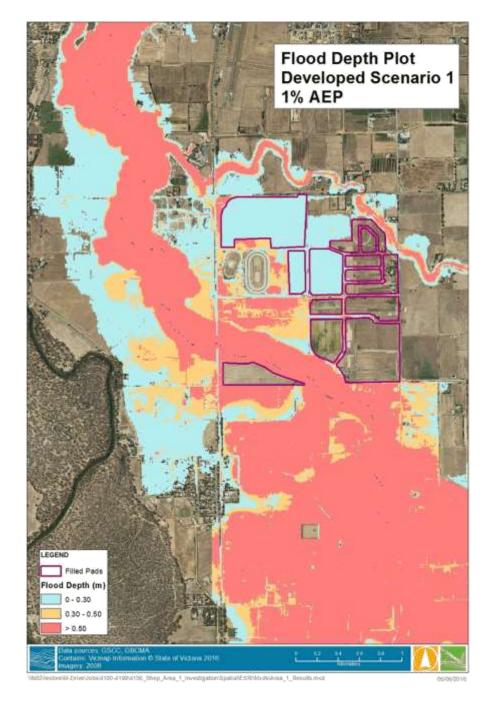


Figure 3-1 Development Scenario 1 - Flood Depth Plot



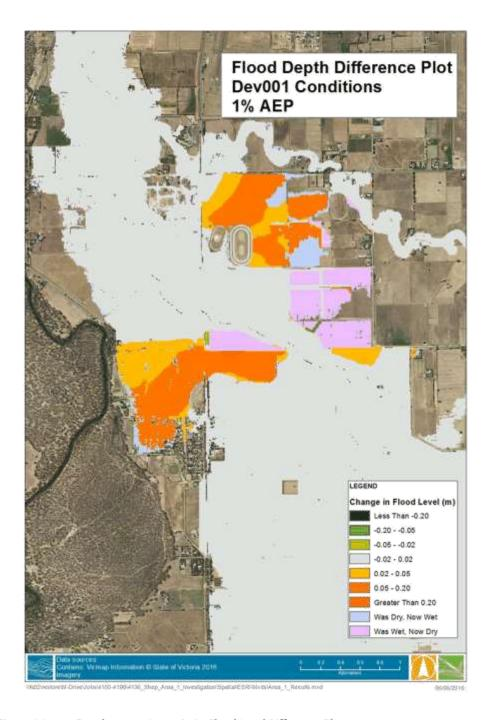


Figure 3-2 Development Scenario 1 - Flood Level Difference Plot



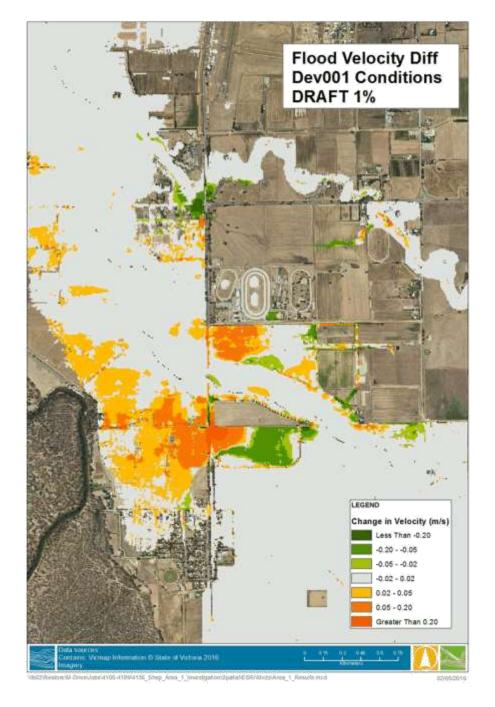


Figure 3-3 Development Scenario 1 - Flood Velocity Difference Plot



3.2 Development Scenario 2

Development Scenario 2 reflected the same conditions as Development Scenario 1 with the inclusion of the existing equine recreation area as a filled pad to accommodate development.

The results of the modelling are shown in Figure 3-4, the development impact is shown in Figure 3-5, which highlights an increase in flood levels upstream of the Investigation Area (south of Mitchell Road) as well as West of the Goulburn Valley Highway. These increases in flood depth are greater than the results from Development Scenario 1. Increases are in the magnitude of 20-50 mm are widespread upstream of Mitchell Road covering existing dwellings. Increases of 50-200 mm are observed to the south and west of the Investigation Area, as well as an isolated area of greater than 200 mm increase south of Mitchell Road.

Additionally, Figure 3-6 shows the change in maximum velocity within close proximity of the site. there is a considerable increase in maximum flood velocities across the Goulburn Valley Highway.

Under existing conditions, the parcel of land in the south west of the site plays an important role in conveying flood flows across the site and over the Goulburn Valley Highway. The additional area raised in Development Scenario 2 also plays a major role in conveying flood flows from Seven Creeks across the Investigation Area. In a 1% AEP event, the additional area raised (to the north of Seven Creeks and south of the Paceway), blocks a large overland flow path which drains flows which overtop the G-MW backbone channel in a north westerly direction. As shown in the results, this site should not be raised as it will reduce the conveyance of the flow path across the site in a 1% AEP flood event.

The revised development is clearly inappropriate when considering floodplain risk management principles and performance criteria on new development. The development layout required redesign.



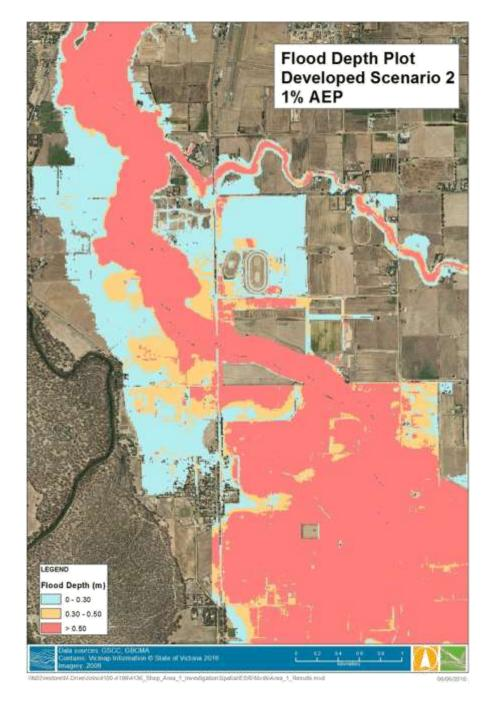


Figure 3-4 Development Scenario 2 - Flood Depth Plot



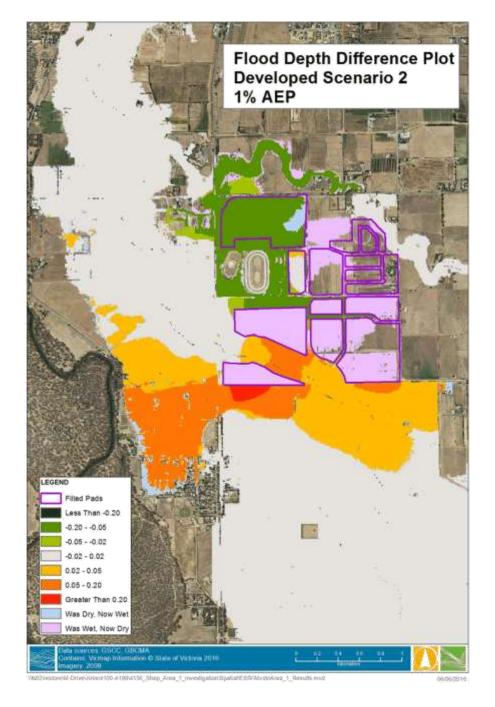


Figure 3-5 Development Scenario 2 - Flood Level Difference Plot



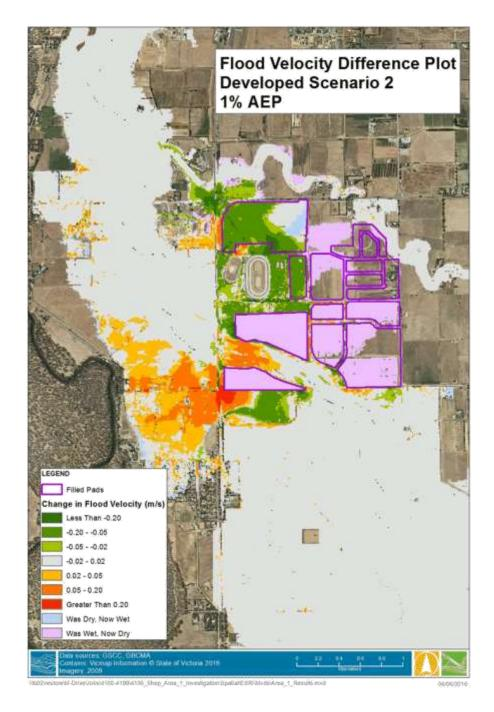


Figure 3-6 Development Scenario 2 - Flood Velocity Difference Plot



3.3 Development Scenario 3

Given the results of Development Scenarios 1 and 2, several changes were made to the masterplan to reduce the volume of earthworks and to meet Goulburn Broken CMA requirements of no increased flood levels outside of the Investigation Area.

The results of the first two scenarios identified the south west of the Investigation Area as an important flow path. Restricting the flow as was undertaken in the previous development scenarios (1 & 2) caused significant increase in flood levels upstream of the site. Under existing conditions, there are high velocities across this area as well as depths greater than 0.50 m in a 1% AEP event. It is likely that any significant development in this area will lead to adverse impacts on properties south of Mitchell Road or west of the Goulburn Valley Highway. For Development Scenario 3, this area was reverted back to existing conditions to maintain the overland flow path.

Additionally, the area immediately north of Seven Creeks which was modelled as potential equine recreation area in Development Scenario 1 and then raised in Development Scenario 2 was also identified as having a crucial flow path through the site. When water levels overtop the banks in Seven Creeks a large amount of water flows north through this area, overtopping the G-MW backbone channel and flows across the north of the site through the Paceway. For Development Scenario 3, this area was utilised as additional floodplain storage to provide the balance of 130% of floodplain storage removed through the filling of other areas of the development. An average depth of 1.10 m was removed from the existing surface to provide floodplain storage.

Additional floodplain storage was also provided in the south east of the site, where waters overtop the Seven Creeks channel banks and flow north. The area was modelled with 1.10 m removed from the existing surface.

A fill pad in the north west of the site to accommodate a petrol station was retained in the Development Scenario 3 layout. This was raised above the floodplain. To accommodate the floodplain storage area requirements, a smaller basin was placed to the east of the petrol station fill pad. Under existing conditions, this area drains much of the northern area of Investigation Area 1. This additional floodplain storage basin could also accommodate stormwater runoff and treatment options.

The RLZ and 'equine living' properties were refined from filling the entire parcel above the floodplain to having an area of 2,500 m² raised above the floodplain to allow for development of a dwelling and shedding infrastructure on a 50 m x 50 m area. This significantly reduced the volume of fill material required across the Investigation Area. The layout for Development Scenario 3 is shown in Figure 3-7.

Greater Shepparton City Council

WATER TECHNOLOGY ation Street Investigation Area 1 GV Equine EQUINE USES VICENCE CENTRE IGENERAL STORE CAPE, PEED STOR

Figure 3-7 Development Scenario 3 Layout (Urban Enterprise)

The flood model results for Development Scenario 3 are shown in Figure 3-8, while the flood level difference plot is shown in Figure 3-8. The flood level difference plot shows there is no negative impact greater than 1 cm outside of the Investigation Area. There are several increases in flood levels across the site. An increase of around 30 cm in the north east of the site occurs along the anabranch and along the edge of the roadway as a result of the anabranch floodplain width being reduced. The water level in this area is controlled upstream by Archer Road and River Road on the downstream end. Other increases in the north of the Investigation Area are a result of the fill pads of the RLZ and 'equine living' as well as the petrol station restricting flow. These increases are relatively minor with no increases greater than 100 mm from existing flood levels. The fill pads were raised to above the flood level for this scenario.

Figure 3-10 shows the change in maximum flood velocity in the vicinity of the Investigation Area. There are a number of increases, the largest being in the location of the floodplain storage area which had the surface levels reduced by over 1.00 m. Further detailed design of the storage basin would likely



reduce the flood velocities in this area. The floodplain storage basin also causes an increase in maximum velocities upstream of the site due to increased efficiency as the floodwaters overtop the banks of Seven Creeks and heads north into the basin.

Increases to the north of the site occur in both the anabranch (due to increased levels in the anabranch within the Investigation Area) as well as on the north east and north west of the Goulburn Valley Highway/ River Road Intersection. This is likely a result of the flow paths leaving Investigation Area 1 being squeezed through a smaller flow path due to the development footprint. Should the petrol station shown within Development Scenario 3 be included at a detailed design level, further investigation into maintaining drainage from the site via a large culvert would be required as a measure to reduce the increased flood velocities downstream of the site. Almost all velocity increases greater than 0.20 m/s are contained within the Investigation Area, with increases of between 0.05 and 0.20 m/s occurring outside of the Investigation Area. Further investigation at a detailed design level is likely to provide mitigation solutions to these velocity increases. Figure 3-11 shows only minor areas of velocities greater than 0.50 m/s outside of the main Seven Creeks waterway.



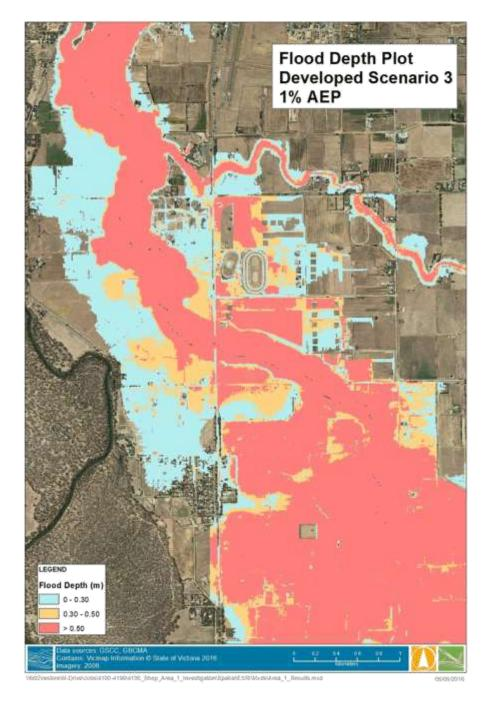


Figure 3-8 Development Scenario 3 - Flood Depth Plot



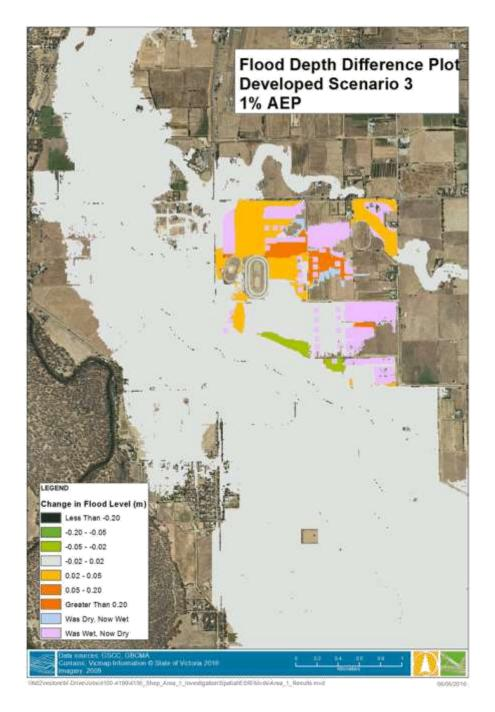


Figure 3-9 Development Scenario 3 - Flood Level Difference Plot



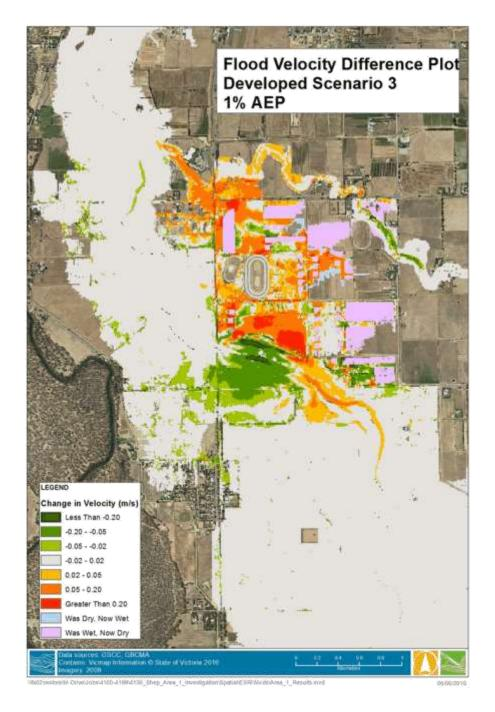


Figure 3-10 Development Scenario 3 - Flood Velocity Difference Plot



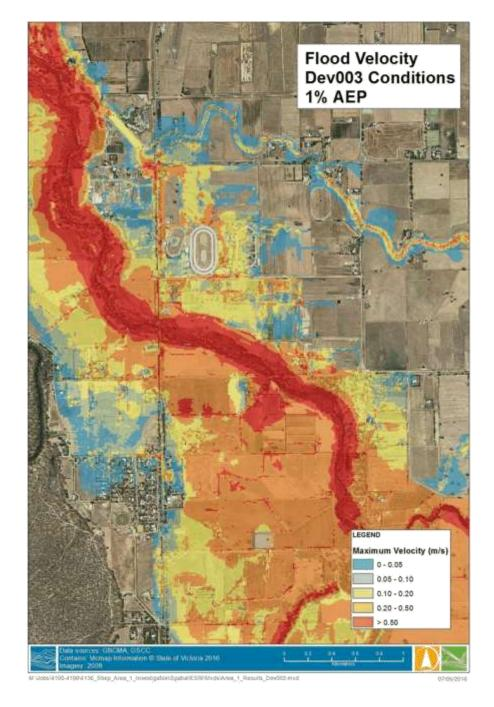


Figure 3-11 Development Scenario 3 Maximum Flood Velocity Plot



3.4 Development Scenario 4

Development Scenario 4 was identical to Development Scenario 3 as shown in Figure 3-7 with the removal of the petrol station in the northwest of the Investigation Area. This change was to reflect the importance of maintaining the overland flow path exiting the Investigation Area at the lowest area of the site. This also lowered the required fill volume, as the site identified for the petrol station would be required to be filled close to 1.00 m across much of the site. The floodplain storage adjacent to the petrol station in Development Scenario 3 was maintained as it was felt this area was suitable to accommodate stormwater infrastructure for retention and water quality treatment.

The flood depth plot for Development Scenario 4 is shown in Figure 3-12, again this shows similar results as per Development Scenario 3 with the additional flooding in the north west of the Investigation Area. Figure 3-13 shows there is no increase greater than 1 cm on properties outside of the Investigation Area. Similar to Development Scenario 3, there is an increase in flood levels of between 1-2 cm in an isolated section of Mitchell Road. The increases in flood depths shown in Development Scenario 3, immediately north of the Paceway been removed as the existing flow path to the north west of the site has now been reinstated. The increase in the north west of the Paceway is still shown as an increase of up to 100 mm from existing conditions as a result of the building envelopes being raised above the flood levels. Providing access to these building envelopes should be investigated at a detailed design level, however the location of these building envelopes and access roads should utilise the existing modelling to provide the most suitable location. The addition of the roads and relocation of building footprints is unlikely to have a major impact on flood levels however this will still need to be assessed to meet Goulburn Broken CMA requirements.

Figure 3-14 shows the maximum velocities during a 1% AEP flood event, while Figure 3-15 shows the change in maximum velocity compared to existing conditions. Similar to Development Scenario 3, increases downstream of the site are caused as the flow path is squeezed through the north west of the site and over River Road and the Goulburn Valley Highway. Further investigation at detailed design could reduce the velocities back to existing conditions.



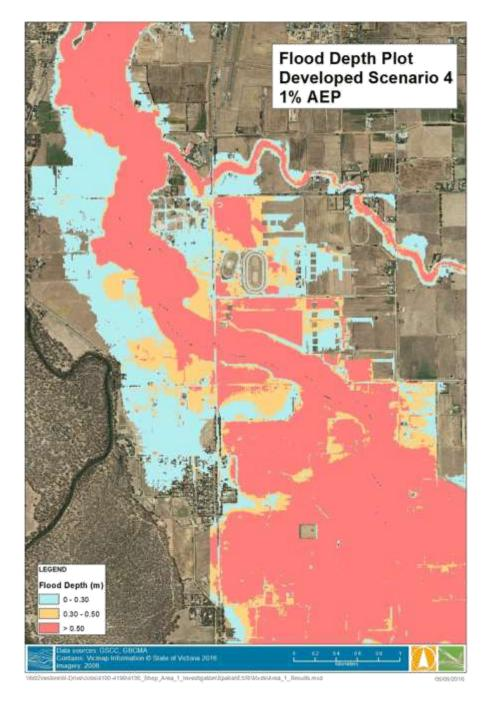


Figure 3-12 Development Scenario 4 - Flood Depth Plot



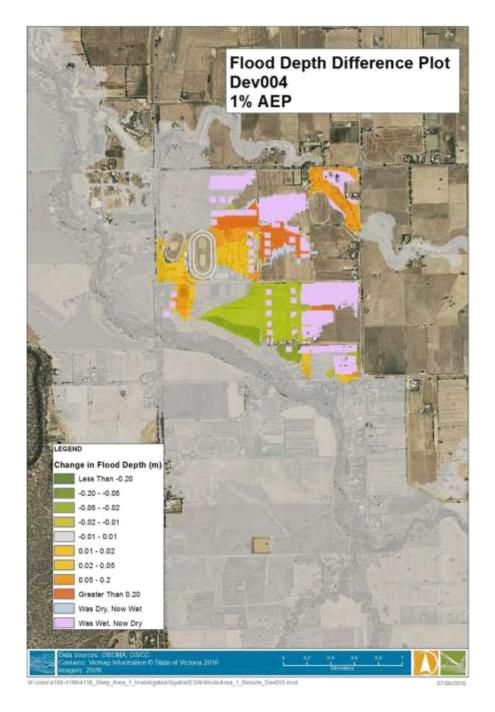


Figure 3-13 Development Scenario 4 – Flood Level Difference Plot



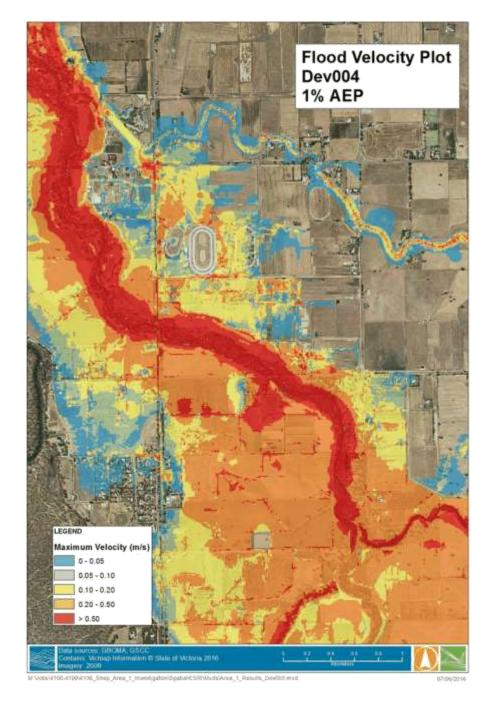


Figure 3-14 Development Scenario 4 Maximum Velocity Plot



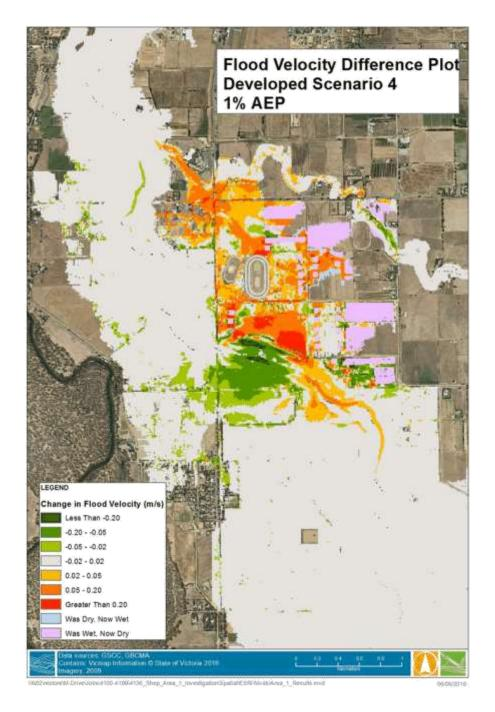


Figure 3-15 Development Scenario 4 - Flood Velocity Difference Plot



3.5 Land Development

The final developed Scenario (developed scenario 4) was chosen as the preferred development layout. This layout appears to meet the Goulburn Broken CMA requirements for no increase in water levels outside Investigation Area 1, this is shown in Figure 3-16.

The floodplain storage lost in the final development layout totalled 152,000 m³. This was offset through the inclusion of three floodplain storage basins across the site, providing an additional 248,000 m³ of compensatory floodplain storage. This meets the Goulburn Broken CMA requirements of replacing 130% of floodplain storage lost due to development fill.

It is important to note that the largest floodplain storage is located where the APA pipeline currently sits. This is a passive form of flood mitigation and can be accommodated by achieving deeper cut to the basin where the pipeline is not located. Furthermore, the two remaining basins could be modified to accommodate the required floodplain storage should earthworks along the pipe alignment not be suitable.

Safe egress throughout the site appears to be achievable with access to the four roads surrounding the site.

The G-MW backbone channel running east-west through the centre of the site plays an important hydraulic control under existing conditions. The channel restricts the amount of water travelling north from Seven Creeks across the north of the Investigation Area. Given the current status of the channel as being a 'backbone' channel, it is not scheduled for decommissioning in the near future. Any development within Investigation Area 1 would be required to accommodate the existing channel and ensuring the current crest levels are not reduced.

Preliminary investigations into raising the channel crest level and formalising it into a flood protection levee were undertaken. Discussions with Greater Shepparton City Council and Goulburn Broken CMA suggested that under the current planning environment, levees were not encouraged as a way to develop greenfield areas and are often only used as a way to protect legacy development in flood prone areas.



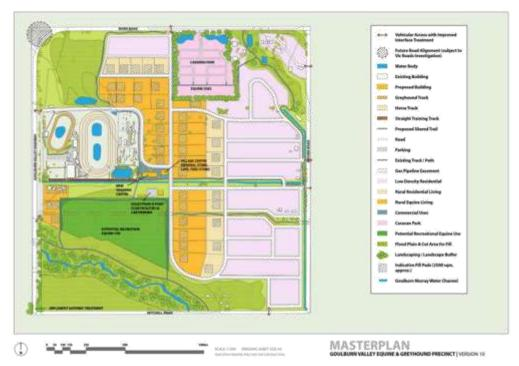


Figure 3-16 Proposed Development Plan (Urban Enterprise)

3.6 Planning Framework

Based on the flood modelling undertaken for the ongoing Shepparton-Mooroopna Flood Mapping and Intelligence Study and Investigation Area 1, one of the recommendations expected to be in the final report will be updating the flood controls in the planning scheme to reflect the most recent flood modelling. Water Technology has prepared an example layout of the expected recommended LSIO and FO for Investigation Area 1 under the final masterplan development layout shown in Figure 3-16. This is based on the Australian Rainfall and Runoff (ARR) guidelines explained below. This map is an example only and does not take into account the frequency at which the area becomes inundated as the previous control criteria did. This overlay example does not include any reference to the Urban Floodway Zone (UFZ)which has not been assessed as part of the ARR guidelines and is used as an example of potential use of flood controls in the planning scheme.

The Victoria Planning Provisions (VPPs) contain a number of controls that can be employed to provide guidance for the use and development of land that is affected by inundation from floodwaters. These controls include the Floodway Overlay (FO), the Land Subject to Inundation Overlay (LSIO), the Special Building Overlay (SBO), the Urban Floodway Zone (UFZ) and the Environmental Significance Overlay (ESO).

Section 6(e) of the Planning and Environment Act 1987 enables planning schemes to 'regulate or prohibit any use or development in hazardous areas, or likely to be hazardous'. As a result, planning schemes contain State planning policy for floodplain management requiring, among other things, that flood risk be considered in the preparation of planning schemes and in land use decisions.



Guidance for applying flood controls to Planning Schemes is available from the Department of Environment, Land, Water and Planning (DELWP) Practice Note on Applying Flood Controls in Planning Schemes.

Planning Schemes can be viewed online at http://planningschemes.dpcd.vic.gov.au/home. At the completion of the Shepparton-Mooroopna Flood Mapping and Intelligence project, it is recommended that the planning scheme for Greater Shepparton be amended to reflect the flood risk identified by the most recent flood mapping.

The method used to delineate the proposed FO is broadly based on the new Australian Rainfall and Runoff Project 10 'Appropriate Safety Criteria for People'. Criterion for delineating the FO considers both vehicle and people safety, and are as follows, based on the 1% AEP flood:

- Depth > 0.3 m
- Velocity > 1.5 m/s
- Depth x velocity > 0.3 m²/s.

The Goulburn Broken CMA may approve development guidelines which adopt a depth threshold of 0.30 m for safety requirements, and as such the example FO has been defined using the above criteria. This is currently under consideration and may change. Previously a threshold of 0.5 m was adopted across the floodplain management industry, but based on new research the industry is moving towards the lower depth threshold.

The LSIO includes the area outside of FO and bounded by the 1% AEP flood extent. The example overlay plot is shown in Figure 3-17.



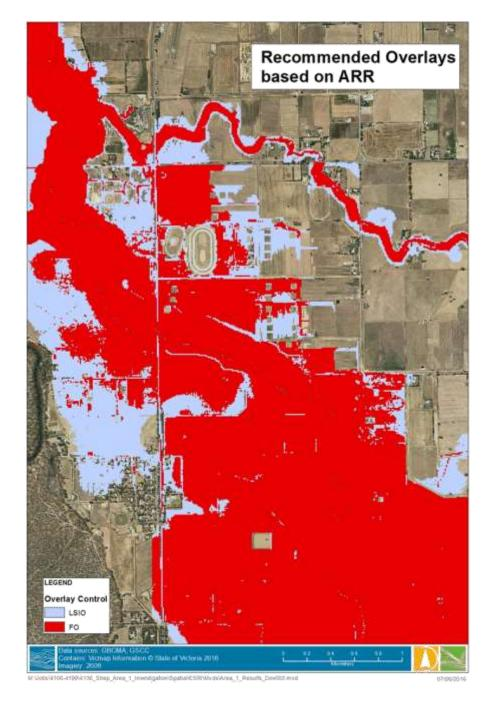


Figure 3-17 Example Overlays based on ARR guidelines

*Please note Figure 3-17 does not include delineation of UFZ and is an example of the LSIO and FO delineation based on ARR guidelines



3.7 Potential Flood Risk with Future Development

The model of flood behaviour developed by Water Technology has shown that areas within Investigation Area 1 may be suitable for residential development, largely on the eastern side of the site fronting onto Archer Road. The model of flood behaviour also showed that several areas within the original masterplan were not suitable for the level of development outlined. The existing G-MW backbone channel running through the site was shown to be an important hydraulic control and changes to crest levels are likely to have a negative impact on properties downstream of the channel.

3.7.1 Flood Warning Time

Investigation Area 1 has considerable flood warning time from a Seven Creeks flood. There are currently streamflow gauges on Seven Creeks at Kialla West, Euroa, and further upstream at Polly McQuinn Weir. These gauges provide a good indication of expected peak flooding as well as estimated flood levels at Kialla West.

Flood peak travel times from the gauge upstream of Euroa to Kialla West is estimated at 24-48 hours based on historical floods including 1993, 1995 and 2010.

3.7.2 Site Egress

Currently three of the four roads surrounding the site provide unimpeded site egress, in that flood depths in a 1% AEP event do not exceed 0.30 m. Mitchell Road to the south of the investigation does not provide safe egress to and from the Investigation Area. The Goulburn Valley Highway is overtopped in a 1% AEP flood event but at depths less than 0.30 m. River Road and Archer Road also provide safe egress to and from the Investigation Area. Access to the Goulburn Valley Highway during a flood event would be via Archer Road heading North and onto River Road. Access of Archer Road in a southerly direction towards Mitchell Road is not possible as flood depths are greater than 0.30 m.

Internal roadways were not modelled in the final development layout as raised roadways at this conceptual stage of the project. The results showed two minor areas on the roadways which would require raising to ensure safe egress for several RLZ and 'equine living' properties. This fill is likely to be minor in terms of the overall project and have minimal difference to the flood behaviour of the final development layout assuming appropriate culverts are incorporated into the design. Further investigation of the flood behaviour at a detailed design level which utilises final road levels would be required to show safe egress to all properties within the Investigation Area.

3.7.3 Flood Conveyance and Storage

Flood conveyance across the site was maintained by locating fill sites in areas with the least impact on the main flow paths across the site.

Floodplain storage across the site was reduced through an increase in the fill levels at the areas identified within the masterplan layout as LDRZ, the fill pads of 'equine living' and RLZ as well as the caravan park in the north of the site. A total volume of 152,304 m³ of floodplain storage was removed through the raising of fill pads above the 1% AEP flood level.

A net balance of flood storage is achieved easily across the site with the inclusion of three floodplain storage basins. Goulburn Broken CMA guidelines suggest that 130% of compensatory storage needs to be replaced for any floodplain development fill. This has been achieved and is shown in Table 3-1. The floodplain storage added to the Investigation Area is around 50,000 m³ more than the Goulburn Broken CMA required value of 130%. The average cut depth of the three floodplain storage basins could be reduced provided they provide at least 198,000 m³ of floodplain storage.



Table 3-1 Floodplain Storage Summary

Area	Floodplain Storage Reduced (m³)	Floodplain Storage Added (m³)	
Low Density Residential Zone	109,650	0	
Rural Equine Living	25,567	0	
Rural Living Zone	9,329	0	
Caravan Park	7,758	0	
Basin 1	0	154,420	
Basin 2	0	30,756	
Basin 3	0	63,235	
Total	152,304	248,411	

3.7.4 Earthworks

The total earth works differ from the floodplain storage summary provided above. These earthworks are based on the final development layout. The LDRZ properties, the caravan park and the 2,500 m² fill pads of RLZ and 'equine living' are raised above the 1% AEP flood level. These are summarised in Table 3-2 and have been separated into the three main zonings, the caravan park and the three floodplain storage basins. This shows a net balance of around 28,233 m³ of additional fill required to meet the final masterplan development layout. Roadways were not modelled as raised from the existing topography and were not included in this calculation as final road levels were not set at this conceptual stage of the project. It would also be assumed that the suitable fill material required for the roadways would be sourced offsite.

Table 3-2 Earthworks Summary

Area	Total Cut (m³)	Total Fill (m³)		
Low Density Residential Zone	0	185,466		
Equine Living	0	38,090		
Rural Living Zone	0	14,647		
Caravan Park	0	38,241		
Basin 1	154,420	0		
Basin 2	30,756	0		
Basin 3	63,235	0		
Total	248,411	276,644		



4. CONCLUSION

Based on the information provided by Greater Shepparton City Council, the final development layout appears to meet the requirements of the Goulburn Broken CMA in regards to floodplain management principles and performance criteria. Should development occur, the fill pad areas identified within the final development layout should be raised above the 1% AEP flood level.

Further detailed design may modify the layout of a development and therefore cause a change to flood levels and floodplain storage volumes quoted within this report. Further investigation of the flood behaviour should be addressed at detailed design stage of the development.



GOULBURN VALLEY HARNESS & GREYHOUND RACING PRECINCT

FEASIBILITY STUDY & MASTERPLAN GREATER SHEPPARTON CITY COUNCIL | JULY 2016







389 ST. GEORGES RD, FITZROY NORTH, 3068, VIC PH (03) 9482 3888 | www.urbanenterprise.com.au

AUTHORS

Mike Ruzzene

Kurt Ainsaar

Todd Ainsaar

URBAN ENTERPRISE URBAN PLANNING LAND ECONOMICS TOURISM PLANNING INDUSTRY SOFTWARE

389 ST GEORGES RD, FITZROY NORTH, VIC 3068 | PH: (03) 9482 3888

www.urbanenterprise.com.au.

© Copyright, Urban Enterprise Pty Ltd, 2016

This work is copyright. Apart from any uses permitted under Copyright Act 1963, no part may be reproduced without written permission of Urban Exterprise Pty Ltd.

FILENAME: Goulburn Valley Equine and Greyhound Racing Precinct Feasibility Study and Masterplan

VERSION: Final Report VI

DISCLAIMER

Neither Urban Enterprise Pty. Ltd. nor any member or employee of Urban Enterprise Pty. Ltd. takes responsibility in any very whatoever to any person or organisation (other than that for which this expost has been prepared) in respect of the information set out in this expost, including any errors or crusisions therein. In the course of our preparation of this report, projections have been prepared on the basis of assumptions and methodology which have been described in the report. It is possible that some of the assumptions underlying the projections may change.

Nevertheless, the professional judgement of the members and employees of Urban Enterprise Pty. Ltd. have been applied in making these assumptions, such that they constitute an understandable basis for estimates and projections. Beyond this, to the extent that the assumptions do not materialistic, the estimates and projections of achievable results may vary.

CONTENTS

EXECUTIVE SUMMARY	4	4.1. INTRODUCTION	32	7.3. INVESTIGATION AREA	4
1. INTRODUCTION	9	4.2. KEY FINDINGS	32	7.4. GREYHOUND AND EQUINE PRECINCT FACILITIES	5
1.1. PROJECT OVERVIEW	9	4.3. SHEPPARTON GREYHOUND RACING CLUB	34	8. FUTURE LAND USE ASSESSMENT AND	
1.2. PROJECT OBJECTIVES	9	4.4. SHEPPARTON HARNESS RACING CLUB	35	RECOMMENDATIONS	5
1.3. METHODOLOGY	10	4.5. SHEPPARTON PONY CLUB	36	8.1. INTRODUCTION	5
1.4. KEY STAKEHOLDERS	11	4.6. SHARED FACILITIES	36	8.2. KEY FINDINGS	5
1.5. SITE DETAILS	12	4.7. PROPERTY OWNERSHIP	37	8.3. RESIDENTIAL LAND	5
2. STRATEGIC CONTEXT	14	5. HARNESS AND GREYHOUND PRECINCT BUSINESS GRO	HTWO	8.4. RECREATIONAL EQUINE GROUPS	\$
2.1. INTRODUCTION	14	OPPORTUNITIES	38	8.5. COMMERCIAL AND TOURISM USES	5
2.2. KEY FINDINGS	14	5.1. INTRODUCTION	38	8.6. SUMMARY OF LAND USES	6
2.3. PLANNING ZONES	15	5.2. POPULATION	38	9. MASTERPLAN	6
2.4. PLANNING OVERLAYS	18	5.3. VISITATION TO GREATER SHEPPARTON	39	9.1. OVERVIEW	6
2.5. LITERATURE REVIEW	20	5.4. VISITATION TO PRECINCT	40	10. ECONOMIC IMPACT	6
3. PROFILE OF THE HARNESS AND GREYHOUND RACING		5.5. OPPORTUNITIES TO INCREASE VISITATION TO THE		10.1. INTRODUCTION	6
CLUBS	25	PRECINCT	43	10.2. KEY FINDINGS	6
3.1. INTRODUCTION	25	6. CASE STUDIES	44	10.3. CONSTRUCTION PHASE IMPACTS	6
3.2. KEY FINDINGS	25	6.1. INTRODUCTION	44	10.4. OPERATIONAL PHASE IMPACTS	6
3.3. VICTORIAN GREYHOUND RACING INDUSTRY	26	6.2. KEY FINDINGS	44	APPENDIX A ACCOMMODATION ASSESSMENT	7
3.4. TRENDS	27	6.3. HARNESS, THOROUGHBRED AND GREYHOUND PRECINCTS	44	APPENDIX B ACOUSTIC ASSESSMENT	7
3.5. VICTORIAN HARNESS RACING INDUSTRY	28	6.4. RURAL RESIDENTIAL/LIFESTYLE FARMS	45		
4. EXISTING CONDITIONS: CLUB FACILITIES AND OPERATIONS	32	7. PHYSICAL CONSIDERATIONS	48		
		7.2. KEY FINDINGS	48		

FIGURES		TABLES	
FIGURE 1 OVERVIEW OF METHODOLOGY	10	TABLE 1 SUMMARY OF PERMIT REQUIREMENTS FOR PLANNING ZONES	16
FIGURE 2 PLANNING ZONES - INVESTIGATION AREA	15	TABLE 2 SUMMARY OF PERMIT REQUIREMENTS FOR PLANNING OVERLAYS	13
FIGURE 3 PLANNING OVERLAYS INVESTIGATION AREA	18	TABLE 3 KEY INDUSTRY STATISTICS - GREYHOUND RACING VICTORIA 2013	1
FIGURE 4 EXISTING GREYHOUND RACING CLUBS - VIC	26	TABLE 4 KEY INDUSTRY STATISTICS - 2013	25
FIGURE 5 TRENDS IN INDUSTRY REVENUE/INCOME (GRV)	28	TABLE 5 PROJECTED POPULATION - GREATER SHEPPARTON	31
FIGURE 6 EXISTING HARNESS RACING CLUBS	28	TABLE 6 VISITATION TO GREATER SHEPPARTON 2013	38
FIGURE 7 TRENDS IN KEY STATISTICS (HRV)	30	TABLE 7 REASON FOR VISIT-OVERNIGHT VISITORS	39
FIGURE 8 PROPERTY OWNERSHIP – LAND ALLOTMENTS	37	TABLE 8 VISITATION ESTIMATES	40
FIGURE 9 GOULBURN RIVER VALLEY REGION	39	TABLE 9 RACES/EVENTS AND NUMBER OF VISITORS	4.
FIGURE 10 ORIGIN OF SHEPPARTON HARNESS STARTERS 2013	41	TABLE 10 NUMBER OF VISITORS TO PRECINCY	43
FIGURE 11 FLOOD MAPPING - INVESTIGATION AREA 1	50	TABLE 11 SUMMARY OF RURAL RESIDENTIAL/EQUINE LIFESTYLE FARM CASE STUDIES	43
FIGURE 12 INVESTIGATION AREA PHYSICAL ISSUES MAP	54	TABLE 12 PROJECTED POPULATION GREATER SHEPPARTON	56
FIGURE 13 EQUINE AND GREYHOUND RELATED INDUSTRIES: GREATER SHEPPARTON	60	TABLE 13 PROJECTED DWELLINGS - GREATER SHEPPARTON	54
FIGURE 14 RESIDENTIAL DEVELOPMENT IN KIALLA	61	TABLE 14 EQUINE AND GREYHOUND RELATED INDUSTRIES: GREATER SHEPPARTON	60
FIGURE 15 PRECINCT MASTERPLAN	64	TABLE 15 ESTIMATED POTENTIAL LAND REQUIREMENTS PER LAND USE	67
FIGURE 16 MAP OF CARAVAN PARKS NEAR SHEPPARTON	73	TABLE 16 CONSTRUCTION PHASE COST ESTIMATES	5.
		TABLE 17 ONGOING ECONOMIC DRIVERS	65
		TABLE 18 HOTELS, MOTELS AND MOTOR INNS IN SHEPPARTON	71
		TABLE 19 SUPPLY OF CARAVAN PARK ACCOMMODATION NEAR SHEPPARTON	72

² GODLSUNN VALLEY EQUINE AND GREYNOUND RACING PRESINCT FEASIBILITY AND MASTERPLAN

TERMS

Investigation area - The investigation area refers to the precinct bounded by the Goulburn Valley Highway to the west, River Road to the north, Archer Road to the east and Mitchell Road to the south. The investigation area includes the Goulburn Valley Harness Racing and Greyhound Racing facilities.

ACRONYMS

GV - Goulburn Valley

GRV - Goulburn River Valley

HRV - Harness Racing Victoria

GRV - Greyhound Racing Victoria

SHRC - Shepparton Harness Racing Club

SGRC - Shepparton Greyhound Racing Club

SPC - Shepparton Pony Club

EA -- Equestrian Australia

PCA: Pony Clubs Australia

PCAV - Pony Club Association of Victoria

HRCAV -- Horse Riding Club Association of Victoria

NVSJC - The Northern Victorian Show jumping Club

GRVT - Goulburn River Valley Tourism

DMP - Destination Management Plan

MSS - Municipal Strategic Statement

MOU - Memorandum of Understanding

GOTAFE - Goulburn Ovens Institute of TAFE

RLZ - Rural Living Zone

GRZ -- General Residential Zone

FZ2 - Farming Zone 2

SU4 - Special Use Zone 4

UFZ - Urban Floodway Zone

FO - Floodway Overlay

LSIO - Land Subject to Inundation Overlay



EXECUTIVE SUMMARY

BACKGROUND

Urban Enterprise was appointed to undertake a feasibility study and masterplan for the Goulburn Valley Harness and Greyhound Racing Precinct Investigation Area (**investigation area**) in 2013 by Greater Shepparton City Council.

The masterplan included in this document is the result of extensive consultation and market research into the various uses and options identified for the investigation area. The report has been progressively prepared between 2013 and 2016. The majority of the background analysis for the project was completed in 2013. The masterplan has undergone a number of iterations up to this point to reflect the outcomes of community consultation and new specialist technical reports. The masterplan provided in this document reflects the recent expert analysis into the flooding potential of the investigation area and the noise considerations from the Harness Racing public address system.

VISION

The Goulburn Valley Harness and Greyhound Precinct will continue to grow as an equine and greyhound events hub through the development of additional equine recreation areas, equine focused residential areas, expanded training facilities and quality tourist accommodation.

The masterplan will deliver strong community and economic benefit for Greater Shepparton through the attraction of additional visitors to events, provision of quality training and recreational facilities and the provision of tourism accommodation uses.

The Goulburn Valley Harness and Greyhound Racing Precinct Masterplan will continue to strengthen Greater Shepparton as a premier equine region.

STRATEGIC CONTEXT

The majority of the investigation area is Farming Zone 2 (FZZ), apart from the Harness and Greyhound Racing Precinct which is Special Use Zone 4 (SUZ4). The purpose of Farming Zone 2 is to provide the use of land for agriculture. The purpose for the Special Use Zone 4 is for harness and greyhound racing and a range of entertainment, recreational, commercial and community activities.

A Flood Overlay (FO) and Land Subject to Inundation Overlay (LSIO) exists over the south and North West corners of the precinct, as well as the north east corner. Flood zones and overlays were initially used to guide the preparation of the masterplan. However, more detailed recent investigations have been undertaken into the flooding potential of the investigation area. Specialist water, coastal and environmental consultant engineers, Water Technology, have prepared updated flood mapping for the investigation Area, which was completed in May 2016. The findings from the flood mapping constrain the location of potential future development and this is reflected in the masterplan detailed in Section 9 of the report.

The Greater Shepparton Housing Strategy (2011) has estimated a need for 365 new dwellings per year to meet demand. Low density and rural living are currently underrepresented and reflect a gap in the market. The Greater Shepparton Housing Strategy also identifies the potential for rural living in the investigation area and highlights the importance of careful planning in the 'Kialia Paceway' precinct to minimise land conflicts between the facility and future residents.

Greater Shepparton's Rural Land Use Strategy (2010) highlights the importance of the equine industry to the Goulburn Valley and emphasises its economic value and community contribution to the region.

The Goulburn River Valley Destination Management Plan (2013) identifies the opportunity for the equine and greyhound industry to become a major draw card for the region. The plan also identifies the need

GODESPEN VALUE COUNCIL
 GODESPEN VALUE COUNCIL

for new tourism product to grow yield from the tourism sector such as accommodation targeted to market needs in Shepparton.

OVERVIEW OF THE HARNESS AND GREYHOUND SECTORS

There are 13 greyhound racing clubs in Victoria, with Shepparton being the only club in the north east of the State. This ensures that Shepparton has a large catchment for greyhound races, which includes north east Victoria, the Murray Region and southern NSW.

In 2013, Greyhound Racing Victoria held a total of 937 race meetings with an 11.3% increase in attendance from the previous year.

There are 38 harness racing clubs across Victoria. In 2013, Harness Racing Victoria held 452 race meetings. Shepparton Racing Club is one of many clubs situated in Victoria's north east, however it is one of the strongest performing clubs in the region.

Both the greyhound and harness racing industries have reported strong income growth over the past five years. In the case of the Harness Racing, much of this growth can be attributed to the introduction of Tabcorp Park and its non-racing entertainment, tourism and hospitality functions.

Greyhound Racing Victoria has had strong growth in revenue on the back of a greater share of income from Tabcorp and increased wagering as a result of more race meets.

Industry trends highlight that the opportunity for the Goulburn Valley Harness and Greyhound Racing Precinct is to grow visitation through events, and greater entertainment during race nights. Tabcorp Park provides a good example of how multiple strong revenue streams can be leveraged from Harness Racing facilities and wagering.

There is an opportunity for the Goulburn Valley Harness and Greyhound Precinct to become a premier racing precinct in Regional Victoria.

GOULBURN VALLEY HARNESS AND GREYHOUND RACING CLUBS FACILITIES AND OPERATIONS

The Harness and Greyhound Racing Precinct is largely built out across the site, with little room for broad scale expansion. The Greyhound Racing Club occupies the front of the site, with the Harness and Pony Club situated at the rear.

The precinct is home to excellent function room facilities including the Greyhound Racing Club's function room which accommodates 200 seated patrons. The Harness Racing Club's AH Rathlen Dining room and the Winning Post Complex has a capacity of 400 standing and 250 seated guests respectively.

Discussion with the clubs highlights that there is no requirement for short to medium term expansion of their operations, however both clubs concede that a straight track in the precinct will grow the training potential of the precinct. In the long term, consideration of other ancillary facilities may be made such as gaming facilities, full time bistro function and accommodation. These type of facilities will provide the potential to increase visitation to the precinct and complement the racing functions.

The Harness and Greyhound Racing Clubs would like to see buffers around the precinct to protect any long term potential conflict from residential encroachment that might impact on their long term use.



BUSINESS GROWTH OPPORTUNITIES FOR THE CLUBS

Greater Shepparton is projected to grow substantially over the next 15-20 years. Victoria in Future projects that the Greater Shepparton population will experience 23% growth between 2014 and 2031. This will provide growth in local market demand for function spaces, events and memberships for the clubs.

Greater Shepparton is a key visitor node within the Goulburn River Valley Tourism Region, attracting 1.1 million visitors per annum. A large proportion of visitors to the Goulburn River Valley are visiting for special events or for business reasons. This highlights the strength of business and non-business event markets in Shepparton.

It is estimated that the Harness and Greyhound Racing Precinct attracts around 65,000 visitors per annum, of which around 9,500 are estimated to be overnight visitors to Shepparton. Visitation to the precinct creates demand for food, beverage, accommodation and equine/greyhound services in Shepparton.

There is opportunity for the equine precinct to grow visitation through attracting more social and nonsocial events and through development of the entertainment offer during race nights and non-racing times.

PHYSICAL ISSUES AND OPPORTUNITIES

The key physical issues and opportunities to be considered when preparing the masterplan for the Investigation area include:

- Minimise entry points to the precinct and investigation area from the Goulburn Valley Highway. A
 service road may be implemented to provide access to properties.
- Land on the corner of the Goulburn Valley Highway and River Road will be required to be reserved for potential future road realignment in the long term to support large vehicle transport.
- Entry points should be minimised on River Road as it is a heavy vehicle thoroughfare;
- Improved traffic management at all interactions surrounding the precinct will be required with further development of the investigation area;
- Large areas of the site are subject to flooding and development in these areas should be minimised:
- A gas pipeline travels underground from east to west directly south of the harness and greyhound
 racing precinct. Development cannot be undertaken above the pipeline. A setback of 15 metres
 north and 5 metres south of the pipeline must be adhered to;
- Due to the precinct's distance from water and sewerage treatment plants, it is Goulburn Valley
 Water's preference that conventional residential development in the area be minimised,
 otherwise large and costly infrastructure improvements will be required.
- Channel water is provided to the precinct by Goulburn Murray Water, which provides an important hydraulic control.
- General landscape amenity of the precinct could be improved with tree plantings, trails and way finding signage.

CONSULTATION

The consultation process for the project has occurred over a number of years and in varying formats. The consultation process for the project is outlined below:

- Preparation of project information for stakeholders;
- Project information and invitations to attend a one-on-one interview sent to referral authorities
 and all landowners within and adjoining the investigation area;
- Arrangement of in region consultation including invites to a recreational equine industry workshop, council staff workshop and harness and greyhound industry workshop;
 - In region consultation;
 - Meetings with landowners who responded to the invitation to meet;
 - · Meetings with referral authorities;
 - Workshop with Harness and Greyhound Clubs and State representatives;
 - Meetings with various Council departments; and
 - Workshop with recreation horse industry.
- Presentation of Issues, opportunities and options to steering committee and Greater Shepparton City Council;
- Exhibition of Background Discussion Paper;
- Submissions to Background Discussion Paper received and reviewed;
- Draft Report prepared and presented to Council;
- Exhibition of Draft Report with submissions received and reviewed;
- Preparation of Final Report (this report).

FUTURE LAND USE ASSESSMENT AND RECOMMENDATIONS

The future land use opportunities of the investigation area include rural equine living allotments, rural living allotments, low density residential allotments, equine recreation, commercial, tourism accommodation and equine services.

There is strategic support for low density residential and rural living residential uses in the precinct, however it will be important that these do not adversely impact the existing Harness and Greyhound Racing Precinct. If this were themed for equine, it would build on the synergies with the current Greyhound and Harness Racing functions in the precinct. Initial discussions with representatives of the equine recreation sector suggest a size range of 1 - 2.5 hectares for equine/greyhound lifestyle allotments. Further strategic support shows that the optimum lot sizes for low density residential is between 2,000 and 8,000 sqm.

Strengthening the equine role of the precinct through land provided for equine recreational uses and commercial equine uses will provide greater market demand for equine themed rural living uses. This will also assist in growing the precinct as the home of the equine industry. Discussions with the equine recreational sector highlight a lack of facilities to accommodate the growing needs of clubs in the region. In particular, the pony club has use conflicts with the training undertaken at the rear of the site. The precinct provides the opportunity to collocate a number of the Goulburn Valley's equine recreational clubs into one precinct.

There is market support for visitor accommodation within the investigation area, notably to leverage off visitation to the racing precinct and equine recreation uses, but also to provide accommodation more broadly to Shepparton and the surrounding region.

The precinct is best developed with a mix of the complementary uses listed above. A key outcome for the investigation is to spatially organise these uses in an effective and complementary manner.

MASTERPLAN

The masterplan has been designed to develop a strong integrated precinct that leverages off the existing equine and greyhound events and training role of the Kialia Paceway. Expansion of equine uses including a new purpose designed recreation equine area and rural equine residential will create a strong home for equine sector uses in Greater Shepparton.

The commercial accommodation uses are proposed to leverage from visitation to the precinct, but will also meet accommodation gaps in the Greater Shepparton region.

Low density residential uses will provide a greater diversity in the dwelling stock available in Greater Shepparton, creating a high quality and diverse residential precinct.

Section 9 provides an overview of the masterplan for the investigation area.

ECONOMIC IMPACT OF THE MASTERPLAN

The proposed masterplan for the Equine and Greyhound Precinct will enable the following estimated economic benefits to the Victorian economy:

- \$220.8 million in output and 572 jobs during the construction phases of development;
- A minimum ongoing impact of \$4.9 million in output and 25 jobs.

The vast majority of these jobs will be sourced within Greater Shepparton due to the large scale of Shepparton's construction industry and population base to support ongoing service sector jobs.

The ongoing economic Impact identified is conservative as it does not account for additional expenditure to Greater Shepparton by attracting new visitors to the region outside of accommodation expenditure and expenditure within the Equine and Greyhound Precinct.

8 GREYER SHEPPERTON COUNCIL COUNCIL
B GREYER SHEPPERTON COUNCIL
B GREYER SHEPPERTON COUNCIL

1. INTRODUCTION

1.1. PROJECT OVERVIEW

Urban Enterprise was commissioned by Greater Shepparton City Council to prepare a feasibility study and masterplan for the development of the Goulburn Valley Harness and Greyhound Racing Precinct and surrounding investigation area (investigation area).

The key components of the project include:

- An assessment of the performance of the equine and greyhound industry in Victoria and Greater Shepparton;
- An assessment of the physical constraints of the investigation area;
- Potential future land use opportunities for the investigation area;
- A masterplan to provide direction for future development of the precinct; and
- The estimated economic impact of development of the investigation area.

The feasibility study and masterplan's project steering committee includes:

- The City of Greater Shepparton;
- The Shepparton Harness Racing Club; and
- The Shepparton Greyhound Racing Club.

The role of the project steering committee is to ensure the project brief is delivered by providing background information, as well as contributing to the consultation process. The steering committee is not a part of the decision making process. This role and responsibility rests solely with Greater Shepparton City Council.

The study is informed by Council strategies that identify the precinct as a future growth area of Shepparton, as well as project stakeholders including the Shepparton Harness and Greyhound Racing Clubs, Shepparton equine clubs, referral authorities and landowners within and adjoining the investigation area.

1.2. PROJECT OBJECTIVES

The feasibility study and masterpian will guide the future development of the Goulburn Valley Harness and Greyhound Precinct and surrounding investigation area. The objectives of this study are as follows:

- Understand the strategic context of the precinct Review local planning policy and Council
 documents that identify the precinct as a future growth area of Shepparton. This will require an
 analysis of the adequacy and functionality of current facilities within the precinct.
- Identify the current state of the equine and greyhound industry in Victoria Investigate the strengths
 and weaknesses of the equine and greyhound industry and investigate the regional demand for an
 upgrade or extension of facilities within the precinct.
- Assess potential demand and relative competitiveness for this precinct within the region and Victoria – Identify the regional catchment for this precinct and assess competing precincts in the region.
- Determine the economic impact of any proposed development to Greater Shepparton and the region – Assess the economic outcomes in terms of employment, tourism and the equine industry value add.
- Evaluate the development costs Assess the development cost associated with potential improvements to the racing complex and surrounding areas, and undertake a cost benefit analysis.



- Investigate the viability of ancillary activities within the precinct Investigate complementary
 activities to harness racing and greyhound racing that could be established within the precinct as a
 means of leveraging off existing operations.
- Investigate how the development of the precinct could be delivered including funding sources and land ownership within the precinct.

1.3. METHODOLOGY

Figure 1 shows the step by step methodology for the Goulburn Valley Harness and Greyhound Racing Precinct Feasibility Study.

The project has been delivered in five key stages as follows:

- 1. Inception, Background Review and Consultation
 - Project Inception including agreement of the scope of works, project context and site visits.
 - Literature Review providing a review of background information, literature and key policy/strategy.
 - Consultation extensive stakeholder consultation with the project steering committee, key
 Council departments, referral authorities and landowners within the precinct and adjoining
 the investigation area.
- 2. Feasibility Study [Background Discussion Paper]
 - Regional Positioning providing an assessment of the importance of the facility to the region and the potential to be positioned as a regional leader in the equine industry.
 - Analysis of Existing Conditions an audit and condition report of existing facilities.
 - Market Analysis including investigation of current uses, identification of demand and a review of market trends and potential markets.

- Assessment of Development Alternatives examining the range of facilities and activities for inclusion in the masterplan and an assessment of potential development scenarios; with the ultimate selection of a preferred development alternative.
- Economic considerations analysing the viability of proposals, the economic impact of the
 preferred development alternative and potential funding opportunities.

Recommendations

 Following consultation of the Background Discussion Paper a recommended concept was proposed.

4. Masterplan & Draft Report

 Preparation of a masterplan for the investigation area — to address the key objectives and recommended concept detailed in a Draft Report.

5. Final Reporting

Final Report — the delivery of a final report that succinctly summaries all elements of the
project in a consolidated report, including feedback on the Draft Report.

FIGURE 1 OVERVIEW OF METHODOLOGY



10 GODESTAN VALLEY EQUINE AND GREYNOWND RACING PRECINCT FEASIBILITY AND MASTERPLI

1.3.1. CONSULTATION PROCESS

Urban Enterprise conducted stakeholder workshops with the steering committee and recreational equine and greyhound clubs, as well as one-on-one meetings with council staff, referral authorities and affected land owners located within and adjoining the investigation area. The consultation process helped identify physical constraints and issues associated with the investigation area and presented potential opportunities for the future direction and development of the precinct.

The consultation process included the following steps:

- Preparation of project information for stakeholders;
- Project information and invitations to attend a one-on-one interview sent to referral authorities and all landowners within and adjoining the investigation area;
- Arrangement of in region consultation including invites to a recreational equine industry workshop, council staff workshop and harness and greyhound industry workshop;
 - In region consultation;
 - Meetings with landowners who responded to the invitation to meet;
 - Meetings with referral authorities;
 - Workshop with Harness and Greyhound Clubs and State representatives;
 - Meetings with various Council departments; and
 - Workshop with recreation horse industry.
- Presentation of Issues, opportunities and options to steering committee and Greater Shepparton City Council;
- Exhibition of Background Discussion Paper;
- Submissions to Background Discussion Paper received and reviewed;
- Draft Report prepared and presented to Council;
- Exhibition of Draft Report with submissions received and reviewed;
- Preparation of Final Report.

1.4. KEY STAKEHOLDERS

PROJECT STEERING COMMITTEE

The project steering committee consists of representatives from:

- · Greater Shepparton City Council;
- · The Shepparton Harness Racing Club; and
- The Shepparton Greyhound Racing Club.

The role of the project steering committee is to ensure the project brief is delivered by providing background information and contributing to the consultation process. The steering committee is not a part of the decision making process, this role and responsibility rests solely with the Greater Shepparton City Council.

Urban Enterprise conducted a workshop with the project steering committee to understand existing conditions for the racing precinct, and understand current operations. The workshop helped inform an understanding of the physical constraints and opportunities for the precinct.

REFERRAL AUTHORITIES

Urban Enterprise invited a number of referral authorities to participate in the consultation process. Thirty minute sessions were allocated for each authority in order to understand existing conditions. Urban Enterprise met with the following authorities: Vic Roads, Goulburn Valley Water, Goulburn Murray Water, Department of Primary Industries, GRVT and Tourism Greater Shepparton.

Referral authorities that were invited to participate, but could not attend include: Goulburn Broken Catchment Authority, CFA, APA Group, Powercor Australia, EPA and PTV. However, a number of these referral authorities made submissions to the Draft Report, including APA Group, Goulburn Broken Catchment Authority, the CFA and PTV.

COUNCIL STAFF

Urban Enterprise met with a number of council staff from several departments including representatives from Strategic Planning, Sustainability and Environment, Events and Tourism, Waste Management and Property.

LANDOWNERS

Landowners were formally contacted by Greater Shepparton City Council to participate and contribute in the consultation process. Landowners were informed of the project brief, as well as notified of specific times and dates in which consultation sessions would be occurring. Several weeks prior to the allocated dates, landowners were sent a letter in the post outlining the purpose of the study and the importance for them to contribute in the process to aid in understanding certain aspirations and opportunities for the investigation area, as well as physical issues and contraints.

Landowners were instructed to contact Urban Enterprise to book a specific thirty minute one-on-one session at the Greater Shepparton City Council offices.

Landoweners have subsequently been provided with opporutnity to provide comment on the Background Discussion Paper and the Draft Report.

EQUINE CLUBS

Urban Enterprise conducted a workshop with the region's equine clubs to gain an understanding of physical issues facing the clubs, as well as the potential opportunities for equine clubs in the future. The following equestrian clubs attended the workshop: Shepparton Pony Club, Goulburn Valley Equestrian Club, Southern Seven Cutting Horse Association, Goulburn Valley Show Jumping Club and Goulburn Valley Pony Club.

Follow up meetings were conducted with the Shepparton Pony Club and Goulburn Valley Equestrian Club to determine their space and facilities requirements.

1.5. SITE DETAILS

The report refers to two separate areas including:

- The Investigation Area; and
- The Goulburn Valley Harness and Greyhound Racing Precinct.

INVESTIGATION AREA

The Investigation Area for this project is the area that is enclosed by the Goulburn Valley Highway, Mitchell Road, Archer Road and River Road, located in Kialla, Greater Shepparton. The area of the precinct is approximately 3.1 km² (310 hectares).

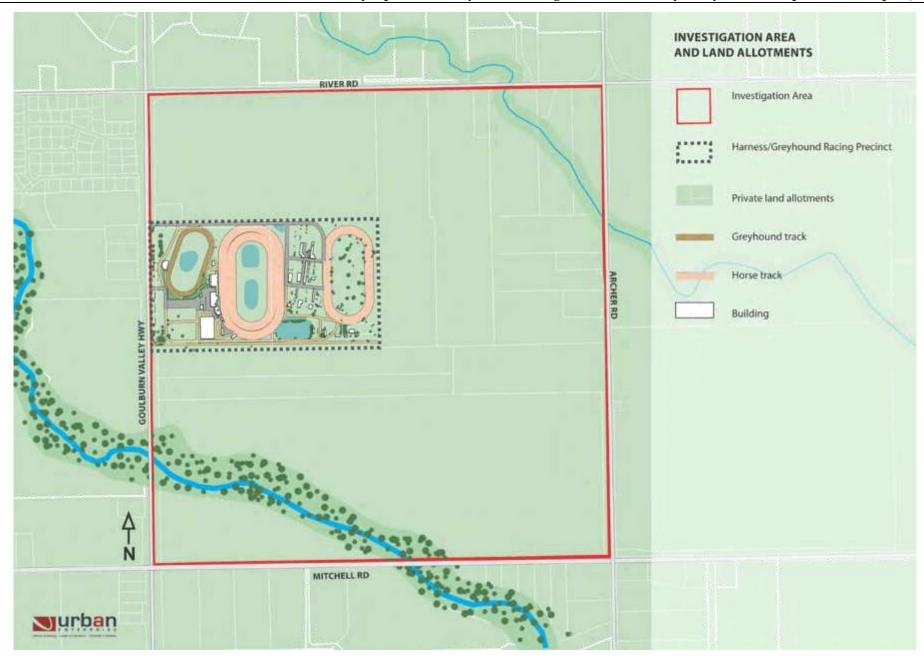
The investigation area is approximately 7.5 km south of the Shepparton CBD along the Goulburn Valley Highway. The Seven Creeks runs through the south west corner of the precinct.

Apart from the Harness and Greyhound Racing Precinct, the investigation area consists of privately owned allotments.

GOULBURN VALLEY HARNESS AND GREYHOUND RACING PRECINCT

The Harness and Greyhound Racing Precinct is defined by the Special Use Zone 4. The area includes the Shepparton Harness and Greyhound Racing Clubs and their ancillary facilities, as well as the training facilities, which includes a training track and stables. The area is located directly behind the harness racing track. The area is shared between the Shepparton Harness Racing Club and the Shepparton Pony Club.

There is one access point to the Shepparton Harness and Greyhound Racing Precinct from the Goulburn Valley Highway.



2. STRATEGIC CONTEXT

2.1. INTRODUCTION

This section analyses key background and reference documents, which will highlight any significant documentation or strategic work related to the equine and tourism industry, Shepparton's residential market, and the precinct and investigation area.

Literature reviewed in this section include:

- Greater Shepparton Planning Scheme;
- Greater Shepparton Housing Strategy (2011);
- Greater Shepparton Council Plan and Strategic Resources Plan (2009-2013);
- Greater Shepparton 2030 Plan;
- Regional Rural Land Use Strategy (2010);
- Greater Shepparton Economic Development Strategy (2009-2012);
- Goulburn River Valley Tourism Development Plan (2011-2016); and
- Goulburn River Valley Destination Management Plan (2013).

2.2. KEY FINDINGS

The majority of the investigation area is Farming Zone 2 (FZ2), apart from the Harness and Greyhound Racing Precinct which is Special Use Zone 4 (SUZ4). The purpose of Farming Zone 2 is to provide the use of land for agriculture. The purpose for the Special Use Zone for the Harness and Greyhound Racing Precinct is for horse racing and a range of entertainment, recreational, commercial and community activities.

A Flood Overlay (FO) and Land Subject to Inundation Overlay (LSIO) exists over the south and north west corners of the precinct, as well as the north east corner. These zones and overlays restrict the level of development that can occur.

The Greater Shepparton Housing Strategy (2011) has estimated a need for 365 new dwellings per year to meet demand; low density, rural living is limited and currently indicates a gap in the market. The Greater Shepparton Housing Strategy also identifies the potential for rural living in the investigation area and highlights the importance of careful planning in the Kialla Paceway precinct to minimise land conflicts between the facility and future residents.

The Greater Shepparton Rural Land Use Strategy (2010) highlights the importance of the equine industry to the Goulburn Valley region and emphasises its economic value to the region

The Goulburn River Valley Destination Management Plan (2013) identifies the opportunity for the equine and greyhound industry to become a major draw card for the region. The plan also identifies the need for new tourism product to grow yield from the tourism sector such as accommodation targeted to market need.

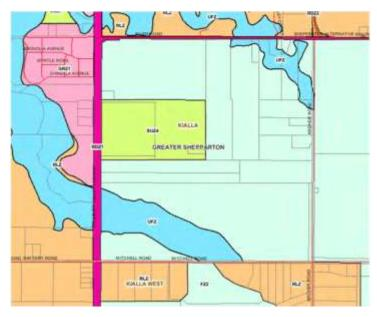
2.3. PLANNING ZONES

Figure 2 shows the planning zones for the land within and adjoining the investigation area. The majority of land within the investigation area is Farming Zone 2 (FZ2). The Harness and Greyhound Racing Precinct adjoining The Goulburn Valley Highway is a Special Use Zone (SUZ4) and Seven Creeks which runs through the south west corner and the tributary of the Seven Creeks which runs through the north east corner of Investigation Area 1 is an Urban Floodway Zone (UF2).

Across the Goulburn Valley Highway, directly west of the investigation area, is General Residential Zone (GRZ1) and Rural Living Zone (RLZ). The land directly north and directly south of the investigation area is Rural Living Zone (RLZ) and the land directly east of the investigation area is Farming Zone 2 (FZ2).

Recent flood mapping for the Investigation Area and surrounding land areas has been prepared, which supersedes the Urban Floodway Zones identified in Figure 2. The findings from the flood mapping are reflected in the masterplan and are detailed in Section 7.

FIGURE 2 PLANNING ZONES - INVESTIGATION AREA



Source: Ricrotog Major Oction

2.3.1. SUMMARY OF ZONING PERMIT REQUIREMENTS

Table 1 summarises the permit requirements across each of the zones, sourced from the Greater Shepparton Planning Scheme's table of uses. Tale 1 is a general summary of permit requirements, and does not take into account unique requirements.

TABLE 1 SUMMARY OF PERMIT REQUIREMENTS FOR PLANNING ZONES

USE	GRZ	RLZ	FZ2	SUZ4	UFZ
Dwelling					
Subdivision					
Building/works					
Accommodation					
Camping/caravan					
B&B					
Agriculture					
Leisure & recreation					
Retail Premises					
Animal keeping					
Animal boarding					
Horse stables					

2.3.2. SUMMARY OF ZONES

The following outlines the purpose of use for each zone and summarises the key clauses and schedules that directly relate to the land within and directly adjoining the investigation area.

GENERAL RESIDENTIAL ZONE

Clause 32.08 of the Greater Shepparton Planning Scheme states that the purpose of the General Residential Zone is to:

- "Provide a diversity of housing types and moderate housing growth in locations affering good access to services and transport.
- Encourage residential development that respects the neighbourhood character.
- In appropriate locations, to allow educational, recreational, religious, community and a limited range of other non-residential uses to serve local community needs."

The General Residential Zone, which is located directly west of the investigation area, does not require a permit for a dwelling, a bed and breakfast (no more than ten persons) and animal keeping (under two animals). However, a permit is required for subdivision, building and works, accommodation (other than B&B) and formal leisure and recreation. Animal boarding and horse stables are prohibited in the General Residential Zone.

RURAL LIVING ZONE

Clause 35.03 of the Greater Shepparton Planning Scheme state that the purpose of the Rural Living Zone is to:

- "Provide for residential use in a rural environment.
- Provide for agricultural land uses which do not adversely affect the amenity of surrounding land uses.
- Protect and enhance the natural resources, biodiversity and landscape and heritage values of the area.

 Encourage use and development of land based on comprehensive and sustainable land management practices and infrastructure provision."

Rural living zone is located directly north of the investigation area and there are no permits required for a dwelling, B&B (no more than ten persons), animal keeping and informal outdoor recreation. A permit is required for subdivision, building and works, accommodation (other than B&B), agriculture and leisure and recreation. Retail premises are prohibited under section 2 of clause 35.03-1.

FARMING ZONE 2

Clause 35.07 of the Greater Shepparton Planning Scheme states that the purpose of the Farming Zone is to:

- Provide for the use of land for agriculture.
- Encourage the retention of productive agricultural land.
- Ensure that non-agricultural uses, including dwellings, do not adversely affect the use of land for agriculture.
- Encourage the retention of employment and population to support rural communities.
- Encourage use and development of land based on comprehensive and sustainable land management practices and infrastructure provision."

The majority of the investigation area is farming zone 2 (apart from the harness and greyhound racing precinct). Farming zone 2 does not require a permit for a dwelling as well as agriculture and animal keeping. A permit is required for subdivision, accommodation, camping and caravan, B&B and leisure and recreation. Retail premises are prohibited.

SPECIAL USE ZONE 4

Schedule four to Clause 37.01 of the Greater Shepparton Planning Scheme states that the purpose of the Special Use Zone 4 is to:

- "Provide for the use of the Kialla Paceway for horse racing and a range of entertainment, recreational, commercial and community activities.
- Encourage the multiple use of land and buildings within the Kialla Paceway in order to facilitate its usage throughout the year.
- Ensure that the combination of uses, their density, and the scale and character of any development do not
 prejudice the amenity of surrounding land.
- Ensure that the future use and development of the Kialla Paceway occurs in a planned and orderly manner."

The Shepparton Harness and Greyhound Racing Precinct is a Special Use Zone 4. This relates specifically to Kialla Paceway and is designated for horse and greyhound racing and a range of entertainment, recreational, commercial and community activities.

Building and works and leisure and recreation infrastructure require permits.

URBAN FLOODWAY ZONE

Clause 37.03 of the Greater Shepparton Planning Scheme states that the purpose of the Urban Floodway Zone is to:

- "Identify waterways, major floodpaths, drainage depressions and high hazard areas within urban areas which have the greatest risk and frequency of being affected by flooding.
- Ensure that any development maintains the free passage and temporary storage of floodwater, minimises
 flood damage and is compatible with flood hazard, local drainage conditions and the minimisation of soil
 erosion, sedimentation and silting.
- Protect water quality and waterways as natural resources.

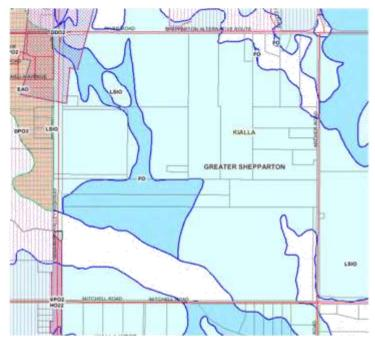


2.4. PLANNING OVERLAYS

Figure 3 shows the planning overlays that currently exist on the land within and adjoining the investigation area. Due to the Seven Creeks running through the south west corner and the tributary of Seven Creeks running through the north east of the investigation area, the precinct is subject to flooding and inundation.

A Flood Overlay (FO) affects a portion of the investigation area. A Land Subject to Inundation Overlay (LSIO) affects a large portion of the land. However, recent flood mapping for the investigation Area and surrounding land areas has been prepared, which supersedes the FO and LSIO identified in Figure 3. The findings from the flood mapping are reflected in the masterplan and are detailed further in Section 7.

FIGURE 3 PLANNING OVERLAYS INVESTIGATION AREA



States statement (Australia

2.4.1. SUMMARY OF OVERLAY PERMIT REQUIREMENTS

Planning overlays are detailed with specific allowances and restrictions. Permits are required for subdivision and building and works. Refer to Table 2 for a summary of overlay planning permit requirements.

TABLE 2 SUMMARY OF PERMIT REQUIREMENTS FOR PLANNING OVERLAYS

	FO	LSI0
Permit Required		
Building and Works	Fence, roadworks, bicycle paths and trails	A fence, roadworks, rainwater tank with a capacity of less than 4500 litres, flood mitigation works
Subdivision	The subdivision must not create any new lots, which are entirely within this overlay. This does not apply if the subdivision creates a lot, which is to be transferred to an authority for a public purpose.	Permit required to subdivide land
No Permit Requi	red	
Building and Works	A single or multiple industrial, retail or office building extension, a single or multiple dwelling extension, a sportsground, racecourse or recreation area (with no permanent grandstand or raised viewing area), pathways and trails constructed at general natural surface elevation, playground and roadworks carried out by a public authority.	A new dwelling within Residential 1 Zones of Mooroopna, Shepparton and Tatura, an upper storey extension to an existing building within the existing building footprint, an agricultural shed (other than one used for industrial, retail or office purposes and a sportsground, racecourse or recreation area (with no permanent grandistand or raised viewing area), pathways and trails constructed at general natural surface elevation, playground.

2.4.2. SUMMARY OF OVERLAYS

The following provides a summary of each of the overlays affecting the land within and directly adjoining the investigation area.

FLOODWAY OVERLAY

Clause 44.03 of the Greater Shepparton Planning Scheme states that the purpose of a floodway overlay

- "Identify waterways, major floodpaths, drainage depressions and high hazard areas which have the greatest risk and frequency of being affected by flooding,
- Ensure that any development maintains the free passage and temporary storage of floodwater, minimises flood damage and is compatible with flood hazard, local drainage conditions and the minimisation of soil erasion, sedimentation and silting.
- Protect water quality and waterways as natural resources in accordance with the provisions of relevant State Environment Protection Policies, and particularly in accordance with Clauses 33 and 35 of the State Environment Protection Policy (Waters of Victoria).
- Ensure that development maintains or improves river and wetland health, waterway protection and flood plain health."

LAND SUBJECT TO INUNDATION OVERLAY

Clause 44.04 of the Greater Shepparton Planning Scheme states that the purpose of the Land Subject to Inundation Overlay is to:

 "Identify land in a flood storage or flood fringe area affected by the 1 in 100-year flood or any other area determined by the floodplain management authority.





- Ensure that development mointains the free passage and temporary storage of floodwaters, minimises flood damage, is compatible with the flood hazard and local drainage canditions and will not cause any significant rise in flood level or flow velocity.
- Protect water quality in accordance with the provisions of relevant State Environment
- Ensure that development maintains or improves river and wetland health, waterway protection and flood
 plain health."

2.5. LITERATURE REVIEW

The literature review provides a summary of Greater Shepparton and equine/greyhound related documents so that this project aligns with the policy of local/regional equine and greyhound industry as well as any future residential/housing/population projections and locations in Greater Shepparton.

2.5.1. COUNCIL POLICY

GREATER SHEPPARTON MUNICIPAL STRATEGIC STATEMENT

The Municipal Strategic Statement (MSS) is a concise statement of the key strategic planning, land use and development objectives for the municipality and the strategies and actions for achieving the objectives.

The MSS identifies several investigation areas that have been earmarked for potential future housing settlement in the framework plans. These areas have been identified as potential future areas to be rezoned or for high density residential development due to their proximity to amenity and growth areas. The two investigation areas in Kialia include:

- Investigation Area 1 Kialia Paceway and Shepparton Greyhound Racing environs. This area surrounds and
 includes the greyhound and trotting facilities and is directly adjacent to the Shepparton South Growth
 Corridor. There is patential to extend services to this land. However, future residential development within
 this area will be dependent on amenity issues such as lighting, noise, adour and dust being addressed to
 ensure that the long term interests of the racing facilities are protected.
- Investigation Area 2 Raftery Road, Kiallo. The land is adjacent to the Shepparton South Growth Corridor
 and is situated between the Seven Creeks and Goulburn River corridors. Development is currently restricted
 by the 8ha minimum lot site under the Rural Living Zone. Higher density development is dependent on issues
 relating to servicing, flooding and the environmental assets of the two river corridors being resolved.

The Kialla Paceway investigation area has the potential to be rezoned as residential, however there are concerns of noise, light and odour pollution from the Harness and Greyhound racing precinct. Any future development mustn't interfere with the long term interests and operations of the racing clubs.

The Municipal Strategic Statement (MSS) makes reference to future residential development. It states that the municipality must ensure that there is an adequate land supply for residential and rural residential purposes, as well as promoting a choice and variety of housing.

The need for housing diversity and choice is advocated in State Planning Policy and is reflected in Clause 21.05-1 of council's MSS. In addition, the predominant form of housing in Shepparton is a detached three to four-bedroom house on a large lot.

GREATER SHEPPARTON HOUSING STRATEGY (2011)

The Greater Shepparton Housing Strategy was prepared in order to provide a guide for the future provision and long term identification of residential land within the municipality.

The Greater Shepparton Housing Strategy (2011) has estimated that accommodating the growing population will require an additional 9,100 dwellings by 2031. This means that an average of 365 new dwellings will be needed every year to meet demand. Additional land for residential development will be required. While there is more than sufficient residential zoned land to accommodate conventional residential development over the next 10-20 years, opportunities for low density and rural living are quite limited.

Some of the relevant strategic directions of the Greater Shepparton Housing Strategy (2011) are:

- Locate residential development in locations appropriate to its intended use;
- Create sustainable living environments which conserve land and energy and are integrated with
 existing networks and systems; and
- Provide a diversity of housing options which become long-term assets to their neighbourhood.

The housing strategy plans for a mix of housing to be located in proximity to shops, jobs, public transport, entertainment and open space. This will allow people to take advantage of local amenity and services and spread the benefits of these areas as widely as possible.

Greater Shepparton currently has approximately 5,000 ha of zoned residential land which consist of 2,400 ha of Residential Zone 1 (R1Z), 775 ha of Low Density Residential Zone (LDRZ), and 1,000 ha of Rural Living Zone (RLZ).

The Greater Shepparton Housing Strategy also acknowledges that the Investigation area is a potential location for future low density residential and rural living:

"Low Density Residential and Rural Living development has been limited in Greater Shepparton in recent times. There is anecdotal evidence that the current minimum lot size of 8ha within the Rural Living Zone (RLZ) is inhibiting further development. Other explanations include the reluctance of landholders to subdivide land where there is a perception that there could be further development and resoning opportunities for higher densities".

And;

"There is some potential for rural living and low density within the current growth boundaries of Shepparton, Mooraapna and Kialla, however the location of these developments should not inhibit the future growth of the urban area and encourage land banking or leapfrogging. One example is the Kialla Paceway precinct that will require careful planning to minimise land use conflicts between this facility and future residents".

GREATER SHEPPARTON 2030 PLAN

The Greater Shepparton 2030 Plan was prepared in order to build sustainable economic activity and maximise the quality of life in the municipality over the next 20 years.

Some key predictions in the plan for housing and settlement for the next 20 years include:

- "The municipality's population will continue to grow from its current level of 59,660 persons towards 71,000
 persons in 2021 and on to 75,700 persons by 2030. The multicultural and ethnic base will broaden and
 expand and the obariginal community will remain a significant group in the local area.
- The size of households will decrease towards 2.7 persons per household; household structures will become
 more diverse and complex leading to a need for greater diversity in house types for a broad range of socioeconomic characteristics.
- The overall population will "age" with the "baby boomers" moving into the latter part of their life cycle with
 a consequential greater demand upon health and support services and housing specifically suited to the
 needs of this sector.
- The emiranment and climatic benefits of the region, linked to an exodus to regional centres and coastal
 areas (within convenient access to the metropolitan areas) will see higher rates of persons attracted to the
 region for retirement and lifestyle reasons.
- The demand for rural residential environments will be tempered by greater concern to protect the productive capacity of sails and areas of native vegetation, provide services efficiently and cut dependence on fossil fuels to access facilities."

The plan outlines a number of factors that will influence the siting and layout of new residential areas. Some of these factors include:

- Access to services;
- Water management;
- Energy efficiency: and

Provision of diverse housing apportunities.

REGIONAL RURAL LAND USE STRATEGY (2010)

The purpose of this strategy is to develop consistent strategies and regulatory controls for the management of land use and development across the regions rural land.

The Regional Rural Land Use Strategy (2010) highlights the economic value and contribution of the horse racing industry within the Goulburn Valley.

The Strategy provides the following economic indicators for the Goulburn Valley Equine Industry:

- The GV region produces approximately 60% of all Victorian foals from many of the nation's key breeders and trainers.
- In 2007, the Victorian harness racing industry had an estimated value of \$700 million per annum
 that included a significant employment component with over 11,000 people employed across the
 State. It is estimated that approximately \$72 million of industry value is derived out of the Goulburn
 Valley.
- \$36 million p.a. in Industry turnover associated with racing, breeding and training activities.
- \$24 million p.a. in on-course and off-course wagering associated with the GV Region's harness racing meetings.
- \$12 million pa generated in State and Federal taxes levied on the GV Region's harness racing activities³.

The thoroughbred racing industry within the Goulburn Valley:

- Generates some \$97 million annually in real gross value added, and equivalent to 6% of real gross value added in the industry in Victoria.
- Comprises 251 breeders, 210 trainers and 1,931 owners.

Essential Economics, 2007

- Generates \$23.9 million annually in expenditures by breeders and trainers.
- Supports 1,130 full-time jobs.
- Generates \$8.5 million in tax revenue to State Government and \$10.5 million in tax revenue to Commonwealth Government.
- Generates total wagering of \$239 million annually of which 95% is TAB off course.

Other significant factors within this strategy include:

- · Horse racing has a positive social outcome for regional communities as it is important in providing community identity, social cohesion and facilities for community use and enjoyment.
- Kialla is recognised as a development area for rural living for residents to create hobby or lifestyle farms.

GREATER SHEPPARTON ECONOMIC DEVELOPMENT STRATEGY (2009-2012)

The Greater Shepparton Economic Development Strategy is intended to increase the Council's capacity to identify and pursue economic development initiatives. The focus is identifying opportunities to promote investment and employment growth within a continually changing domestic and international economic and environmental landscape.

The Greater Shepparton Economic Development Strategy (2009-2012) makes a number of references to the Shepparton residential market, as well as population growth and housing projections.

Greater Shepparton's residential property sales reflect the general pattern for regional Victoria. The projected growth in Greater Shepparton's resident population between 2009 and 2026 is an additional 10,000 persons, representing an average annual increase of 0.9%. This growth will have important economic development implications for the municipality, including the need to provide a significant number of new residential dwellings and a requirement for greater job creation, as well as expanding and improving the provision of infrastructure and services.

2.5.2. TOURISM DEVELOPMENT PLANS

GOULBURN RIVER VALLEY TOURISM DEVELOPMENT PLAN (2011-2016)

A tourism development strategy for Mitchell, Strathbogie, Greater Shepparton and Murrindindi Shires, the Goulburn River Vailey Tourism Development Plan (2011-2016) identifies existing equine facilities and services as well as equine tourism opportunities in the region.

The region is home to providers of specialist services, such as the Equine Hospital in Shepparton, and two post-secondary education institutions offer specialist equine-related courses in the region -- The National Centre for Equine Education at Goulburn Ovens Institute of TAFE (GOTAFE) and Northern Metropolitan Institute of TAFE.

The development plan identifies a number of equine tourism opportunities, and they include:

- Continue to develop the Equine industry: Equine festival, special race meetings, special tickets and passes, Horse parade, a festival dinner.
- Equine tourism packages: Food, wine and horse stud visits combined with accommodation, bus trips to view equine activities.
- Support the development of 'horse-friendly' accommodation: Equine symposium.
- Establish communication linkages with appropriate equine organisations.
- Develop an equine regional calendar of events.
- Develop on-farm viewing platforms.
- Attract new investment in accommodation to the region.
- Undertake a rural tourism planning review, to identify rural precincts which could be rezoned to support rural tourism development.

GOULBURN RIVER VALLEY DESTINATION MANAGEMENT PLAN (2013)

The Goulburn River Valley Destination Management Plan (DMP) was prepared on behalf of Goulburn River Valley Tourism (GRVT), to provide a strategic approach to growing tourism in the Goulburn River Valley (GRV) region; aligning with key visitor needs and building on the GRV region's existing strengths.

All four Local Government municipalities within the Goulburn River Valley Tourism Region (Greater Shepparton, Strathbogie, Mitchell and Murrindindi) are supportive of the equine industry and support the development of linkages with the tourism industry.

The DMP identifies a number of priority tourism projects that will look to strengthen destinations within the Goulburn River Valley Region.

In particular, the Goulburn Valley Equine Precinct is identified with the need to investigate the option to redevelop the Goulburn River Equine and Greyhound Precinct to position Shepparton and the Goulburn River Valley as a premier destination for racing, breeding, and equine education.

Other key opportunities for Shepparton which should be considered are:

- Shepparton Events Program: Identify event locations and engage with potential event organisers
 and operators. Secure access and use of events sites and promote co-operation between events
 operators and relevant Council Departments. Promote and market events regionally to target
 segments as part of the formal events calendar.
- Goulburn Valley Harness and Greyhound Racing Precinct: Support the undertaking of a masterplan
 and feasibility study in order to guide the future development of the Goulburn Valley Equine and
 Greyhound Precinct. This work will provide the framework for decision making and a platform for
 further detailed planning, design, funding and implementation.

Investigate Farm Gate Opportunities (Accommodation, Produce, and Retail): Identify farm gate
businesses with the potential for tourism product. Provide business support and notify businesses
of changes to the Farming Zone, and the potential impact on tourism opportunities.

3. PROFILE OF THE HARNESS AND GREYHOUND RACING CLUBS

3.1. INTRODUCTION

This section provides a profile of Victoria's greyhound and harness racing industries. Key statistics include number of existing greyhound racing clubs and tracks, number of race meetings and attendees.

This section draws on information provided to Urban Enterprise from both sectors including annual reports and financial data.

3.2. KEY FINDINGS

There are 13 greyhound racing clubs in Victoria, with Shepparton the only club in the north east of the State. This ensures that Shepparton has a large catchment for races which includes north east Victoria, the Murray Region and southern NSW.

In 2013, Greyhound Racing Victoria held a total of 937 race meetings with an 11.3% increase in attendance from the previous year.

There are 39 harness racing clubs across Victoria and in 2013, Harness Racing Victoria held 452 race

Both the greyhound and harness racing industries have reported strong income growth over the past five years. In the case of the Harness Racing, much of this growth can be attributed to the introduction of Tabcorp Park and its non-racing entertainment, tourism and hospitality functions.

Greyhound Racing Victoria has had strong growth in revenue on the back of a greater share of income from TABCORP and increased wagering as a result of more race meets.

Industry trends highlight that the opportunity for the Goulburn Vailey Harness and Greyhound Racing Precinct is to grow visitation through events, and greater entertainment during race nights. Tabcorp Park provides a good example of how multiple strong revenue streams can be leveraged from Harness Racing facilities in addition to wagering.





3.3. VICTORIAN GREYHOUND RACING INDUSTRY

3.3.1. PROFILE OF VICTORIA'S GREYHOUND INDUSTRY

There are 71 Greyhound Racing Clubs in Australia, of those, 13 are operating in Victoria. According to Greyhounds Australia there were approximately 933 race meetings in Victoria during 2011, with 10,607 races.

2013 was a strong year for the greyhound racing industry in Victoria, including a five-year high for income, race meetings and attendance. Refer to Table 3 for a comprehensive list of Greyhound Racing Victoria's key industry statistics for 2013.

VICTORIAN RACING CLUBS

There are 13 Greyhound Racing Clubs currently operating in Victoria, Sandown being the premier racing club in the state hosting two race meetings per week. Shepparton has the potential to become a premier greyhound racing track as it too hosts 104 race meetings per annum. Clubs include:

- Bendigo;
- Geelong:
- Meadows;
- Shepparton;
- Warrnambool;
- Ballarat;
- Healesville:
- Sale
- Traralgon;
- Cranbourne;

- Horsham;
- Sandown; and
- Warragul.

Figure 4 shows the location of Greyhound Racing Clubs in Victoria, highlighting that Shepparton is the only club in the north east of the state.

FIGURE 4 EXISTING GREYHOUND RACING CLUBS - VIC



6 GONEDIA WALLES FRUIRS AND GREYBOURD BACING PRECINCY FRASHBELTY AND MASYCRPLAN

TABLE 3 KEY INDUSTRY STATISTICS - GREYHOUND RACING VICTORIA 2013

Club	Number of Race Meetings	Attendance
Meadows	104	32,018
Sandown	105	35,943
Total Metro	209	67,961
Ballarat	67	9,010
Bendigo	97	10,337
Cranbourne	53	10,620
Geelong	103	10,459
Healesville.	56	6,859
Horsham	49	5,319
Sale	58	28,330
Shepparton	100	8,877
Traralgon	54	5,573
Warragul	98	12,749
Warrnambool	59	11,696
Total Country	728	119,829
Total	937	187,790

Source: Greyhould Repoglifistoria Annual Report, 2010

3.4. TRENDS

Figure 5 provides an overview of the Greyhound Industry performance in Victoria. Income has grown significantly for Greyhound Racing Victoria due to:

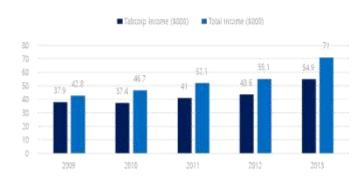
- An overall increase in funding from the new wagering licence with Tabcorp that was also assisted by overall wagering revenues performing above budget;
- The Victorian Racing Industry obtained the benefit of a new joint venture with Tabcorp called "Premium Gateway International" that provided GRV with an additional \$0.5 million in Income and given the relevance of international wagering is likely to be an important source of income to GRV:
- Racefields income increased by \$4.1 million (43.1 per cent increase).

The greyhound industry is in a strong position, and Shepparton has been a strong regional performer. The growth of Shepparton is observed through increases in race days and wagering as a result.

Shepparton, being the only GRV track in Victoria's north east, highlights strong growth potential for the Shepparton Greyhound Racing Club.



FIGURE 5 TRENDS IN INDUSTRY REVENUE/INCOME (GRV)



Stone: Greybound Racing Vitteria Annual Report

3.4.1. FUTURE OBJECTIVES

The Greyhound Racing Victoria Strategic Plan identifies the following areas of focus for developing the industry:

- · Greyhound welfare excellence;
- Racing operations excellence;
- · Membership experience excellence;
- Club enablement excellence;
- Wagering operations excellence;
- People and culture excellence;
- Technology, systems and processes excellence; and
- · Brand, reputation and stakeholder engagement excellence.

3.5. VICTORIAN HARNESS RACING INDUSTRY

3.5.1. PROFILE OF VICTORIA'S HARNESS RACING INDUSTRY

There are 117 Harness Racing Clubs in Australia, operating at 97 race tracks. Of those, 39 are located in Victoria. There are approximately 500 harness race meetings in Victoria alone, with 4,006 races and 3,303 club members.

In 2013, Harness Racing Victoria held 452 race meetings (TAB), with 3,814 races involving 4,099 horses.

FIGURE 6 EXISTING HARNESS RACING CLUBS



28 GONLOWN VALLYS FOUNDS AND GREYBOOMD BACHNG PRECINCY FRASHBELTY AND MASTERPLAN STRATES SHEPPARTON CITY COUNCIL

HARNESS RACING CLUBS - VIC

There are 39 harness racing clubs currently operating in Victoria. The majority of harness racing clubs in Victoria are found in a cluster throughout the Murray region, High Country and the Goulburn River Valley region. The Goulburn Valley Harness and Greyhound Racing Precinct's proximity to surrounding harness racing clubs suggests that it has the potential to attract visitors to the precinct for equine related events, and as a result has the opportunity to become a premier equine destination in the region. Harness racing Clubs in Victoria include:

- Ararat:
- Cobram:
- Kilmore;
- Nyah;
- Terang;
- Bacchus Marsh;
- Echuca:
- Kyabram;
- Ouyen;
- Wangaratta;
- Ballarat;
- Kyneton;
- Robinvale:

- Boort;
- Hamilton;
- Mildura:
- St Arnaud;
- Yarrambat;
- Charlton;
- Horsham;
- Mooroopna;
- Stawell;
- Melton:
- Sebastian;
- Warrnambook;
- Gunbower:

- Warragul;
- Bendigo;
- Geelong:
- Cranbourne;
- Donald
- Wedderburn

- Maryborough;
- Shepparton;
- Yarra Valley.
- Benalla;
- Swan Hill

TABLE 4 KEY INDUSTRY STATISTICS - 2013

	2013	
Race Meetings	452	
Races	3,814	
Horses Raced	4,099	
Trainers	1,300	
Stablehands	1,271	
Foals	2,359	

hamesulksorg/sissria - Jersual Report (2013)





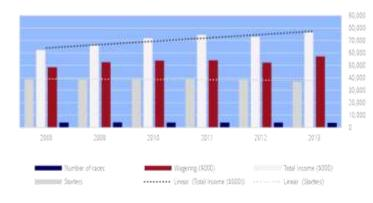
3.5.2. INDUSTRY TRENDS

Figure 7 shows trends in key statistics including number of harness races, revenue from wagering, race starters and total income for Harness Racing Victoria. The data shows that the number of races and number of starters has decreased over the past 5 years, whilst the total income has increased. Interestingly wagering has increased slightly, however much of the income growth for Harness Racing Victoria has been from non-wagering sources.

Revenue from Tabcorp Park has significantly improved the income for Harness Racing Victoria through the multiple revenue streams on offer which relate to entertainment and hospitality uses.

The trends in the harness industry highlight that there is likely to be limited growth in the number of starters and races held at Shepparton, however there is opportunity to strengthen other revenue streams for the precinct such as through growing events and strengthening visitation to existing races.

FIGURE 7 TRENDS IN KEY STATISTICS (HRV)



Source: Harmon Macine Victoria Armuel Report 2021

GOVERNEN VALLYS FOURS AND GRYSDOND RACING PREZINCY SEASIBLETY AND MASTERPLAN SERVICE SHEPPARTON CITY COUNCIL

3.5.3. FUTURE OBJECTIVES

The following is a summary of the objectives which have set the future direction of the Victorian harness racing industry. These objectives and strategic initiatives can be adopted by the Shepparton Harness Racing Club and will strengthen its position as a premier harness racing destination in Victoria.

The desired outcomes are identified as follows:

- Create more industry events;
- Reduce barriers into entering the Harness Racing Industry;
- · Improve community perception of the Harness Racing Industry; and
- Re-brand and re-position Harness Racing as a sport of the future.
- Increased attendance:
- Increased economic benefits;
- Increased numbers of people involved in the industry as participants and spectators;
- Targeted education to attract and retain young people;
- Increased awareness of the industry, particularly at a local level;
- Improved racing stock;
- Improved breeding stock;
- Increased distributions of prize money;
- Significantly improved facilities;
- More young people to become a part of the industry; and
- Recognition of harness industry as a primary industry.

Some key strategic directions have been outlined and are summarised as follows:

- . Develop a united and cohesive Goulburn Valley Harness Industry through building enduring relationships with breeders, trainers, owners, administrators, clubs and allied professionals.
- · Increase the profitability, profile and sustainability of the industry by developing mutually beneficial strategic partnerships and alliances.
- . Develop quality facilities to feed future needs and encourage increased participation.
- Drive positive policy change by effectively representing the Goulburn Valley Harness Racing industry.





4. EXISTING CONDITIONS: CLUB FACILITIES AND OPERATIONS

4.1. INTRODUCTION

This section provides an overview of the existing conditions in relation to club facilities and operations.

The existing conditions analysis is based on discussions with club members and a site visit to the precinct.

4.2. KEY FINDINGS

The Harness and Greyhound Racing Precinct is largely built out across the site, with little room for broad scale expansion. The Greyhound Racing Club occupies the front of the site, with the Harness and Pony Clubs situated at the rear.

There is opportunity for infill expansion of facilities and the layout of the training area does not use space efficiently.

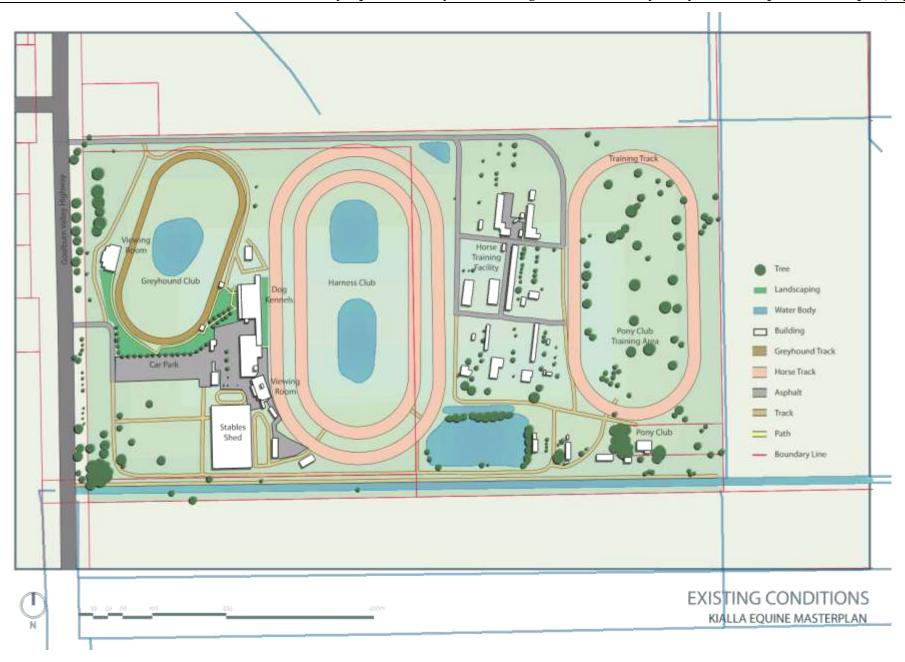
The precinct is home to excellent function room facilities including the Greyhound Racing Club's function room which accommodates 200 seated patrons, and the Harness Racing Club's AH Rathlen Dinling room and the Winning Post Complex with capacity for 400 and 250 seated guests respectively.

The Harness and Greyhound facilities are largely in good order as a result of recent grant funding for the upgrade of both facilities.

The racing tracks and ancillary facilities are located on crown land and are leased to the Shepparton Harness and Greyhound Racing Clubs management committee.

The parcel of land utilised for training and stabling is owned by the harness racing club.

Shepparton Pony Club lease the land utilised for their clubroom facilities from Greater Shepparton City Council



4.3. SHEPPARTON GREYHOUND RACING CLUB

The Shepparton Greyhound Racing Club relocated to this precinct (Goulburn Valley Highway, Kialla) in 2005 after previously occupying the Shepparton Showgrounds.

Shepparton Greyhound Club is located on the left of the entrance to the precinct and is comprised of a greyhound racing track, club room/dining area and viewing deck. Directly behind the greyhound racing track are the holding yards, kennels and the office and administration building.

4.3.1. OVERVIEW OF USE AND ACTIVITIES

The Shepparton Greyhound Racing Club host a race meeting every Monday and Thursday throughout the year. During a race meeting, the dining room and viewing area are occupied by attendee's and club members.

4.3.2. JOBS

The Shepparton Greyhound Racing Club is made up of a committee and management team. The manager is aided by two full-time office and administration employees. During race meetings, additional staff are required for catering, bar and TAB duties.

4.3.3. OVERVIEW OF FACILITIES

GREYHOUND RACE TRACK

The sand based track upholds a high industry standard for racing and offers trainers three separate distances for racing. The club has consistently increased the amount of race meetings it hosts, reaching its highest number of meetings in 2013 with 100. The Club is scheduled to hold race meetings every Monday and Thursday night throughout the year.

The track has some landscaping around the winning post as it is the focal point for the viewer. Apart from the water storage dam in the centre of the track, which is utilised for watering the track, the areas surrounding the track are baron and un-vegetated.

DINING ROOM/VIEWING AREA

The function area incorporates an enclosed dining room, bar and TAB facilities that overlook the home straight. This function area often hosts corporate and social events as the dining room can seat up to 200 guests. Events range from corporate functions to weddings and parties. The Club hosts approximately 20-25 corporate/social events per year.

OFFICE ADMINISTRATION

The office administration buildings are located at the rear end of the greyhound racing track and adjoins the harness racing club dining room and viewing areas. The full time office staff are based in this building.

KENNELS/HOLDING AREAS

The kennels, swabbing station, veterinary and stewards room are in the same building as the office administration and are adjoining the harness racing dining room/function and viewing area. The greyhounds are kept in the kennels until the lead up to their race. From there, they are taken out to the holding areas until moments prior to the race. The holding areas are directly behind the track in front of the office administration building.

4.4. SHEPPARTON HARNESS RACING CLUB

The Shepparton Harness Racing Club is located in the centre of the Goulburn Valley Harness and Greyhound Racing Precinct. The Club incorporates a harness racing track, dual dining rooms, viewing grandstand, café, and big shed for stabling, administration office, commentary and corporate box. At the rear of the racing track there are training facilities that include a training track and stables.

Geographically, the club is centrally located to the racing and breeding industries and since 2004 the industry. State Government and Greater Shepparton City Council have invested \$5 million to significantly upgrade the racing track, construct a new dining complex and develop an undercover stable complex. The Shepparton Club now boasts facilities more than comparable to any other provincial club and enjoys above state average performance in terms of racing entries and patron attendance.

4.4.1. OVERVIEW OF USE AND ACTIVITIES

The Shepparton Harness Racing Club hosts approximately 40 race meetings, predominantly at night. Of those race meetings, 30 are conducted for the Shepparton Racing Club and the remaining ten are held on behalf of a combination of Wangaratta, Kyabram and Mooroopna Harness Racing Clubs. The Club also conducts approximately 52 trial sessions and a further 20-25 social events, seminars and trade functions. Social events and functions are generally hosted in the dining rooms and the trade functions in the stabling complex (big shed).

The Shepparton Harness Racing Club can cater for corporate and social events and can host a number of different exhibitions.

The Shepparton Harness Racing Club has a total of 140 members and the attendances at a race meeting range from between 200 to 600 people.

4.4.2. JOBS

The Shepparton Harness Racing Club employs a racing and operations manager as well as an events and catering manager. There are a total of 4 full time equivalent staff employed by the club including maintenance and administration staff.

During a race meeting, the club employs an additional 13-25 staff depending on the scale and nature of the event. Race meeting staff are employed for catering, bar and TAB duties.

4.4.3. OVERVIEW OF FACILITIES

SHEPPARTON RACE TRACK

The 1000 metre track is surfaced with granitic sand with a 200 metre straight and 100 metre turns.

Races are run over 1609, 1690, 2190, 2690 & 3190 metres with 7 horses off the front for both mobile and standing starts and maximum field sizes of 12 for mobile and 11 in standing start events.

DINING ROOMS/VIEWING STAND

The Shepparton Harness Racing club have two dining rooms: The AH Rathjen Dining room and the Winning Post Complex. The Winning Post Complex overlooks the home straight and includes a boutlique bar, bistro and TAB facilities. The Complex can cater for social and corporate events with up to 250 guests.

The AH Rathjen Dining Room is located below the Winning Post Complex and can host large events and exhibitions with up to 400 guests. It has a boutique bar, dance floor and fully equipped kitchen, however it does not have views of the track.

STABLING COMPLEX (BIG SHED)

The Stabling Shed is a purpose built complex. The shed was constructed to stable the horses prior to and post racing. This shed is an adequate facility which also has a washing and swabbing station.



The stable shed also has the ability to host non-race day trade events. Due to its magnitude, the stable shed can host an array of exhibitions and events, such as dairy week.

HARNESS COMPLEX

A feature of the Shepparton Harness Complex is its wide open, multi purpose spaces. The large grassed areas of the complex host a variety of events including dog shows, camp overs, rallies and trade displays.

TRAINING FACILITIES

Training facilities are located behind the Shepparton harness racing track. These facilities include: a training track, stables, clubhouses and storage huts. These facilities are used predominately by the Shepparton Harness Racing Club and their associated trainers.

CORPORATE/COMMENTARY BOX

The Cormican Corporate Box is perched above the track and slightly south of the winning post. The elevated Corporate Box is fitted with televisions and bar facilities. With a capacity of 15–20 people the corporate box is an ideal facility to entertain. The level below the corporate facility is the commentary box in which the broadcasters call each race.

4.5. SHEPPARTON PONY CLUB

The Shepparton Pony Club is situated at the south east corner of the Shepparton Harness and Greyhound Racing Precinct. The club occupies a small space, which consists of stables, a dubhouse and shared use of the harness training track.

The Shepparton Pony Club has approximately 60 members and holds its club rallies at the first Sunday of every month.

The Pony Club utilises the space within the Harness training track for its railies, training and events.

4.6. SHARED FACILITIES

There are a number of facilities that are shared between the three clubs occupying the precinct.

CAR PARK

The car park is shared between the Greyhound Racing Club and the Shepparton Harness Racing Club. This is a non-issue for the majority of the racing calendar, however, there are irregular occurrences whereby a greyhound race meeting and a harness race meeting overlap. During these times, the car park does not have the capacity to accommodate the excess number of vehicles and is forced to spill over into the communal grass area surrounding the car park. In addition, it results in vehicle congestion issues within the car park and also on to the Goulburn Valley Highway.

TRAINING TRACK

A use conflict exists between the Shepparton Pony Club and the Harness Racing Club. There is a lack of adequate space to accommodate the Pony Club. The Pony Club does not have a cross country track and often experiences scheduling issues with the harness racing club.

WATER

The water dam at the south of the precinct is the major water catchment. The dam pumps water into smaller dams located inside the harness racing track and the greyhound racing track. The water from the dams are used to water the tracks and landscape gardens. There is currently an adequate supply of water to satisfy both clubs.

4.7. PROPERTY OWNERSHIP

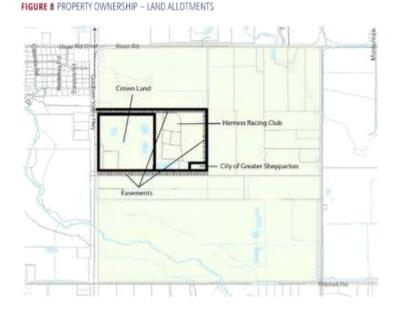
Figure 8 shows the property ownership and land parcels for the Goulburn Valley Harness and Greyhound Racing Precinct and includes the entirety of the Special Use Zone 4.

The crown land consists of all major racing operations including the harness and greyhound racing track, stabiling complex, dining and function facilities, car park, kennels and administration buildings. This land is leased to a committee of management for the Shepparton Harness and Greyhound Racing Clubs.

The parcel of land owned by the Shepparton Harness Racing Club includes the training facilities (stables and track) as well as a clubhouse and storage huts.

The small parcel of land owned by the City of Greater Shepparton is leased to the Shepparton Pony Club. The parcel is only large enough for a clubhouse for the Pony Club.

A number of easements exist on the boundary of the precinct. A gas and electricity easement exists on the northern, eastern and south western boundary. There is also an easement on the water channel, on the southern boundary of the precinct. This is an easement to State Rivers Victoria and Water Supply Commission.







5. HARNESS AND GREYHOUND PRECINCT BUSINESS GROWTH OPPORTUNITIES

5.1. INTRODUCTION

The market assessment for the precinct provides an indication of the ability to grow visitation and attendance to the precinct.

Greater Shepparton is projected to grow substantially over the next 15-20 years with 23% projected growth between 2014 and 2031. This will provide growth in local market demand for function spaces, events and memberships for the clubs.

Greater Shepparton is a key visitor node within the Goulburn River Valley Tourism Region, attracting 1.1 million visitors per annum. A large proportion of visitors to the Goulburn River Valley are visiting for special events or for business. This highlights the strength of business and non-business events markets for Shepparton.

It is estimated that the Harness and Greyhound Racing Precinct attracts around 65,000 visitors per annum, of which around 9,500 are estimated to be overnight visitors to Shepparton. Visitation to the precinct creates demand for food, beverage, accommodation and equine/greyhound services in Shepparton.

There is opportunity for the equine precinct to grow visitation through attracting both more social and non-social events and through developing the entertainment offer on race nights.

5.2. POPULATION

The Greater Shepparton population is expected to increase significantly over the next 20 years, with the population projected to grow from 63,447 in 2014 to 77,675 in 2031, representing around 22% growth over the period.

This has consequences for the opportunities within the investigation area, such as increased demand for residential housing, increased demand for function spaces and accommodation and increased demand for equine related facilities.

TABLE 5 PROJECTED POPULATION - GREATER SHEPPARTON

Year	2011	2016	2021	2026	2031
Population	61,744	64,775	68,973	74,189	77,675

5.3. VISITATION TO GREATER SHEPPARTON

Greater Shepparton is part of the Goulburn River Valley Tourism Region. The region includes the municipalities of Greater Shepparton, Strathbogle, Murrindindi and Mitchell, as shown in Figure 9.

Table 6 shows that Greater Shepparton attracts around 1.1 million visitors per annum which equates to 36% of all visitors to the Goulburn River Valley Region.

FIGURE 9 GOULBURN RIVER VALLEY REGION



Source: Graphum River Yalley Totalism, Destination Microgramme Rev 2015

TABLE 6 VISITATION TO GREATER SHEPPARTON 2013

	Overnight Visitors	Daytrip Visitors	Total Visitors
Shepparton & Surrounds	545,795	634,000	1,179,795
Goulburn River Valley Region	1,311,218	1,971,000	3,282,218
	41%	32%	36%

Sporce, Countium River Valley Destructor Management Por

46% of visitors to Greater Shepparton visit for holiday leisure purposes, 17% for visiting friends and relatives and 29% for business. Greater Shepparton has a higher proportion of visitors coming for other reasons when compared to other Gouilburn River Valley municipalities. This is largely due to the strong special event market in Greater Shepparton of which the Harness and Greyhound Racing Clubs contribute to.

TABLE 7 REASON FOR VISIT-OVERNIGHT VISITORS

SA2		Holiday or leisure	Visiting friends and relatives	Business	Other
Shepparton & Sur	rounds	46%	17%	29%	7%

Souther Goudeure River (gillay Descharies Management Plan, Harland Mater Survey





5.4. VISITATION TO PRECINCT

5.4.1. SHEPPARTON HARNESS RACING CLUB

Visitors to the precinct come from far and wide, Figure 10 shows the location origin of Harness Race starters for 2013. This highlights the large catchment for the Harness Racing Track with starters coming from as far north as Newcastle, NSW.

The highest proportion of harness starters originate from the Greater Shepparton area and the outskirts of northern Melbourne. However, there is a high proportion from the Bendigo Loddon region, Ballarat, the Riverina and metropolitan Sydney.

Based on the estimates above the Shepparton Harness Track attracts around 27,240 visitors per annum. Based on data provided by the Shepparton Harness Racing Club and Harness Racing Victoria, around 15% of visitors to the precinct are likely to require overnight accommodation in Shepparton. This means that the precinct is driving demand for around 4,000 overnight visitors to Shepparton.

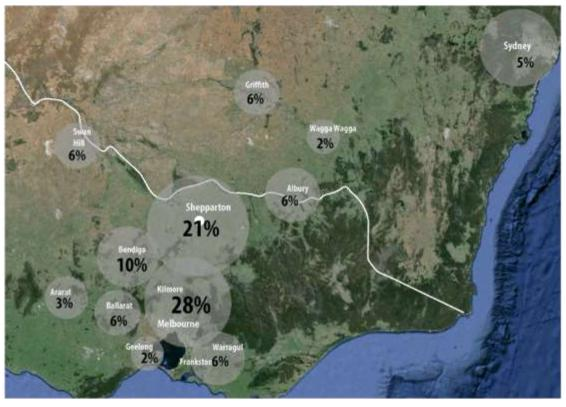
The number of overnight visitors to Greater Shepparton may be increased through provision of equine specific accommodation, so trainers and owners can stay in proximity to their animals.

TABLE 8 VISITATION ESTIMATES

Category	Assumptions	Visitors
Race meets	40 race meets 10 races per meet 10 horses per meet 2 people per horse 200 additional spectators per meet 400 visitors X 40 meets	36,000
Trial sessions	52 trial sessions 10 trials per session 6 horses per trial 2 people per horse	6,240
Other Events	25 events Venue capacity: AH Rathjen Dining Room 400 Winning Post Complex 250 Average no per event 200	5,000
Total		27,240

.

FIGURE 10 ORIGIN OF SHEPPARTON HARNESS STARTERS 2013



Source: Origin of States - Energy rate, Harrest Roding Victoria 2016

5.4.2. SHEPPARTON GREYHOUND RACING CLUB

The Shepparton Greyhound Racing Club hosts 110 race meetings with a total attendance of 27,720 visitors. This equates to around 252 people per meet.

In addition, the Greyhound Racing Club has an excellent dining and function room that can accommodate up to 200 seated guests. The function room attracts around 20 events per year, with an average of 130 people per event.

The Shepparton Greyhound Racing Club attracts around 36,560 visitors per year. Based on the previous assumption that 15% of harness racing visitors require overnight accommodation, the Greyhound Racing Club is estimated to attract 5,484 overnight visitors to Shepparton.

TABLE 9 RACES/EVENTS AND NUMBER OF VISITORS

Category	Assumptions	Visitors	
Race meets	110 meetings per year 12 races per meeting 8 greyhounds per race 2 people per greyhound 16 x 12= 192 Plus 60 guests 252 x 110	27,726	
Trial Sessions	Approx. 60 greyhound handlers per session 2 sessions per week	6,240	
Other Events	20 events 130 everage attendance at events	2,600	
Total		36,560	

5.4.3. PONY CLUB

The Shepparton Pony Club has 60 members and has 12 club rallies per year at the Harness and Greyhound Racing Precinct.

It is estimated that around 80 people are in attendance on rally days. In total it is estimated that the Shepparton Pony Club attracts around 960 visitors annually.

5.4.4. SUMMARY OF VISITORS ATTRACTED TO THE PRECINCT

The Shepparton Harness and Greyhound Racing Precinct currently attracts around 65,000 visitors per annum, of which around 9,500 are estimated to be overnight visitors to Shepparton.

TABLE 10 NUMBER OF VISITORS TO PRECINCT

Facility	Number of Visitors to Precinct	Overnight Visitors to Shepparton
Harness Track	27,240	4,000
Greyhound Track	36,560	5,484
Pony Club	960	0
Total	64,760	9,484

5.5. OPPORTUNITIES TO INCREASE VISITATION TO THE PRECINCT

Without any further expansion on the precinct, there is opportunity to grow the number of visitors to the precinct through growing the events calendar. Key opportunities include:

- Local social events: There is additional capacity within the function rooms to cater for more social
 events. The venues are of good quality and can attract larger social events of up to 400 people.
- Business and special events: The large 400 seat capacity AH Rathjen Dining room has great potential
 to attract large event special events. There are very few facilities in Shepparton and the broader
 region which can accommodate this number of visitors.
- Shows and festivals: The precinct is designed to accommodate a large number of visitors and there
 is opportunity to grow the number of outdoor events.
- Special harness and greyhound nights: Tabcorp Park has grown its attendance through the
 development of themed race nights. There is opportunity for both the Greyhound and Harness
 Tracks to explore themed nights.

In addition, there is expected to be natural growth to the precinct based on population growth within the catchment area.



6. CASE STUDIES

6.1. INTRODUCTION

This section highlights selected case studies of harness racing precincts and equine related rural residential/lifestyle farms. These case studies will inform the concepts and future land use options for the Shepparton investigation area.

6.2. KEY FINDINGS

Tabcorp Park is a purpose built sporting and community hub. The development leverages off premier harness racing operations, whilst hosting a number of business and entertainment events and functions.

Tabcorp Park's success can be attributed to a number of factors including a diverse mix of Harness racing operations, entertainment, functions and accommodation. The hub allows its users to experience a number of entertainment avenues.

Brighton and Globe Derby Park contain generous residential allotments varying in size, generally 1-5 hectares. These land allotments are desired due to the proximity to equine related industries and recreation allowing residents to leverage off the regions equine related facilities and operations.

Horse communities in the US are designed for equine recreation and provide a series of horse and nature trails with an abundance of public open space. All of ments are generally 1-3 hectares.

The success of horse communities can be attributed to a number of factors, including social cohesion through the provision of community infrastructure and recreational space such as horse trails, parks and public open space.

6.3. HARNESS, THOROUGHBRED AND GREYHOUND PRECINCTS

6.3.1. DOWLING FOREST PRECINCT, BALLARAT

The Dowling Forest Precinct incorporates the Ballarat Thoroughbred Racecourse and the surrounding areas. Although the racecourse itself is Crown land, the land surrounding the racecourse was freehold Farming Zone land, which is ideal for horse trainers.

The development of this precinct was supported by local and state government, as well as the horse racing industry. A Dowling Forest Precinct Masterplan was prepared in 2011, which set aside the land surrounding the racecourse for horse trainers and equine enthusiast (hobby farms).

Planning controls were introduced via the Ballarat Planning Scheme which appropriately rezoned surrounding land to encourage activities and practices associated with the equine industry which is not fragmented by other uses such as non-equine activities (hobby farms). The purposes of any new controls are very important and should aim:

- To provide certainty and allow for future growth in terms of appropriate uses in close proximity to a major sporting venue;
- To encourage the continued growth of the racing industry at Dowling Forest;
- To improve access to the Dowling Forest Racecourse facilities, which is safe and efficient by means
 of a suitably located "tunnel" under Midas Road and Kennedy's Road;
- To protect the Interface of the racing Industry with Miners Rest Township;
- To protect the environmental environs of Burrumbeet Creek;

- To set a minimum subdivision allotment size that satisfactorily addresses the needs of the equine
 industry whilst ensuring each lot is capable of retention of effluent discharge within the boundaries
 of the property; and
- To improve the overall traffic management of the precinct having regard to the purpose and use of the precinct.

The report recommended that the land identified within the precinct boundary be rezoned from Farming Zone to Rural Activity Zone or the Special Use Zone.

The Dowling Forest Precinct Masterplan was implemented through a planning scheme amendment and has implemented certain planning controls to ensure the future of the racing precinct and encourage equine related industries in the area.

6.3.2. TABCORP PARK MELTON

Tabcorp Park is located in Melton, 41 km west of Melbourne. Tabcorp Park is a unique sporting and community hub with a range of entertainment facilities operating seven days a week alongside a metropolitan harness racing track. The decision of Harness Racing Victoria to explore options for developing a major harness racing precinct came from the industry's five year strategic plan, developed in 2001. Melton was the ideal region for this development as it boasted the highest proportion of standardbreds in Victoria, identifying strong demand for this type of development in the region. In addition, Melton Shire recorded strong population growth, as well as providing attractive land that was required for a development of this size and scale.

Tabcorp Park is the premier harness racing facility in Victoria. Facilities include a 41 room 4-star hotel, function and conference rooms, bistro, sports bar, TAB and gaming room.

Tabcorp Park hosts harness race meets every Friday night and Thursday afternoon, as well as select Saturday nights and Sunday afternoons. Harness Racing Victoria have built a state-of-the-art 1040 metre track, which is the largest in Victoria. The track promotes fast, fair and competitive racing. Tabcorp Park is designed to leverage off the Harness racing operations, however it is not the sole entertainment avenue in the precinct. The complex hosts an abundance of events and functions including weddings, parties, business conferencing as well as exhibitions and live music acts.

6.4. RURAL RESIDENTIAL/LIFESTYLE FARMS

The following case studies provide an insight into some rural residential/lifestyle farms throughout Australia. These areas are purpose built for its residents to utilise surrounding equine and equestrian related infrastructure and amenity, as well as having an abundance of open space for horse trails and recreation.

6.4.1. BRIGHTON TASMANIA

Brighton is located 27 km north of Hobart. Brighton racecourse, now known as Brighton Training Centre, is located north of the town centre, on Racecourse Rd and is utilised for training thoroughbred, trotting and pacing Industry. The track has undergone some significant changes in the past 30 years, notably the addition of a chip wood track on the outer part of the course.

The land surrounding the training facility, is typically characterised by small lifestyle farms, often containing a house, shed/stables and recreational open space. Some properties have set up show jumping obstacles and other horse friendly apparatus on their land.

The properties in Brighton have the luxury of being in close proximity to the horse training facility and the Pontville Park Equestrian and Recreation Facility, as well as an abundance of open space.

6.4.2. MAHAINS ESTATE - GLOBE DERBY PARK, SOUTH AUSTRALIA

Globe Derby Park Harness Racing Club is located 15 km north of Adelaide CBD and is considered the premier standard harness racing venue in South Australia. Race meetings are held every week on Saturdays and Mondays, as well as Friday nights throughout the winter months. Similarly to Brighton/Pontville in Tasmania, Globe Derby Park is characterised by an even mix of medium density residential and rural residential/lifestyle farm developments. Globe Park Derby leverages off the harness racing clubs and surrounding equine related centres in the area. Globe Derby Park contains a number of areas that are medium density living, however there is vacant land to the west of Globe Derby Park harness racing track that has been subdivided into eight rural residential allotments and is known as Mahains Estate.

Mahains Estate consist of eight 4,000 square metre allotments that are surrounded by equine related infrastructure, as well as parks and wetlands. This estate is advertised as rural living in a metro area. Located 18 km from Adelaide CBD, it boasts an abundant amount of open space for horse riding, mountain biking and other outdoor adventure activities.

Mahains Estate has a particular focus on taking advantage of the equine amenity in the area. Nearby locations such as Betezy Park (Globe Derby Park Harness Racing Club), Globe Derby Equestrian Centre and Equus Horse and Pony Club and Public Riding Arena make it a prime destination for those seeking an equine lifestyle.

Allotments vary in size but are approximately 4,000 square metres and land prices are between \$180,000 and \$190,000.

6.4.3. HORSE/EQUESTRIAN COMMUNITIES CASE STUDIES

Horse or Equestrian Communities are planned and often gated developments in which residents can live with their horses on site and enjoy the pleasures of casual riding on a series of public horse trail networks. These communities have a number of equestrian related infrastructure and are becoming increasingly popular in rural areas of the United States as a result of a gradual decrease in horse trails and public equine facilities in semi-rural areas.

Horse/equestrian communities are often subdivided into 1-3 hectare allotments, and in addition to providing residents with equestrian related infrastructure, include a number of recreational facilities such as nature trails, picnic/recreation pavilions and parks.

6.4.4. KING OAKS, TEXAS

King Oaks is a horse/equestrian community that comprises a total land area of 380 hectares. This land is subdivided into 500 to 1,200 m² iots. This development was planned for the adventure/equine lover. The development incorporates a number of horse trail networks, as well as picnic/recreation and fishing areas.

6.4.5. SEMINOLE WOODS, FLORIDA

Seminole Woods is a rural/lifestyle farm estate in Florida. Its land area is approximately 650 hectares and is subdivided into 2-3 hectare lots. The estate includes a lake, which can be utilised for water activities such as fishing, kayaking and canoeing, as well as a series of nature and horse trails.

6.4.6. CONCLUSION

Table 11 shows a summary of the five rural residential/equine lifestyle farm case studies. These properties and estates highlight the successful attributes that are implemented for these types of estates to be sought after. These attributes include:

. Allotments need to be subdivided into a minimum of 3-4 hectares to provide sufficient land to incorporate stables/kennels, water storage, septic units and a small horse yard;

- Are in close proximity to equine related infrastructure such as training facilities, trails, veterinary clinics and stockfeed;
- Provision of nature and horse trail networks, as well as a sufficient amount of public open space;
- Create a network of rural residential/lifestyle farms that are of similar function in order to increase the number of residents leveraging off equine facilities in the area and maximise their use. Locate residential development in locations appropriate to its intended use.

TABLE 11 SUMMARY OF RURAL RESIDENTIAL/EQUINE LIFESTYLE FARM CASE STUDIES

Location	Description	Lot Size	Equine/Community Facilities
Dowling Forest, Ballarat	Horse trainer, equine enthusiast, hobby farm precinct surrounding the Ballarat Racecourse. Leverages off the racing precinct operations to give rise to a state of the art horse training precinct.	Allotment size varies. Some areas have a minimum 4 ha lot size; other areas have a 10 ha minimum lot size. Zones vary between Farming Zone (schedule 1 & 2), Rural Residential and Special Use Zone.	Rural residential allotments incorporate day yards and stables Horse training facilities Ballarat Thoroughbred Racecourse Veterinary Recreation areas Horse related areas
Brighton, Tasmania	Rural residential/lifestyle farms situated around Brighton Training Centre	Vary significantly per lot. Range from approximately 1-10 hectares	Brighton Training Track Pontwille Park Equestrian and Recreation Centre
Globe Derby Park, South Australia	Rural residential lots surrounding Betezy Park (Globe Derby Harness Racing Club) in South Australia. Mahains Estate is an estate purpose built to leverage of Fequine facilities in the area	A mix between medium density and rural residential. Existing lots range from 1-5 hectares. Mahains Estate has been subdivided into 4 hectare lots.	Betesy Park (Globe Derby Harness Racing Club) Globe Derby Equestrian Centre Equus Horse and Pony Club and Public Riding Arena
King Oaks, Texas	Horse community located in Texas, USA. King Oaks is a gated community that is a total of 380 hectares	Residential lots range from 500-1,200 m2	Horse and Nature Trail Network throughout the estate Recreational Lake for water Activities such as fishing, swimming, kayaking and canoeing. Picnic and recreation areas
Seminole Woods, Florida	Horse community situated in Florida, USA. The estate is approximately 650 hectares	Lot Sizes vary between 2 and 3 hectares.	Series of public horse and nature traits Recreational lake utilised for water activities such as fishing, swimming, kayaking and canoeing





7. PHYSICAL CONSIDERATIONS

7.1. INTRODUCTION

An analysis of the physical issues that were identified from the consultation workshops with stakeholders such as Shepparton Harness and Greyhound Racing Clubs, Shepparton equine clubs, referral authorities such as Vic Roads, Goulburn Valley Water, Goulburn Murray Water, Goulburn River Valley Tourism, as well as various landowners who are situated within or adjoining the investigation area informed the preparation of the masterplan detailed in Section 9.

The physical considerations for the precinct have been recently updated to reflect new studies into the flood impact and noise considerations for the investigation area.

Specialist independent consultants, Water Technology, were engaged to investigate the flooding potential of the investigation area. This included the preparation of flood mapping for the precinct, conducted in May 2016.

An acoustics report was also prepared by specialist independent consultant Watson Moss Growcott in May 2016, which considers the noise emissions from the Greyhound and Harness activities to proposed future residential areas.

These updated physical constraints are reflected in the spatial issues map on page 54.

7.2. KEY FINDINGS

The key physical issues to be considered when preparing the masterplan for the investigation area include:

- Preference for one entry point to the sacing precinct from the Goulburn Valley Highway. A service road may be implemented to provide access to properties.
- A portion of land on the corner of the Goulburn Valley Highway and River Road would need to be acquired to provide for future long term road changes, subject to Vic Roads investigations.
- An improvement to traffic management at all intersections surrounding the investigation area will be required with future development of the investigation area.
- Large sections of the investigation area are subject to flooding and development in these areas is restricted.
- An APA gas pipeline travels through the investigation area from east to west and development setbacks are in place.
- It is Goulburn Valley Water's preference that standard lot residential development in the area be minimised due to the investigation area's proximity from Shepparton's treatment plant.
- There is potential for the racing precinct to improve promotional and way finding signage.
- The existing GMW backbone channel running through the site was an important hydraulic control
 and changes to crest levels are likely to have a negative impact on properties downstream of the
 channel.

7.3. INVESTIGATION AREA

7.3.1, ROADS

ENTRY POINT

The Goulburn Valley Highway is to have one entry point which will service the racing precinct as well as the potential commercial tenancies as discussed with Vic Roads. Currently the sole entrance to the Goulburn Valley Racing Precinct is located on Goulburn Valley Highway. During a race meeting for either the Harness or Greyhound Clubs, congestion becomes an issue on the Goulburn Valley Highway when vehicles are performing a right hand turn into the precinct. The traffic banks up and vehicles are forced to enter the emergency lane. This issue could be addressed by extending the turning lane into the precinct.

SWEEPING BEND

A potential long term requirement is to input a sweeping bend on the corner of Goulburn Valley Highway and River Road to improve the intersection and cater for increased traffic conditions. The sweeping bend would encroach on the North West corner of the precinct; therefore land would need to be acquired for this. Future traffic management arrangements at the corner of Goulburn Valley Highway and River Road are subject to further Vic Roads investigations.

ACCESS POINTS

There is a need to minimise access points to the precinct on River Rd, as it is a highly used thoroughfare that absorbs high vehicle numbers travelling east to west. Main access points to the precinct should be focused toward Archer Rd.

TRAFFIC

There will be a need to assess traffic conditions at the four intersection points around the perimeter of the precinct with further growth in use. Pending the outcome of analysis, there will be a requirement to treat each of the intersection points of the precinct.

7.3.2. ENVIRONMENT

NATURAL VEGETATION

There would be an opportunity to maintain stands of trees throughout the precinct where present, notably on the banks of Seven Creeks.

There is also the potential to use vegetation buffers where required. These could act as barriers which would break up areas within the precinct as well as combatting unfavourable exposures such as noise, light and smells from the racing precinct.

SEVEN CREEKS

A 60 metre setback is required for development adjoining/surrounding Seven Creeks. There is potential to utilise the Seven Creeks buffer area for recreation purposes such as an equine cross country course or other equine friendly uses.

FLOODING

The initial masterplan concepts for the investigation area were prepared on the basis of existing flood overlays and flood zones, incorporated into the Greater Shepparton Planning Scheme. However, this information has been superseded by more recent flood mapping investigations, which further constrain the development potential of the investigation precinct.



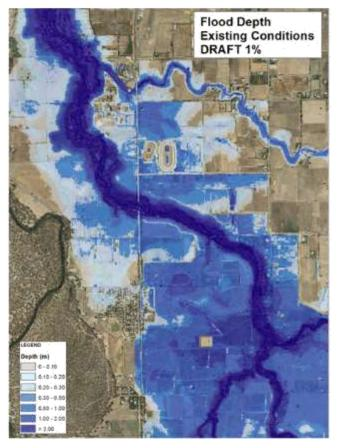
Flood mapping has been prepared for the investigation area and the surrounding land areas by specialist consultants. Water Technology in May 2016. The flood mapping identifies significant flood impacts on particular sections of the investigation area as a result of the nearby Seven Creeks.

Figure 11 shows the flood impacts of a 1 in 100-year flood event. The mapping shows a large proportion of the investigation area, notably in the south west corner and western and southern boundaries significantly affected by potentially high flood levels.

The flood mapping will adversely impact the potential for development in the precinct due to the restriction on development in flood prone areas. To maximise developable land, there is an opportunity to provide flood mitigation infrastructure within the investigation area. Cut and fill areas would be required to facilitate development. There is opportunity to use overland flood areas for open space/recreation trails/horse tracks.

The findings from the recent flood mapping are reflected in the masterplan detailed in Section 9.

FIGURE 11 FLOOD MAPPING - INVESTIGATION AREA 1



Source: West Technology, May 201

7.3.3. SERVICING

RETICULATED WATER AND SEWERAGE

Reticulated water stops at River Road and is pumped into the Harness Racing Club. The same conditions apply for the sewerage line.

The water mains are most likely to continue further down the Goulburn Valley Highway with the subsequent residential development potentially occurring opposite the Shepparton racing precinct.

Capacity constraints exist in relation to the water mains and sewerage drains into this part of Shepparton.

Significant medium density, standard lot development will require significant infrastructure upgrades.

These infrastructure upgrade costs would fall on the developer.

If the precinct was to take the direction of rural residential/lifestyle farms, lots would need to be large enough to be able to self-contain water. If this can be achieved there may not be a requirement to extend reticulated water. However, allotments can be provided with raw irrigation water, notably from the channel.

Approximately 1,000 sqm is required for septic disposal. This requirement needs to be considered when determining lot sizes, as they would need to be large enough to allow sufficient area for sewerage treatment on site.

APA GAS PIPELINE

A gas pipeline runs through the investigation area from east to west, directly south of the Harness and Greyhound racing precinct and should be noted for restrictions on future potential development.

APA has noted that development is not permitted along the gas pipeline and there must be a buffer of 15 metres to the north and 5 metres south of the pipeline. Development along the pipeline must comply with these requirements.

CAPACITY

The investigation area is at the extremity of servicing due to its distance from the Shepparton sewerage treatment plant. The treatment plant is in North Shepparton, putting a strain on its capacity to service the investigation area.

7.3.4. WATER CHANNEL

A Goulburn Murray Water (GMW) channel runs from east to west through the precinct directly south of the racing precinct, and also runs from north to south on the western edge of the precinct.

The channel running east-west through the centre of the site plays an important hydraulic control under existing conditions. The channel restricts the amount of water travelling north from Seven Creeks across the north of the investigation Area. The channel is not scheduled for decommissioning in the near future. Development within the investigation Area would be required to accommodate the existing channel and ensuring the current crest levels are not reduced.

The channels water supply gets cut off from May 15th to August 15th every year for servicing and maintenance. Water storage would need to be present within each residential allotment in order to access water supply during these months.

Preliminary investigations into raising the channel crest level and formalising it into a flood protection levee were undertaken. Discussions with Greater Shepparton City Council and Goulburn Broken CMA suggested that under the current planning environment, levees were not encouraged as a way to develop greenfield areas and are often only used as a way to protect legacy development in flood prone areas.

If constructing near the water channel, a 30m setback is required for development.

7.4. GREYHOUND AND EQUINE PRECINCT FACILITIES

7.4.1, EVENT FACILITIES

The Shepparton Harness Racing Club and the Shepparton Greyhound Racing Club both have good quality, large capacity function facilities. Function facilities are used for social and corporate events such as weeddings and parties, as well as greyhound and harness purposes. There is a potential and capacity to expand the use of their facilities for an array of events. The Harness Racing Club and Greyhound Racing Club could stage multiple events at the one time and potentially brand/promote the two clubs together.

Le, the Shepparton Racing Precinct.

The Shepparton Harness Racing Club could use their stabling complex (big shed) to hold events/exhibitions/trade shows due to its size and capacity.

7.4.2. PRECINCT AMENITY

There is potential for commercial amenity on the western face of the precinct, along the Goulburn Valley Highway. There is untapped space either side of the Greyhound Racing Club and car park that could be leased for commercial tenancy.

There is also a need to increase signage and car parking capacity. The signage on the Goulburn Valley Highway is non-existent and the sign at the entrance to the precinct is small and confusing. Once you enter into the precinct, the layout is confusing and signage needs to be introduced to direct patrons.

Car parking is adequate for the majority of the race meetings for both racing clubs, however on the occasion that two club race meetings overlap, the car parking facilities cannot cope with the additional number of vehicles, and therefore spills over into the grassed areas. The car parking is a shared facility between the two clubs, and creates conflict at times. An opportunity exists to extend the car parking further.

7.4.3. RACING CLUB FACILITIES

The Shepparton Harness Racing Club expressed interest in developing a straight line track for training purposes, ideally located to south of the precinct.

The unused land on the western face of the precinct, along the Goulburn Valley Highway has the potential to provide equine and greyhound friendly accommodation. This accommodation would require stables and kennels for owners and trainers to safely lock up their animals, as well as ample power outlets.

7.4.4. TRAINING TRACK AND FACILITIES

A use conflict exists between the Shepparton Pony Club and Shepparton Harness Racing Club. There is a lack of adequate space to accommodate the Pony Club on site (i.e. There is no cross country course and there are also scheduling conflicts).

7.4.5. PUBLIC ADDRESS SYSTEM/NOISE POLLUTION

Specialist consultants Watson Moss Growcott Acoustics prepared an assessment of the noise emissions to proposed future residential areas for the investigation area, in May 2016. The acoustic report is provided in Appendix B. An assessment of the noise impacts from the public address (PA) system used at the harness racing facility was conducted to determine the potential noise impacts for the precinct. The noise impacts from the PA system are reflected in Figure 12 on page 54.

The harness and greyhound racing precinct occupies land zoned SUZ4. The definition of SUZ4 includes the following in relation to use of the land:

Amenity of the neighbourhood

A use must not detrimentally affect the amenity of the neighbourhood, including through the emission of noise:

- Noise emission levels must not exceed the following levels:
 - Public address Systems 55dB(A) Les.
 - Music or Concerts 65dB(A) L₁₅ measured outside any residential property.

Indications are that the facility complies with this requirement for the public address system at present as it only applies at noise sensitive premises, that is, residential dwellings, of which there are few in the investigation area.

Given that PA levels within the harness racing facility were observed to be higher than required for effective communication, this provides scope to reduce the output of loudspeakers to reduce noise emission beyond the racing precinct boundaries, while maintaining effective communication locally at the harness track and immediate vicinity.

Contact has been made with the company responsible for the PA system at the racing precinct and modifications to the PA system developed, which will reduce off-site noise emission, maintain adequate communication at the facility and reduce power consumption.

The PA system modifications proposed, which have been accepted by the racing club, are:

- Turned the two long throw speakers that point west down by about 15dB as they did not need to emit such a high level and are on a separate circuit to the rest of the speakers.
- · Replace the three long throw speakers facing east and south east with short throw speakers, probably angled down a bit more. These are also expected to reduce sound power output by at
- Add a switch so that the 6 loudspeakers in the north-south grandstand along the finish straight do not operate for all except one event per year, which is the only time they are required.

It has been concluded that, with the existing PA system at the harness racing facility, there is potential for adverse noise impacts at locations within the investigation area being considered for residential development under some weather conditions.

Modifications to the harness racing facility PA system have been identified, which would reduce noise emission beyond the racing precinct to a level consistent with residential occupation, while maintaining effective communication at the harness racing track and immediate vicinity.

The Harness and Greyhound racing PA system creates partial noise pollution during race meetings. Key recommendations for the public address system at the Harness and Greyhound Racing tracks include:

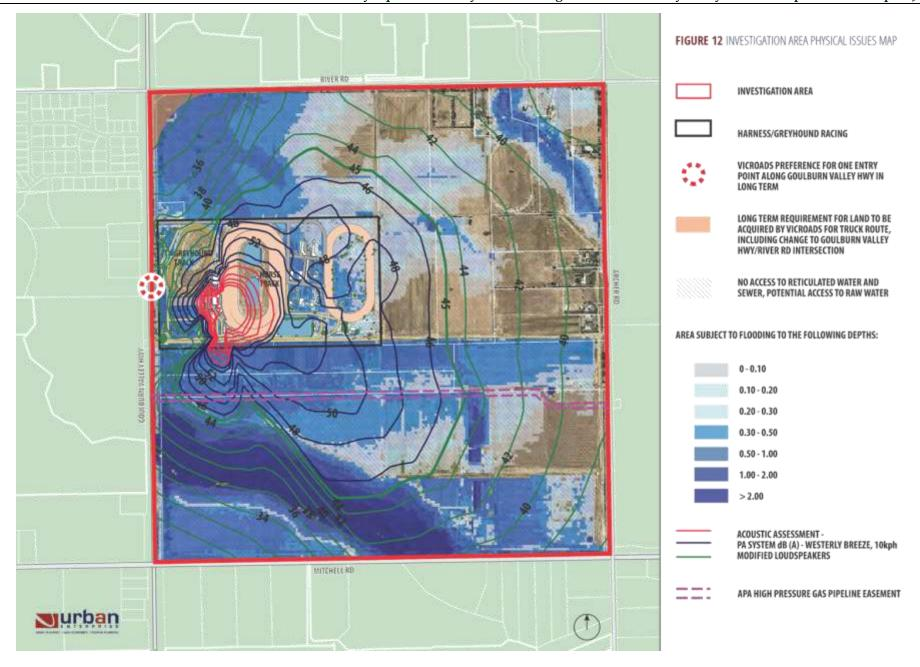
- <45 dB(A) L_{eq} during use of PA system: Rural Living or Low Density Residential;
- 45 dB(A) to 55dB(A) Les during use of PA: Equine Related Rural Living; and
- >55 dB(A) Leg during use of PA: Non-Sensitive land uses.

The noise modelling results together with overall consideration of noise emission from the racing precinct imply that the proposed modifications to the PA system at the harness racing facility are the only noise control measures required in order for the residential development under consideration for the investigation area to proceed without adverse noise impacts at the future residential premises.

In order to align expectations with reality, there would be benefit in including a notice on titles to the effect that Rural Equine Living land will be subject to audible noise emission from the racing precinct at times.

The acoustics report for the investigation area is provided in Appendix B. The physical issues map provided on the following page provides consideration of the PA system noise impacts.

The masterplan detailed in Section 9 reflects the restriction on development due to noise pollution from the racing precinct.



8. FUTURE LAND USE ASSESSMENT AND RECOMMENDATIONS

8.1. INTRODUCTION

This section considers future land use opportunities that may be considered within the investigation area based on market information, consultation, workshops, planning policy and strategy, as well as the physical constraints and opportunities. Land use options considered include:

- Standard lot residential:
- Low density residential;
- Rural living (equine);
- Equine recreation;
- Commercial and tourism uses (visitor accommodation & small tourism uses);
- Village centre; and
- Equine/greyhound services.

Recommendations on land uses are based on a market assessment.

8.2. KEY FINDINGS

The future land use opportunities of the investigation area include residential (low density and rural living), equine recreation, commercial, tourism and equine/greyhound services.

There is strategic support for low density residential uses in the precinct, however it will be important that these do not adversely impact the existing Harness and Greyhound Racing Precinct. If this were themed for equine purposes, it would build on the synergies with the current Greyhound and Harness Racing functions in the precinct.

Strengthening the equine role of the precinct through land provided for equine recreational uses and commercial equine uses will provide greater market demand for equine themed low density residential uses. This will also assist in growing the precinct as the home of the equine industry.

There is market support for visitor accommodation within the investigation area, notably to leverage off visitation to the racing precinct and equine recreation uses.

The precinct is best developed with a mix of the above uses in mind as they can complement each other. The key for the investigation area is to bring all of these uses together in a spatial way that complements the existing function of the area.

8.3. RESIDENTIAL LAND

This section provides an overview of the residential housing market in Greater Shepparton. In particular, the current and future provision of residential land according to key council documents and demand through population projections.

The Greater Shepparton Housing Strategy 2011 identifies a number of growth opportunities for residential land to the north, south and east of Shepparton. The Housing Strategy allows for adequate land stocks for conventional and medium lot density (Residential 1 Zone) and Low Density Residential within the growth area of Shepparton to be delivered to 2031.

8.3.1. GROWTH CONTEXT

The Greater Shepparton population is expected to increase significantly over the next 20 years, with the population projected to grow from 63,447 in 2014 to 77,675 in 2031. This represents approximately 22% of growth over that period.

This has consequences for the opportunities within the investigation area such as increased demand for residential housing, increased demand for function spaces and accommodation and increased demand for equine related facilities.

The number of occupied private dwellings in Greater Shepparton are projected to steadily increase from 2011 to 2031. An estimated 7,700 additional occupied private dwellings are projected in Greater Shepparton.

TABLE 12 PROJECTED POPULATION - GREATER SHEPPARTON

Year	2011	2016	2021	2026	2031
Population	61,744	64,775	68,973	74,189	77,675

Violetie in Future, Papulation Projection

TABLE 13 PROJECTED DWELLINGS - GREATER SHEPPARTON

Year	2011	2016	2021	2026	2031
Number of Occupied Private Dwellings	24,256	35,711	27,788	29,898	31,985

Votario in Future, Divelling Projection

8.3.2. STANDARD LOT RESIDENTIAL

The Greater Shepparton Housing Strategy (GSHS), 2011, shows that there was a total of approximately 5,000 ha of zoned residential land in Shepparton which consists of:

- 2,400 ha of GRZ and NRZ;
- 775 ha of LDRZ;
- 775 ha of TZ: and
- 1,000 ha of RLZ.

Of the total zoned residential land, it is estimated that a total of 605 ha was available for future residential development in greenfield locations. This land consists of large, contiguous tracts of undeveloped land which is currently zoned for residential development and includes 476 ha of GRZ land and 41 ha of combined LDRZ and TZ land.

The residential development targets in the Housing Strategy seek to provide for a variety of choice in terms of location and type of living setting while also contributing to appropriate growth management and enhancing the viability of Greater Shepparton's small towns.

The residential development targets have been informed by:

- The type, amount and proportion of existing residential zones;
- The existing average lot sizes in each residential zone type;
- A qualitative assessment of dwelling demand and housing market conditions;

- An understanding of sustainable development and the need to conserve land and energy; and
- The need to achieve the strategic directions and objectives of the GSHS.

The residential targets in the Greater Shepparton Housing Strategy Identify the proportion of dwellings that should be achieved in each zone type and the likely average lot size for residential development within each zone. Targets have been set for both infill developments in established areas and Greenfield development in new areas.

The residential development targets for the GSHS are as follows:

- Infill Development accommodate at least 10 percent of the 9,100 dwellings (910 dwellings) in existing areas through infill and redevelopment at higher densities. New dwelling construction in these areas is highly encouraged by the GSHS and this target should be exceeded where possible.
- Greenfield Development -accommodate the remaining 8,190 dwellings in greenfield locations with:
- 60% as conventional living (GRZ);
- 20% as medium density housing (GRZ);
- 15% as low density living (LDRZ and TZ); and
- 5% as rural living (RLZ).

From a demand and supply perspective, there are adequate land reserves to accommodate conventional residential growth in the south of Shepparton with a number of areas already prioritised for conventional residential development to accommodate in advance of 15 years supply. Therefore, there is no requirement for the investigation area to deliver additional medium/conventional density residential land to meet demand.

8.3.3. LOW DENSITY RESIDENTIAL AND RURAL LIVING RESIDENTIAL ALLOTMENTS

The Greater Shepparton Housing Strategy also considers low density residential uses:

"Low Density Residential and Rural Living development has been limited in Greater Shepparton in recent times. There is anecdotal evidence that the current minimum lot size of tha within the Rural Living Zone (RLZ) is inhibiting further development. Other explanations include the reluctance of landholders to subdivide land where there is a perception that there could be further development and rezoning opportunities for higher densities".

And:

"There is some potential for rural living and low density within the current growth boundaries of Shepparton, Mooroopna and Kiolla, however the location of these developments should not inhibit the future growth of the urban area and encourage land banking or leapfrogging. One example is the Kialla Paceway precinct that will require careful planning to minimise land use conflicts between this facility and future residents".

The housing strategy above acknowledges the potential conflict of use between the Goulburn Valley Harness and Greyhound Racing Precinct (Kialia Paceway). Based on this and also the current restrictions on servicing the precinct, some form of rural living uses would be well suited to the precinct as:

- It will allow for a buffer from the Goulburn Valley Harness and Greyhound activities;
- It may provide opportunities for equine and greyhound enthusiasts such as trainers to locate next to the facility; and
- It will provide for a diversity of uses to the south of Shepparton in line with the recommendations of the Shepparton Housing Strategy.

Discussions with horse owners from recreation equine clubs and trainers highlighted the need for allotments to be a minimum of 5000 sqm and up to 2.5 hectares to accommodate stabling and a small yard for horses. Case studies such as the Dowling Forrest Precinct Masterplan in Ballarat show that equine allotments between 4 and 10 hectares are ideal, with a minimum of 2 hectares to allow



animal keeping infrastructure on the premises. There must also be sufficient land for essential infrastructure such as septic and water storage. Sites of this size would also be required for effective wastewater treatment.

Review of the panel report provided for the implementation of the Greater Shepparton Housing Strategy (Amendment C93) determines average and minimum lot sizes for the Low Density Residential Zone (LDRZ) and the Rural Living Zone (RLZ). Average lot sizes provided for Low Density Residential Zone is 2,000 – 8,000 sqm and Rural Living Zone incorporates a lot size of 2 – 8 hectares.

For highest and best use, as well as allowing for potential horses on site with stables and day yards, the Rural Living Zone within the investigation area would be best suited to lot sizes of 1 – 2.5 hectares. For Low Density Residential Zone, optimal lot sizes will range from approximately 2,000 – 4,000 sqm. Consultation with local agents highlights that there is strong demand for rural lifestyle and low density residential allotments in close proximity to Shepparton CBD and suggest that Kialla, and in particular the investigation area would be an ideal location. Agents suggest that the lot sizes mentioned above are fitting, as anything less would be competing with residential estates such as Kialla Lakes and Seven Creeks Estate.

The Greater Shepparton Housing Strategy highlights the lack of diversity in the housing stock in Greater Shepparton. The investigation area may provide an opportunity to diversify the housing stock and provide greater choice for larger low density allotments and equine rural living allotments. These allotments would be suitable for trainers to locate in close proximity to the paceway and equine recreational uses to locate in a horse friendly estate.

8.4. RECREATIONAL EQUINE GROUPS

Two recreational equine clubs have expressed interest in relocating to the area south of the Kialia Paceway within the investigation area. The two clubs in support of co-locating are the Shepparton Pony Club and Goulburn Valley Equestrian Club.

Both clubs have a strong existing membership base, with Goulburn Vailey Equestrian Club experiencing growth in recent years and expecting growth in the future.

The Shepparton Pony Club's land and infrastructure requirements are as follows:

- 50 acres for a cross country course;
- 8 arenas approximately 60 x 80 metres;
- 200 car parking spaces with floats, clubrooms; and
- 55 day yards approximately 10 square metres each.

Goulburn Valley Equestrian Club's land and infrastructure requirements are as follows:

- 3 all-weather surface arenas (approximately 80 x 40 metres each) including external power outlets, PA system and lighting; and
- Sufficient provision of car and float parking, clubrooms with toilets/showers.

The total land requirements for both clubs is approximately 30 hectares.

With both clubs expecting growth in membership in the near future, an opportunity exists to create a regionally significant recreational equine precinct. This would not only benefit the Greater Shepparton community, but also grow tourism through the provision of equine and other tourism events. There is no existing equine cross country course in Shepparton and very few in Victoria. The delivery of a high quality recreation equine precinct would provide significant opportunity to grow outdoor equine events in the region.

8.5. COMMERCIAL AND TOURISM USES

There is opportunity for the precinct to consider commercial and tourism uses that may leverage from the Harness and Greyhound Racing activities. In particular, commercial uses may leverage from exposure along the Goulburn Valley Highway to passing trade. Specific commercial uses that may be suited to the precinct are highlighted below.

8.5.1. VISITOR ACCOMMODATION

The Harness and Greyhound events have a combined total of around 150 race meets per year with visitation to the precinct at around 65,000 per annum, which deliver around 10,000 overnight visitors to the precinct. Discussions with the racing clubs suggests that there is potential for this to increase and that the Goulburn Valley Racing Precinct could become one of the premier Harness and Greyhound precincts in Victoria. Race meetings hosted in Shepparton attract visitors from across Victoria and Interstate. The precinct also accommodates an expanding number of events including special interest events such as automotive and trade shows, large family events and sporting events. A range of accommodation segments may be considered in the investigation area which appeal to different market need, including:

- Self-contained accommodation (farm stay/nature based tourism);
- Caravan park with potential equine holding infrastructure;
- 4-star motel/hotel accommodation; and
- B&B's.

In addition, allowing for equine recreational uses in the investigation area will create additional demand for overnight accommodation, particularly if cross country and pony club events are held in the area. This will provide additional demand for group accommodation and camping sites.

If the Shepparton Pony Club and Goulburn Valley Equestrian Club co-locate to the area south of the Kialla Paceway, it will generate an abundance of events within the investigation area. Assuming the two recreation clubs host a combined 30 events annually, and attract an additional 200 visitors from outside the region including competitors and their friends and family per event the precinct has the potential to attract 6,000 visitors to the precinct, of which many will require overnight accommodation due to the duration of events.

The Kialla Paceway attracts an estimated 64,760 visitors, with approximately 9,484 overnight visitors. The equine recreation clubs in the precinct are likely to increase this to approximately 15,000 overnight visitors due to their events schedule.

There is scope for the accommodation type and capacity to increase over time as the investigation area develops, attributed to the growth in operations of the Kialla Paceway and Recreational Equine Groups.

There is an opportunity to provide a mid and budget market accommodation establishment in close proximity to Kialla Paceway that directly services the users of the Paceway, as well as recreational equine group users. For example, a caravan park which incorporates infrastructure to accommodate horses.

Refer to Appendix A for a more detailed accommodation assessment.

8.5.2. EQUINE/GREYHOUND SERVICES

There may be opportunity to explore equine and greyhound related services in the precinct such as stockfeed, farriers, saddiery and equipment. This will be largely left to market demand, however there are clearly synergies between these uses and the market for the precinct.

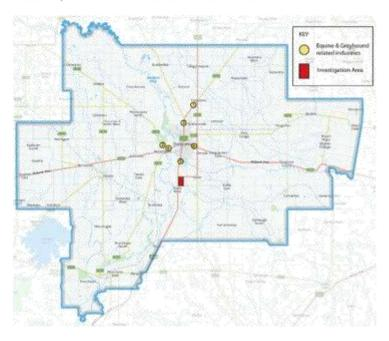
Table 14 and Figure 13 show the numerous veterinaries and stock feed establishments in Greater Shepparton.

The proposed commercial space in the alternative concepts considered presents an opportunity to add to the Harness and Greyhound racing precincts operations. A veterinary and/or wholesale stock feed and supplies establishment would add to the equine/greyhound hub already present in the area.

TABLE 14 EQUINE AND GREYHOUND RELATED INDUSTRIES: GREATER SHEPPARTON

	Name	Address	Services
1	Goulburn Valley Equine Hospital	905 Goulburn Valley Hwy, Congupna	Lameness, radiography, arthroscopy, scintigraphy, fracture repair, respiratory repair, reproduction & surgical services
2	Shepparton Veterinary Clinic	2 Wangamui Rd, Shepparton	Pet care, healthcare, surgical and wellbeing services
3	Mooroopna Veterinary Clinic	71 Echuca Rd, Mooroopna	Dogs, Cats, Birds. Poultry and exoric pets. Breeders/Greyhound services, grooming, consultation, surgeries, vaccination & micro chipping.
4	The Causeway Veterinary Clinic	10 McLennan St, Mooroopna	Healthcare, surgical and well-being services.
5	Klalla Veterinary Clinic	7966 Goulborn Valley Hwy, Kialla	Pet care, healthcare, surgical and wellbeing services
6	PETStock Shepparton	210 Benalla Rd, Shepparton	Domestic pet food, supplies and equipment. Caters for dogs, cats, fish, reptiles, horses and chickens.
7	Tatura Veterinary Clinic	29 Ross St, Tatura	Equine & Livestock services

FIGURE 13 EQUINE AND GREYHOUND RELATED INDUSTRIES: GREATER SHEPPARTON



GODESDEN VALLEY EQUINE AND GREYNOUND BACING PRESINCT FEASISIZITY AND MASTERPLAN

8.5.3, RETAIL

SHOPPING PRECINCTS

Riverside Plaza is located approximately 4.5 km from the investigation area and is the closest shopping precinct to the investigation area and thus services the residents of Kialla, including new medium density residential developments (Kialla Lakes, Kialla Green and Seven Creeks Estate).

Riverside Plaza Includes a Coles supermarket, larger format retail (Target), a medical centre, dentistry and speciality retail shops such as a butcher, bakery and casual dining.

Riverside Plaza more than satisfies the current demand from residents of Kialla and provides a good mix of amenity. If residential development continues to the south of Kialla, there will be a need for retail space.

Figure 14 shows the numerous medium density residential developments in Kialla. Kialla Green, Riverview Park Estate, Seven Creeks Estate and Kialia Lakes Estate are being delivered in stages and are experiencing strong take up rates.

Due to the lack of water and sewerage infrastructure to the south of the investigation area, residential development is likely to continue north of the investigation area, as well as through the northern growth corridor. As a result, Riverside Plaza is more than serviceable for the current provision of residents in the area. Thus the proposed commercial space reserved in the investigation area will best suit a service provider that leverages from the operations of the Harness and Greyhound racing clubs.

FIGURE 14 RESIDENTIAL DEVELOPMENT IN KIALLA



Bate hisp Stoner Groge Earth

DEMAND FOR RETAIL

Given the proximity of the precinct to Riverside Plaza, there will be no requirement for higher order retail within the precinct. Preliminary outcomes from the Greater Shepparton Commercial Land Use Study 2014/15 highlight that retail in the investigation area would not be suitable given the distance. and isolation of the area from the existing retail core.

Some allowance may be made within the investigation area for retail that services the local catchment only such as a general store or food and beverage outlet. This could be included within a village centre concept within the precinct and have dual role of servicing visitors to the precinct and residents within the investigation area.

8.6. ESTIMATED SUMMARY OF POTENTIAL LAND USES

Table 15 summarises the potential land requirements needed to satisfy the different land uses which have been identified for the investigation area. This, in combination with the physical constraints of the investigation area, has been used as the basis of the preparation of the masterplan in Section 9.

Low Density Residential will comprise approximately 50-60 hectares of land, primarily along Archer Road and is expected to yield between 250 and 300 allotments.

Rural Residential Living is concentrated to the area east of the Klaila paceway and runs north-south within the investigation area. Rural Living will comprise an estimated 45-55 hectares of land yielding approximately 40-50 allotments, with 30-40 allotments being for rural equine residential and the remaining 10-15 allotments providing a rural residential buffer between rural equine uses and low density residential uses.

Recreational Equine is identified for the land directly south of the Kialla Paceway and includes approximately 30 hectares of land. The two clubs who have shown interest in co-locating here have specific land requirements, which are shown in Table 15.

Land for accommodation has been concentrated to the north of the investigation area, with land reserved for a caravan park, with a land requirement of around 12 hectares.

The North West corner of the precinct, in which the Goulburn valley Highway and River Road meet has been designated for future road alignment changes, subject to Vic Road investigations.

TABLE 15 ESTIMATED POTENTIAL LAND REQUIREMENTS PER LAND USE

Land Use	Lot Sizes	Estimated Number of Lots	Estimated Land Budget
Low Density Residential	2,000 - 4,000 sqm	250-300	50-60 hectares
Rural Residential Living	10,000 Sqm	10	10 hectares
Rural Equine Living	10,000 - 25,000 sqm	30-40	35-45 hectares
Accommodation			
Caravan Park	N/A	1	12 hectares
Recreational Equine Clubs		1	30 hectares
Shepporton Pany Club		k .	
Cross Country course	20 hectares	1	20 hectares
Arenas	60m x 80m	8	4 hectares
car spaces with floats	5m x 5m	200	0.5 hectares
Day yards	10 sqm each	55	0.055 hectares
Clubrooms	300 sqm	1	0.03 hectares
Gaulburn Valley Equestrian Club			
Arenas	80m x 40m	3	0.1 bectares
Day yards	10 sqm each	70	0.07 hectares
Clubrooms	300 sqm	1	0.03 hectares
Retarding basin	2 hectares	1	2 hectares

MASTERPLAN

9.1. OVERVIEW

The masterplan has been designed to develop a strong integrated precinct which leverages off the existing equine and greyhound events and training role of the Kialla Paceway. Expansion of equine uses including a new purpose designed recreation equine area and rural equine residential will create a strong home for the equine sector uses in Greater Shepparton.

Commercial accommodation (caravan park) is proposed to leverage from visitation to the racing precinct, but will also meet accommodation gaps in the Greater Shepparton Region.

Low density residential uses will provide diversity in the dwelling stock for Shepparton, creating a high quality residential precinct.

Key elements of the masterplan include:

- Expansion of recreational equine facilities will create stronger demand for rural lifestyle
 allotments. The recreation equine area will support purpose built facilities for the Shepparton
 Pony Club and Goulburn Valley Equestrian Club and provide opportunities to grow outdoor
 equine events.
- Relocation of training track into the centre of the harness racing track allows additional land for increased stabling and facilities for on-site trainers. This will also provide improved management of the training facilities by collocating training in one location.
- The masterplan satisfies the Greater Shepparton Housing Strategy by providing a viable mix of low density residential and rural living residential allotments, without interrupting the operations from the Kialla Paceway;

- Rural equine residential uses provide opportunity for horse trainers and other recreational
 equine enthusiasts to locate in a strongly focused equine precinct with equine trails and links to
 equine training facilities;
- An internal trail network will support the equine residential properties and provide direct access
 to the Harness Racing area and recreational equine area;
- Rural living provides a buffer between equine residential uses and low density residential uses;
- A village centre next to a newly developed indoor equine training centre will be established to service residents and visitors to the precinct. It is envisaged that this would house a café/general store and feed store.
- Road entry points are minimised on Goulburn Valley Highway and River Road;
- A caravan park is identified along River Road to support the equine uses within the broader precinct including the harness racing track and recreation equine events. If the Caravan Park is not pursued the Low Density Residential Zone should be applied to this land.

Figure 15, on the following page shows the masterplan for the investigation area. The masterplan reflects recent investigations into the flooding potential of the investigation area as well as the noise considerations from the Public Address system at the harness racing facility.





10. ECONOMIC IMPACT

10.1. INTRODUCTION

An economic impact assessment is provided below which identifies the estimated benefits of the proposed masterplan once fully developed.

The economic impact assessment provides an economic analysis of the following:

- Economic impact during construction phases. This estimates the economic impact from construction expenditure within the precinct and calculates direct and indirect output and jobs generated.
- Economic impact during operational phases. There are a number of facilities in the precinct which will drive ongoing economic benefit for Greater Shepparton. This includes a new training centre, events conducted within the equine recreational area, revenue generated from the integrated resort facility and caravan park. The below assessment analyses estimated output and jobs generated from these uses.

Urban Enterprise utilises input output modelling for Victoria to determine the flow on (Indirect) benefits of expenditure and jobs.

10.2. KEY FINDINGS

The proposed masterplan for the Equine and Greyhound precinct will enable the following economic benefits to the Victorian economy:

- \$220.8 million in output and 572 jobs during the construction phases of development;
- A minimum ongoing impact of \$4.9 million in output and 25 jobs.

The vast majority of these jobs will be within Greater Shepparton due to the large scale of Shepparton's construction industry and population base to support ongoing service sector jobs.

The ongoing economic impact identified is conservative as it does not account for additional expenditure to Greater Shepparton by attracting new visitors to the region outside of accommodation expenditure and expenditure within the Equine and Greyhound Precinct.





10.3. CONSTRUCTION PHASE IMPACTS

Table 16 summarises the estimated cost during the construction phase which will implement the masterplan. This is likely to be staged and occur over a long time period, potentially up to 10 years. The source for the cost estimates provided in the table below. Further detailed design and documentation is required to arrive at more accurate costs, however for the purpose of a broad economic impact assessment a general allowance is useful to understand the scale of economic impact that the masterplan will enable.

The delivery of the masterplan concept is estimated at around \$138 million based on the assumptions included in Table 16. Using Urban Enterprises input-output model this will deliver around 358 direct full time equivalent jobs during the construction phase in the Victorian economy.

The flow on benefits are estimated to be \$82.8 million in output which equates to an additional 214 jobs in the Victorian economy.

In total during the construction phase the output from delivery of the masterplan is estimated at \$220.8 million and will deliver 572 jobs to the Victorian economy. Due to Shepparton's large and well developed construction sector it is anticipated that majority of the jobs identified will be locally based.

TABLE 16 CONSTRUCTION PHASE COST ESTIMATES

Item	Cost Estimate	Notes	Source
Equine Rural Living and Rural Residential Allotments	\$18 Million	Includes 42 newly established allotments, with one dwelling per allotment. Includes allowance for services, driveway landscaping, fencing and shedding Servicing: \$30,000 Owelling: \$350,000 Landscaping, fencing, driveway, sheds \$50,000	Rawlinsons Construction Cost Handbook, Urban Enterprise
Low Density Allotments	\$106 Million	Includes approximately 265 newly established low density allotments with one dwelling per allotment. Includes allowance for servicing, driveway and landscaping Servicing: \$25,000 Dwelling: \$350,000 Landscaping, fencing, driveway, sheds \$25,000	Rawlinsons Construction Cost Handbook, Urban Enterprise
Road Network	\$3.5 Million	Approximately 10 kilometres of sealed road and drainage, excludes drainage as this is an unknown requirement 6m road = \$350 per metre	Rawlinsons
Caravan Park	\$5.9 million	This includes allowance for: \$500,000 in servicing (power, sewer, water etc) 40 cables @ \$60K each = \$3.2 million Reception building \$800,000 Recreation facilities \$500,000 Amenities block \$800,000	Victoria Lake Caravan Park Masterplan (Urban Enterprise)
Village Centre and new Training Centre	\$2.5 Million	There are no concept plans for the indoor equine training centre. An allowance has been made of \$2 million for the training centre and \$500,000 for the village centre complex.	
Equine Recreation	\$2.26 Million	2 club houses (\$500,000 for each clubhouse). (\$1 million] \$0 acres for a cross country course [allowanse \$85,000] 8 arenas approximately 50m x 80m (\$300,000] 3 all-weather surface arenas approximately 80m x 40m each [\$250,000]; 200 car parking spaces with floats (level with drainage and crushed rock) (\$200,000] 70 day yards approximately 10m2 (\$4000 per day yard) [\$280,000] External power outlets, PA system and lights for arenas [allowance \$150,000]	Source: Various Growth area DCPs, Kinglake Equestrian Centre Feasibility Study (Urban Enterprise)
Total Construction Cost	\$138.16 Million		





10.4. OPERATIONAL PHASE IMPACTS

Unlike a conventional residential subdivision in the growth areas of Shepparton the proposed masterplan will provide strong ongoing economic benefits delivered from the various uses that attract and service visitors to Greater Shepparton.

Specifically, the following uses will drive new jobs in Greater Shepparton's economy:

- The training centre at the Klalla Paceway, through the attraction of new and visiting trainers;
- Additional events conducted within the recreation equine precinct, which would not have been attracted previously to Shepparton due to the lack of facilities; and
- Visitors staying in the proposed caravan park.

The annual economic impact from the above uses is estimated to be \$3 million as shown in Table 17.

This is a highly conservative figure for the following reasons:

- Does not include revenue from additional trainers attracted to Shepparton through the strengthening of the harness and equine precinct;
- For accommodation establishment only takings from accommodation is included and not revenue from food and beverage and other visitor expenditure;
- Revenue generated from retail uses within the precinct such as the village centre concept;
- Expenditure attributed to visitors to the precinct spend outside of the precinct, such as food, beverage and retail expenditure.

Annual revenue of \$3 million in the precinct will support 19 full time equivalent jobs directly within the precinct.

Flow on indirect impacts will lead to an additional \$1.8 million in regional output and 6 jobs.

Total economic impact from businesses and organisations proposed for the Equine and Greyhound Precinct is estimated at a minimum of \$4.92 million in output and 25 jobs to the Victorian economy. The vast majority of these jobs are service sector related within the Greater Shepparton municipality.

B GOVEDAN MALLY FQUIRE AND GRYPOUND RACING PREDUCT SEASTBEETTY AND MASTERPLAN

TABLE 17 ONGOING ECONOMIC DRIVERS

Facility	Discussion	Additional Direct Expenditure in Region
Training Centre	It is estimated that a purpose built indoor training sentre would require two new full time staff to service the facility. Based on input output modelling this would equate to an annual turnover of around \$500,000 for the facility. It is likely that the training centre would also attract new trainers to be locate in Shepparton, however further detailed investigation is required to determine the precise impacts of this.	\$500,000
Recreational Equine Uses	It is estimated that the recreational equine precinct would draw in 6000 visitors from outside Shepparton for various events conducted. Based on the National Visitor Survey, visitors would spend around \$153 per day. We may estimate that the average length of stay is a low 1.5 nights with around half of the events being one day events and the other half being multi-day events.	\$918,000
Caravan Park	Based on a caravan park that has 40 cabins and 50 sites, with an occupancy of 65% for the cabins and 35% for the sites, the annual turnover for the caravan park would be in the order of \$1.3 million for the cabins (@ \$140 per night), and \$357,700 for sites (@ \$35 per site night).	\$1,657,700
Revenue		\$3,075,000



APPENDIX A ACCOMMODATION ASSESSMENT

This section provides an assessment of current accommodation supply in Greater Shepparton, as well as demand for accommodation establishments. There is an opportunity to provide accommodation within the investigation area to leverage off the harness and greyhound operations as well as taking advantage of the favourable location and aspect of the Seven Creeks, in the south west corner of investigation Area 1.

HOTELS, MOTELS

SUPPLY

There are 19 hotels, motels and motor inns in Shepparton equalling a total of 523 rooms.

TABLE 18 HOTELS, MOTELS AND MOTOR INNS IN SHEPPARTON

Shepparton	Number of Establishments	Number of Rooms
Shepparton	19 (523

Source: Main Energy (on, Covere: Energy (co. Automitted National Opportunities Study, 2012)

SUZE

The two largest motels are the Quality Hotel Parkiake with 82 rooms available and the Quality Hotel Sherbourne Terrace, with 55 rooms available.

QUALITY

There is a broad range of accommodation ranging from AAA ratings between 3 & 4 stars, in addition, a number of smaller establishments are unrated, but are predominantly considered to rate at the lower

end of the quality scale. Whilst there are a number of establishments that have four star ratings, this does not reflect the age of the facilities on offer; many of which are aging and outdated.

AVERAGE ROOM RATES

Advertised room rates range from \$95 per standard double room per night to \$168 per standard double room per night. There is a significant difference in price based on the quality of establishments.

PACETIES

The facilities provided range from basic amenities expected in 3 star establishments and below, to a more luxury offering in higher quality establishments; such as swimming pools, spas, a la carte restaurants and corporate function and conference facilities.

GAPS

There is a wide variety of motel, hotel and motor inn accommodation in Shepparton. The motel and hotel stock is generally becoming dated, with a distinct lack of new or modern quality stock coming to market in recent years. There is no large format, high quality international branded hotel in Shepparton which services the significant business and conference market (other than the quality inn).

GOULDIAN MALLY EQUINE AND GRYPOUND RACING PRECINCY FRASHELITY AND MASTERPLAN

SERVICED APARTMENTS

NUMBER AND TYPE OF ESTABLISHMENTS

There are five serviced apartment establishments operating within Shepparton. Establishments ranged from the high quality Quest apartment complex, to single self-contained units and apartments.

ROOMS

There are 101 apartment rooms identified in Shepparton. The majority of these rooms are provided by Quest Apartments, supported by smaller establishments across the area.

SIZE

The single largest serviced apartment provider in Shepparton is Quest, who operates 69 rooms on Welsford Street in a self-contained 4 storey building, Smaller establishments provide self-contained units, such as In-Style Apartments, who operate 4 apartments across 4 different sites in Shepparton.

OUALITY

Two apartment providers in Shepparton are AAA rated - Quest Apartments (4.5 star) and Central Shepparton Apartments (4 star). These providers account for 84 of the 101 apartments within the catchment. These establishments provide a high quality of serviced apartment accommodation in Shepparton to meet the needs of business and luxury leisure travellers. These establishments are located in close proximity to Victoria Lake. Central Shepparton Apartments is opposite the lake and some rooms have views over the lake. Quest is located within walking distance north of Victoria Lake. The remaining serviced apartments in Shepparton are small scale, unrated establishments, though the offer provided is considered to be of a good quality based on facilities and price.

AVERAGE ROOM RATES

Advertised room rates range from an average of \$165 to \$240 per standard double room apartment per night. All establishments are within a medium to high price bracket, representing the quality of the facilities on offer.

FACUTIES

All apartments feature fully equipped kitchen and other facilities, alongside other household products/appliances expected in a serviced apartment unit. The higher quality apartments offer a range of facilities such as a gymnasium, pool and spa; and provide service aimed at the business traveller, such as shopping, business administration services and conference facilities.

GAPS

Shepparton is served by an adequate supply of serviced apartments relative to its size.

Serviced apartment accommodation is primarily targeted at the business stay market and is reflected by the supply of apartments in Shepparton, which is the business and trade centre of the region.

Serviced apartments do not suit the market within this precinct, as they are generally service the business sector.

BED & BREAKFAST & GUEST HOUSE ACCOMMODATION

MUMABER AND TYPE OF ESTABLISHMENTS

There are currently 2 bed and breakfasts/guest house establishments operating in Shepparton, totalling 7 rooms.





ROOM RATES

Advertised room rates range from \$140 to \$150 per standard double room / establishment per night. These establishments are within a medium to high price bracket, representing the quality and boutique nature of the offer.

FACILITIES

Facilities within the B&B and guest house establishments provide facilities that create a more intimate, homely experience such as lounges, outdoor courtyards and BBQ facilities.

SAPS

The supply of bed and breakfast /guest house accommodation is relatively low in Shepparton; however, this is reflective of the business role of Shepparton and visitor market. This type of accommodation is generally more suited to rural areas of the region.

CARAVAN PARKS

This section provides an audit of Caravan Park accommodation in Shepparton. The audit is intended to assess the supply of Caravan Parks in the Shepparton area, their accommodation capacity, rates and general attributes.

There are seven caravan parks in close proximity to the Shepparton CBD. These parks have formed the basis of the assessment.

The majority of the Caravan Parks cater to visitors, apart from Aspen Lodge Caravan Park which is primarily for permanents/annuals. This Caravan Park has therefore not been assessed as a competitor.

The majority of parks offer a base level of services and amenities including amenity blocks, camp kitchens, shared facilities, accommodation cabins, powered and unpowered sites. Parks such as BIG4 offer a greater level of services and amenities and cater to the holiday and leisure and in particular the family market.

Pricing of accommodation (cabins and sites) is generally consistent across the Caravan parks. However, parks that provide a higher level of services, amenities and higher quality cabins generally charge a premium rate for accommodation.

The majority of the parks are rated 3 star (AAA), with the two BIG4 parks rated 4 stars.

LOCATION

Using the Shepparton CBD as a reference point, there are seven Caravan Parks within close proximity to the Shepparton CBD. These parks include:

- Victoria Lake Caravan Park (south of Shepparton CBD);
- Goulburn Valley Motor Village Holiday Park (south of Shepparton CBD);
- Strayleaves Caravan Park (north east of Shepparton CBD);
- Aspen Lodge Caravan Park (west of Shepparton CBD);
- BIG4 Shepparton Parklane (south of Shepparton CBD);
- Acacla Gardens Caravan Park (west of Shepparton CBD); and
- BIG 4 Shepparton East Caravan Park (east of Shepparton CBD).

The map on the following page shows the location of the above Caravan Parks and their distance from the CBD in kilometres and drive time. The Victoria Lake Caravan Park is in the closest proximity to Shepparton CBD and is the only park that is within close walking distance to the CBD. This is a major point of difference for Victoria Lake Caravan Park when compared to other parks.



FIGURE 16 MAP OF CARAVAN PARKS NEAR SHEPPARTON



CARAVAN PARK ACCOMMODATION

There are currently 7 caravan parks operating within close proximity to the Shepparton Area. These parks offer a broad range in accommodation and quality, from luxury cabins to unpowered sites. Table 10 summarises the number of sites and cabins for each Caravan Park. A more detailed analysis of these parks can be found on the following page in Table 11. There are approximately 403 powered sites and 115 cabins available across the seven Caravan Parks.

The Victoria Lake Caravan Park is the largest park in Shepparton, providing 129 powered sites and 17 ensuite cabins. Goulburn Valley Motor Village provides the largest amount of cabin accommodation, operating 27 separate cabins. The following table illustrates the number of unpowered sites, powered sites and cabins in the 5 caravan parks.

TABLE 19 SUPPLY OF CARAVAN PARK ACCOMMODATION NEAR SHEPPARTON

Name	Powered Sites*	Cabins**	Star Rating
BIG4 Shepparton East Caravan Park	52	23	4
BIG4 Shepparton Parklane	26	29	4
Goulburn Valley Motor Village Caravan Park	26	30	3
Strayleaves Caravan Park	120	7	3
Victoria Lake Holiday Park	129	17	3
Acacla Gardens Carayan Park	50	9	3
Aspen Lodge Caravan Park	Predominately pe	rmanents	
TOTAL	403	115	

Source, complet is Broan Beterprise using RRCV Accommodetion Guide, Grouter Shepparton VKC Data and satisfies research Historican Clark Indiana non dia stat

OUALITY

The quality of caravan parks within close proximity to Shepparton range from 3 to 4 star (AAA). There are two 4 star parks, operated by BIG4, at Shepparton East and Shepparton Parklands. There are four 3 star parks, including Victoria Lake Caravan Park.

ROOM RATES

Rates for camping/caravan sites range from between \$12 and \$50 for powered, en-suite and un-powered sites; and \$50 to \$150 for cabins and villas. The price range reflects the diversity of offer available on caravan parks in Greater Shepparton.

FACILITIES

The facilities on offer in Shepparton's caravan parks reflect the diversity of the offer and differences in quality available. Four star parks, operated by BIG4, provide a range of facilities which are additional to those provided in 3 star parks, such as swimming pools, adventure playgrounds and sporting/recreation facilities. Three star parks provided the range and breadth of facilities expected in a standard caravan/camping park, such as communal washing, kitchen, toilet and BBQ facilities.

GAPS

There is a significant supply of caravan park accommodation in Shepparton, providing a range of accommodation options including cabins, villas, powered sites, powered en-suite sites and unpowered sites.

If the recreation equine component within the precinct is realised, this would provide additional demand for caravan park accommodation.

^{**}Cabins are for holiday and Mouse parametes - dris figure does not include, permanent or annual accommission cabins

APPENDIX B ACOUSTIC ASSESSMENT







GOULBURN VALLEY EQUINE & GREYHOUND PRECINCT MASTER PLAN

Consideration of Noise Emission to Proposed Future Residential Areas

SUITE 7, 696 HIGH STREET, KEW EAST VICTORIA, AUSTRALIA 3102
TELEPHONIE: (03) 9859 9447
FACSIMILE: (03) 9859 5552
EMAIL: receptionijwingacoustics.com.au
PO 80X 301, KEW EAST, 3102

WITS, ACQUISTICS, NOISE & VIBRATION CONTRA





TABLE OF CONTENTS

T.A.	1. INTRODUCTION	0
N	2. NOISE ASSESSMENT TERMINOLOGY	4
ça	3. SUBJECT SITE AND SURROUNDS	4
4 0	4. AMBIENT BACKGROUND NOISE LEVELS IN THE VICINITY OF RESIDENTIAL LOCATIONS POTENTIALLY AFFECTED BY NOISE EMISSION FROM THE SUBJECT SITE	RESIDENTIAL LOCATIONS
Ċ	5. CONSIDERATION OF NOISE LEVEL OBJECTIVES AT RESIDENTIAL RECEPTORS	TIAL RECEPTORS5
Ö	6. SITE NOISE MEASUREMENTS	8
o.	6.1 Greyhound Racing	8
0	6.2 Harness Racing	6
7	7. PREDICTED NOISE LEVELS DUE TO NOISE EMISSION FROM THE SUBJECT SITE	THE SUBJECT SITE9
~1	7.1 Noise Prediction Methodology	9
~1	7.2 Noise Prediction Results	9
Ċ	8. NOISE CONTROL MEASURES	17
9	9. OVERVIEW	17
9 A	APPENDIX ONE: SITE LAYOUT PLAN SHOWING GOULBURN VALLEY HARNESS AND GREYHOUND RACING PRECINCT AND INVESTIGATION AREA	EY HARNESS AND
Ą	APPENDIX TWO: AERIAL PHOTO ILLUSTRATING AMBIENT NOISE MONITORING LOCATIONS	MONITORING LOCATIONS
ğ	ADDRESS TERRITOR TO A MOTOR TO STROKE OF THE STROKE ASSA OF THE STROKE ASSA	n 1054 October 2008 30



CONSULTANTS: ACCUSTICS, NOSSE & VIBRATION CONTROL

INTRODUCTION

-

Goulburn Valley Highway, River Road, Archer Road and Mitchell Road. Greyhound Racing Precinct and investigation Area in Kialia, south of Shepparton, bounded by the Greater Shepparton City Council is preparing a Master Plan for the Goulburn Valley Harness and

the noise emission investigation is to ensure that adverse noise impacts on areas developed for residents of the investigation area. Greyhound Racing Precinct is not threatened by complaints regarding noise emission from future residential purposes do not occur, and in turn to ensure that the viability of the Harness and Harness and Greyhound Racing Precinct to the remainder of the investigation area. The purpose of WMG Accustics Pty Ltd has been requested to conduct an assessment of noise emission from the

noise emission beyond the boundaries of the racing precinct. The greyhound racing public address The only other noise sources that are clearly audible off-site are two generator sets, but noise system is lower powered, producing sufficient level to be audible at the The public address system at the harness racing facility is responsible for the highest level of audible track, but not to generate

consistently audible enough to require specific consideration ambulance) and the greyhound lure are occasionally audible off-site at some locations, but not Other sources such as vehicles driving around the tracks (tractors and trucks preparing the track emission from these is only audible in a relatively localised area north of the area between the two

This report covers the following aspects

- residential development in the investigation area Consideration of appropriate noise level objectives for residential and equine related
- greyhound racing events held at the precinct and amblent background levels in the An overview of the findings of site investigations into noise emission from harness and
- three dimensional noise modelling software package, for the PA system as it presently exists racing but less off-site noise emission and for a modified system providing sufficient audio Prediction of resultant Public Address system noise levels in the investigation area using a for the effective conduct
- Recommendations to maximise the extent of residential development in the investigation area without resulting in adverse noise impacts on future residents or future constraints on the



Page

MEMBER FIRM OF THE ASSOCIATION OF AUSTRALIAN ACOUSTICAL CONSULTANCE



CONSULTANTS: ACQUISTICS, NOSE & VIBRATION CONTROL

NOISE ASSESSMENT TERMINOLOGY

'n

The following terms are used in this report:

- dB(A) õ Decibels recorded on a sound level meter, which has had its frequency response modified electronically to an international standard, to quantify the average human loudness response sounds of different character.
- 8 measure of the background noise level to use in determining recommended maximum noise lower levels in a varying noise environment. It is the noise measure defined by the EPA as the the level exceeded for 90% of the measurement period, which is representative of the typical
- the equivalent continuous level that would have the same total acoustic energy over the compliance with recommended maximum noise levels measure defined by the EPA as the measure of noise emission to use in assessing measurement period as the actual varying noise level under consideration. It is the noise

measure of noise emission used in assessing compliance with recommended maximum noise levels other intrusive noises) used in determining recommended maximum noise levels, and Leq is the short, L₉₀ is the measure of background noise (in the absence of the noise under investigation or

SUBJECT SITE AND SURROUNDS

ω

the Plan attached at Appendix One The Goulburn Valley Harness and Greyhound Racing Precinct and Investigation Area is illustrated

5

AMBIENT BACKGROUND NOISE LEVELS IN THE VICINITY OF RESIDENTIAL LOCATIONS POTENTIALLY AFFECTED BY NOISE EMISSION FROM THE SUBJECT SITE

4

ambient background level to assist in placing noise emission from the racing facilities in context. These locations are indicated on the aerial photo in Appendix Two. Noise monitoring occurred from 9 Unattended noise loggers were installed at two locations within the precinct area to monitor the 14 November 2015 at both locations

õ

the focus of attention in this study. Given that racing events occur during the day, evening and night periods on different occasions evening/night period that has the greatest potential to impact on future residents so this has been

Evening/night events typically run from approximately 6.30pm to approximately 11.00pm

lowest average result during the monitoring period being 43dB(A) L₉₀ at logger location 1 and 40dB(A) Ambient background levels were averaged over the period 6.30-11.00 pm at both locations, with the L₉₀ at logger location 2.

MEMBER FIRM OF THE ASSOCIATION OF AUSTRALIAN ACOUSTICAL CONSULTANTS



CONSULTANTS: ACQUISTICS, NOSE & VIBRATION CONTROL

CONSIDERATION OF NOISE LEVEL OBJECTIVES AT RESIDENTIAL RECEPTORS

Ġ

decisions regarding the spread of noise around the precinct within the investigation area in relation to of sources of guidance in developing a framework for noise emission and resultant levels at different planning for residential development in the area. Therefore, consideration has been given to a number There is no clear-cut State Policy limit for Public Address (PA) system noise on which to base

the race call and another announcement after the race confirming results. minutes before the race with another announcement giving final odds about 2 minutes before the race It was observed that for each harness race there were typically pre-race announcements about 5

totals 80-90 minutes of announcements over an event duration of approximately 5 hours races occurring approximately every 30 minutes and an event comprising typically 10 races The total duration of announcements was typically found to be in the range 8-9 minutes per race, with

approximately 20-25 night/twillight harness events at the venue per year. Therefore the noise emission is far from continuous and the resultant off-site level is dependent on the weather conditions prevailing The non-continuous nature of the noise emission is relevant, as is the fact that there are only an event, which will vary. These factors mitigate against the impact of noise emission

announcements are spoken words, which would be more noticeable and potentially annoying than a constant unidentifiable noise of the same overall level factor that would contribute to the potential for annoyance on the other hand, is the fact that the PA

includes the following in relation to use of the land: The harness and greynound racing precinct occupies land zoned SUZ4. The definition of SUZ4

Amenity of the neighbourhood

use must not detrimentally affect the amenity of the neighbourhood, including through the

- Noise emission levels must not exceed the following levels
- Public Address Systems 55dB(A) Lac
- Music or Concerts 65dB(A) Log measured outside any residential property

as it only applies at noise sensitive premises, that is, residential dwellings, of which there are few in the investigation area. Indications are that the facility complies with this requirement for the Public Address system at present

noise limit for outdoor venues under SEPP N-2, applicable to music, is 65dB(A) Leq as identified in the The Planning Permit for the use includes a Condition that refers to compliance with SEPP N-2, and the



year in order to avoid attracting complaints from people expecting normal residential night harness rading, would need to be at lower levels than concerts occurring only up to 6 times per Events typically happening twice a month, which appears to be the typical frequency of occurrence of 65dB(A) Leq is a relatively high noise level, a reflection of the fact that the outdoor venue noise under SEPP N-2 relates to an outdoor venue having no more than 6 'concerts' or events per year. imit

residential premises in the vicinity of the facility, but this could change in future with residential allowed by the Permit at residential premises has not been an issue as there are relatively few The fact that the way the Permit is worded and interpreted means that relatively high noise levels are

consistent with the 55dB(A) referred to in the definition of SUZ for PA system noise level exceeds 55dB(A) Leq outdoors at a measurement point in a noise sensitive area. This level is An event at an outdoor venue is only counted as a 'concert' under SEPP N-2 if the effective noise

the expectations of those residents evening, however, this is still a prominent level and the acceptability of it to residents would depend 55dB(A) as a reasonable target for events occurring approximately 20-25 times per year during the 9

evening on approximately 20-25 evenings per year acceptable venue may well find up to 55dB(A) Lee occurring for a cumulative total of up to an hour and a half per Residents in the vicinity of a racing venue who have an expectation of some noise impacts from that However, residents with a more purely 'residential amenity' expectation may not be satisfied by such

general commercial, industrial and trade noise NOISE FROM INDUSTRY IN REGIONAL levels. Therefore further consideration has been given to lower levels based on the EPA approach to Commerce, Industry and Trade Premises in Regional Victoria (NIRV) is the assessment framework for VICTORIA Recommended Maximum Noise Levels from

general noise emission to residential premises in regional Victoria

defining the extent of future residential development with an objective of avoiding adverse noise Voices and noise from sporting events are not assessed by the NIRV guidelines, but it is considered at least look at what the NIRV Recommended Maximum Noise Leveis (RMNLs) would be in

outcomes and land use conflict evening period is 45dB(A). scheme zonings, with secondary consideration given to background levels in some circumstances. For Recommended Maximum Noise Levels are determined under NIRV principally based on planning noise source in a Special Use Zone and a receptor in a Residential Zone, the zone RMNL for the

level of 40dB(A) L_{to} during the evening period is consistent with the 45dB(A) Recommended NIRV includes some other subtleties in the derivation of RMNLs, but the lowest measured background Noise Level without pursuing other factors





CONSULTANTS: ACQUISTICS, NOSE & VIBRATION CONTROL

does not continue into the night beyond 11pm and only occurs a small number of times per month considering the evening period NIRV RMNL is appropriate to the 'evening' nature of the event as it The EPA-defined 'evening' period ends at 10pm and the last race is typically at more like 11pm, but

Rural Living, where a level of up to 55dB(A) is considered to be reasonable. of amenity, as distinct from residents who have chosen to occupy land with a zoning of Equine Related It is considered that 45dB(A) would represent a level consistent with a purely 'residential' expectation

Therefore, the following is proposed as a reasonable framework for considering the development of

- residential uses within the investigation area: <45dB(A) Leq during use of Public Address system: Rural Living or Low Density Residential
- 45dB(A) to 55dB(A) Leq during use of Public Address: Equine Related Rural Living; and
- >55dB(A) Leq during use of Public Address: Non-Sensitive land uses.

of EPA Publication 1254 is attached at Appendix Three regarding noise due to PA systems in Section 13 PUBLIC ADDRESS SYSTEMS'. The full PA section The EPA NOISE CONTROL GUIDELINES (Publication 1254, October 2008) also contain guidance

objective of 45 dB(A) L_{eq} with a measured background level during the operational period of 40 dB(A) background at any affected residences or other noise-sensitive locations. This is consistent with an The Guidelines have as an objective PA system noise intrusion of not more than 5 dB(A) above

The Guidelines suggest that corrections for tonal or impulsive noise usually are not necessary, and

information to audience or participants is adequate. The Guidelines note that restrictions on the times of use of public address systems should be considered, and noise from PA systems must not be Rural Living' in the context of the racing precinct, compared with Rural Living further tolerance of up to 5 dB(A) may be allowed for unique or very infrequent activities with According to the Guidelines, amplifier level sattings must be minimised whilst ensuring conveyance of recognised social ment. This is consistent with allowing an additional 5 dB(A) for 'Equine Related or Low Density



MEMBER FIRM OF THE ASSOCIATION OF AUSTRALIAN ACOUSTICAL CONSULTANTS



CONSULTANTS: ACOUSTICS, NORSE & VIBRATION CONTROL

SITE NOISE MEASUREMENTS

Ģ

GREYHOUND RACING

6.1

calm, suitable for outdoor noise measurements noise levels during a greyhound racing event. Weather conditions on the night of the visit were dry and A visit was made to the site and surrounds on the night of Monday 9 November 2015 to measure

measurable outside the racing precinct. A brief measurement during a lull in highway noise was possible just outside the southern boundary of the precinct due south of the track, where the PA Noise associated with the event was found to be localised and neither consistently audible nor noise level was 51-52dB(A) Leq

loudspeakers At the track, PA system noise levels were found to be up to 69dB(A) Leq at a distance 20m from the

precinct boundary. The generator set noise level was found to be 62dB(A) at 20m, but this reduced to 50dB(A) at the

future development being considered within the investigation area Overall, noise emission from greyhound racing was found to not present any constraints regarding the

6.2 HARNESS RACING

noise levels during a harness racing event A visit was made to the site and surrounds on the night of Monday 14 November 2015 to measure

loudspeakers were generating significantly higher levels than the greyhound track loudspeakers impossible to reliably measure off-site noise levels despite it being apparent that the PA system Actual weather conditions during the evening proved to be significantly windier than forecast, making it

considered to represent a doubling of perceived loudness higher than the greyhound track loudspeakers. To put this in context, a difference of $10 \mathrm{dB}(A)$ is usually distance of 60m from the loudspeaker. This is equivalent to 82dB(A) Lag at a distance of 20m, 13dB(A) The larger loudspeakers at the harness racing track were generating levels of 72-73dB(A) $_{
m Leq}$ at a

levels close to the speakers to allow off-site noise levels to be calculated using noise modelling software, the results of which are the subject of the following section the weather conditions, the focus for the evening became measuring loudspeaker source noise



age



ULTANTS: ACQUISTICS, NOSE & VIBRATION CONTROL

PREDICTED NOISE LEVELS DUE TO NOISE EMISSION FROM THE SUBJECT SITE

7.

Noise Prediction Methodology

7.1

Modeling of operational noise emissions has been conducted using the Australian developed from sites at numerous locations within Victoria which runs in a 3 dimensional environment, has been successfully used to model noise emissions computer software package known as the Environmental Noise Model (ENM). The ENM package

would be lower than predicted on this basis investigation area enhancing sound propagation. Under other conditions, the resultant noise levels The noise modelling has allowed for the effects of light breezes from the noise sources to the

from acoustic shielding. The model included solid fences and buildings within the Apart from the reduction of sound due to distance and atmospheric effects, sound attenuation results precinct

based on the noise measurements conducted during the site visit The model used as input the sound power level for 19 loudspeakers at the harness racing facility,

Noise Prediction Results

7.2

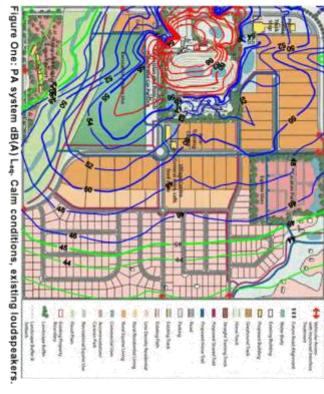
Modelling was initially conducted using the range of breeze conditions with the potential to enhance sound propagation towards the investigation output of the loudspeakers as they presently exist for a

The outputs of noise contour modelling for calm conditions and range of breeze conditions from significantly, reducing audibility of the sound in question Stronger winds also enhance sound propagation, but they increase Critical wind conditions for sound propagation are a light breeze only, up to approximately 10kph the ambient background level

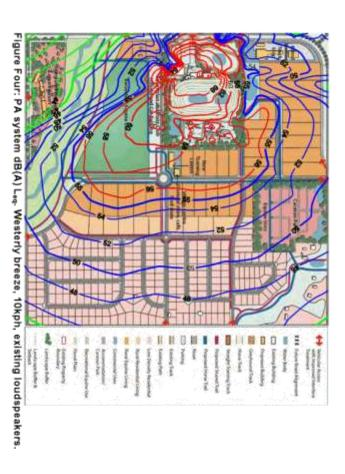
being considered for the investigation area southerly through westerly to northerly appear below superimposed over a plan of the development

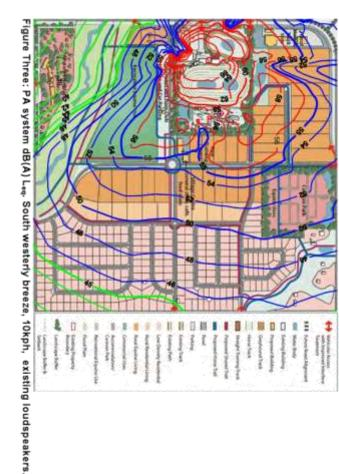
000

Page



WatsonMossGrowcott





ULTANTS: ACCIUSTICS, NIOSE & VIBRATION CONTR A.C.N. 005 446 5

WatsonMossGrowcott

WatsonMossGrowcott





CONSULTANTS: ACQUISTICS, NOISE & VIBRATION CONTROL

The noise modelling results therefore show

- currently being considered for Rural Living or Low Density Residential use; and resultant noise levels exceeding 45dB(A) Leq during use of Public Address system in areas
- being considered for Equine Related Rural Living use resultant noise levels exceeding 55dB(A) Leq during use of Public Address in areas currently

substantially limit the extent of residential development currently being considered in the investigation If accepted, the extent of the PA noise levels higher than the adopted framework levels would

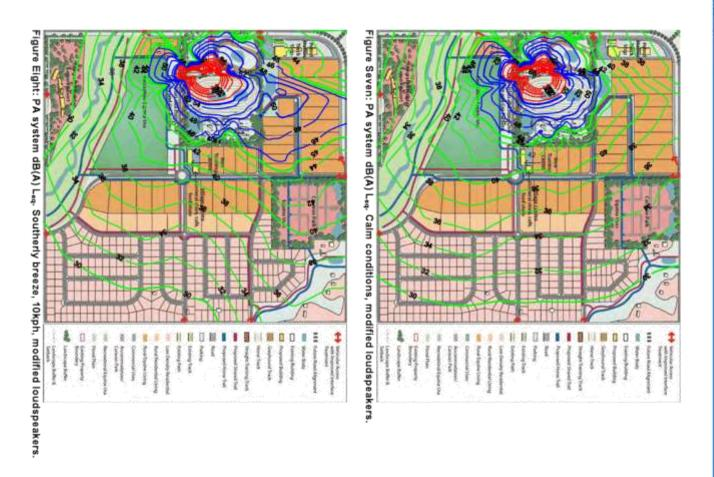
Contact has been made with the company responsible for the PA system at the racing precinct and the harness track and immediate vicinity. emission beyond the racing precinct boundaries, while maintaining effective communication locally at effective communication, this provides scope to reduce the output of loudspeakers to reduce noise Given that PA levels within the harness racing facility were observed to be higher than required

modifications to the PA system developed, which will reduce off-site noise emission, maintain adequate communication at the facility and reduce power consumption

The PA system modifications proposed, which have been accepted by the racing club, are:

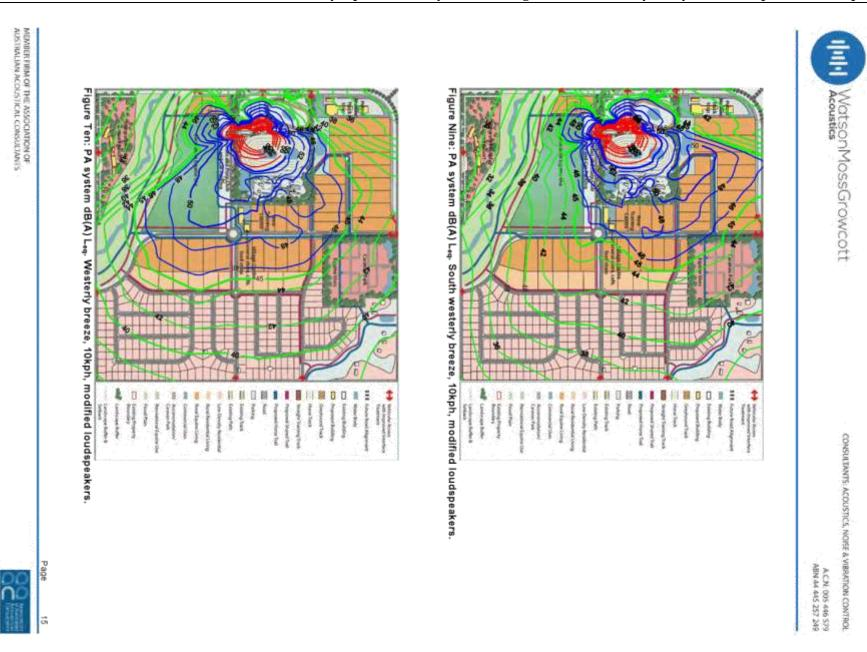
- to emit such a high level and are on a separate circuit to the rest of the speakers. Turned the two long throw speakers that point west down by about 15dB as they did not need
- probably angled down a bit more. Replace the three long throw speakers facing east and south east with short throw speakers expected to reduce sound power output by
- do not operate for all except one event per year, which is the only time they are required Add a switch so that the 6 loudspeakers in the north-south grandstand along the finish straight

The source files in the noise model were modified to reflect these changes and the model re-run, with



ONSULTANTS: ACCUSTICS, NOSSE & VIBRATION CONTROL
A.C.M. 905-446-579

VatsonMossGrowcott





MEMBER FIRM OF THE ASSOCIATION OF AUSTRALIAN ACOUSTICAL CONSULTANTS



emission under all conditions with the exception of: The noise contour plots indicate achievement of the suggested framework for PA system noise

- transitory nature of the occupation of a caravan park breeze conditions. This is considered to be of negligible significance, particularly in view of the Predicted noise levels up to 46dB(A) Leq at the proposed caravan park under south westerly
- Predicted noise levels up to 46dB(A) Lea at the proposed 'Rural Residential Living' under and north westerly breezes the resultant levels would be lower criterion. It is a framework to provide guidance, and under all conditions other than westerly significance, as the framework that has been developed is not a 'black and white' pass/fail westerly and north westerly breeze conditions. This is also considered to be of negligible

NOISE CONTROL MEASURES

æ

precinct imply that the proposed modifications to the PA system at the harness racing facility are the only noise control measures required in order for the residential development under consideration for The noise modelling results together with overall consideration of noise emission from the racing investigation area to proceed without adverse noise impacts at the future residential premises

effect that Rurai Equine Living land will be subject to audible noise emission from the racing precinct align expectations with reality, there would be benefit in including a notice on titles to the

OVERVIEW

ë

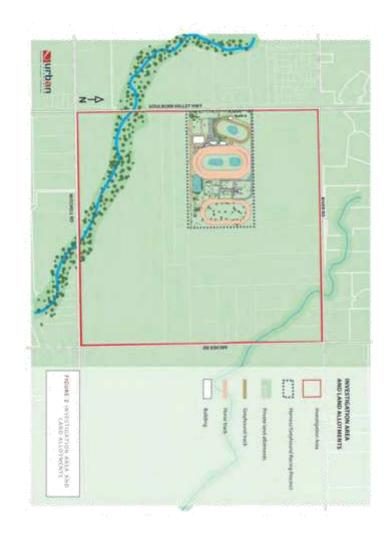
residential development associated with the racing precinct on areas within the investigation area being considered for A noise assessment has been conducted in order to investigate potential adverse noise impacts

residential development under some weather conditions is potential for adverse noise impacts at locations within the investigation area being considered for it has been concluded that, with the existing Public Address system at the harness racing facility, there

while maintaining effective communication at the harness racing track and immediate vicinity Modifications to the harness racing facility Public Address system have been identified, which would reduce noise emission beyond the racing precinct to a level consistent with residential occupation

WATSON MOSS GRO acoustics pty itd GROWCOTT





APPENDIX ONE: SITE LAYOUT PLAN SHOWING GOULBURN VALLEY HARNESS AND GREYHOUND RACING PRECINCT AND INVESTIGATION AREA

ASSULTANTS: ACCOUSTICS, NOISE & VIBRATION CONTROL

A.C.N. 005 446 579







DARSULTANTS: ACDUSTICS, NOISE & VIBRATION CONTROL

Agenda - Ordinary Council Meeting – 16 August 2016



CONSULTANTS, ACQUISTICS, NOISE & VIBRATION CONTROL

APPENDIX THREE: EPA NOISE CONTROL GUIDELINES PUBLICATION 1254 OCTOBER 2008

PUBLIC ADDRESS SYSTEMS

13

Public address systems are commonly used in conjunction with outdoo activities and can cause annoyance if used inappropriately. For the pu address systems may be divided into two categories: low-power units engaged in the activities or events; and high-power units used for mak with outdoor entertainment and sporting For the purpose of this guideline public sower units needed for control of persons

In all cases, the environmental objective should be noise intrusion of not more than 5 dB(A) above background at any affected residences or other noise-sensitive locations. Corrections for tonal or impulsive noise usually are not necessary, and further tolerance of up to 5 dB(A) may be allowed for Restrictions on the times unique or very infrequent activities with recognised social merit. Amplifier level settings must be minimised whilst ensuring conveyance of information to audience or participants is adequate. of public address systems should be considered. Noise from PA

Low-power systems for event control

These are usually small systems such as are used for controlling competitors in events like BMX bike races and go-kart races. Where such systems may cause noise annoyance, the following criteria should

- advertising or playing music. The public address system must only be used to control the event, not for giving commentaries
- and operated by an amplifier of no more than 30 watts. Speakers may only be installed in the essential control areas, such as marshalling sites. Speakers should be small, low-power horn units no more than 20 cm across the horn opening
- speaker is held firmly and cannot be rotated direction and Hom units are to incline downwards at an angle of approximately 45°, be mounted on poles approximately three metres tall, in Ė point in the appropriate such a way that the
- A sound level limiting circuit should be incorporated in the amplifier to control the signal amplitude to a fixed level, regardless of the loudness of the operator's voice.
- Once the control knobs have been set to the correct positions, they should be removed and the potentiometer spindles covered with a fixed metal channel attached to the front panel of the
- front panel of the amplifier, as the case may The spare microphone inputs should be covered with metal plates securely fitted to the rear or be.

High-power systems for commentaries and announcements

These are usually much larger systems used, for example, to give a running commentary during sporting event or race meeting, to keep spectators entertained or for carnival-type advertising.

- Most of the criteria for lower power systems are applicable
- and inward towards the ground where the Rather than use high-powered speakers placed in a few locations, it low-powered speakers to cover the entire perimeter of the grounds, or event is taking place. pointing downward

Consideration should be given to substitution of sound systems by visual displays such

PA systems used for paging staff and patrons in business and replaced where they adversely affect residences. In business, electronic scoreboards and video screens for large operations

ticket numbers may be presented on digital display

catering operations may also



URBAN ENTERPRISE URBAN PLANNING LAND ECONOMICS TOURISM PLANNING INDUSTRYSOFTWARE
389 ST GEORGES RD NORTH RIZROY 3866 (V.C.) PH. (0.5) B462 3888 (WWW.URBANEWSERPRISE.COM.AU

